Preliminary Environmental Site Assessment (PESA)

Hamilton Road Extension McClean County, Illinois

IDOT Section No. 16-00360-00-PV

Prepared for: City of Bloomington

&

Illinois Department of Transportation

Prepared by: Hanson Professional Services Inc. 1525 South 6th Street Springfield, Illinois 62703

March 2019





Table of Contents

Glossary of Acronyms	
Executive Summary	
1. Introduction	
2. Project Description and Setting	7
2.1 Geology	7
2.2 Natural Features and Hazards	7
3. Site Review	7
3.1 Project Sites	8
3.2 Adjoining Sites	12
3.3 Orphan Sites	12
4. Conclusions	12
5. Endorsements	13
6. Address Listings	
7. Information Sources	14
Tables	
Table 1 – Recognized Environmental Condition Sites	3
Table 2 – De minimis Condition Sites	
Table 3 – Non Recognized Environmental Condition or De minimis Sites	
Table 4 – Adioining Sites	6

Appendices

Appendix A – Site Figures

Appendix B – EDR Report

Appendix C – Historical Topographic Map Report, Sanborn Map Report, USDA NRCS Soil Report

Appendix D – Site Photographs

Copyright © 2019 by Hanson Professional Services Inc. All rights reserved. This document is intended solely for the use of the individual or the entity to which it is addressed. The information contained in this document shall not be duplicated, stored electronically, or distributed, in whole or in part, without the express written permission of Hanson Professional Services Inc., 1525 S. Sixth Street, Springfield, IL 62703-2886 (217)788-2450, www.hanson-inc.com. Unauthorized reproduction or transmission of any part of this document is a violation of federal law.



Glossary of Acronyms

ACM Asbestos-Containing Material

AIRS Air Inventory Listing

ASTM American Society for Testing and Materials

BOL Bureau of Land

CESQG Conditionally Exempt Small Quantity Generator ECHO Enforcement & Compliance History Information

EDR Environmental Data Resources, Inc.

ESA Environmental Site Assessment

Hist Auto Database of past and current auto related businesses

FEMA Federal Emergency Management Agency

FINDS Facility Index System/Facility Registry System

FIRM Flood Insurance Rate Map

IDOT Illinois Department of Transportation

ISGS Illinois State Geological Survey

NRCS Natural Resources Conservation Service

NSRR Norfolk Southern Railroad
PADS PCB Activity Database

PCB Polychlorinated Biphenyl

PESA Preliminary Environmental Site Assessment
RCRA Resource Conservation and Recovery Act

REC Recognized Environmental Condition

SQG Small Quantity Generator
TIER 2 Chemical Listing Inventory
UIC Underground Injection Wells

USDA United States Department of Agriculture

UST Underground Storage Tank



Executive Summary

Hanson Professional Services Inc. (Hanson) has performed a Preliminary Environmental Site Assessment (PESA) on behalf of the City of Bloomington and the Illinois Department of Transportation (IDOT) for the proposed Hamilton Road extension project limits located in Bloomington, McLean County, Illinois. The proposed project involves construction of new roadway and reconstruction of existing roadway, signal, curb, gutter, and sidewalk improvements.

The project limits are generally located between Bunn Street and Morrissey Drive along existing and proposed areas of Hamilton Road and Rhodes Lane. The project also involves smaller portions of Bunn Street, Commerce Parkway and an area that crosses the Norfolk Southern Railroad (NSRR) railroad track. The general purpose of extending Hamilton Road is to provide a continuous east-west arterial roadway on the south side of Bloomington. The project covers upgrades to existing roadways and the addition of new roadways. Figures showing the project location are included in Appendix A.

The following sites were identified within environmental databases for the Hamilton Road extension project limits. The tables below list identified sites along the project limits for which recognized environmental conditions (RECs) were identified (Table 1); sites along the project for which only de minimis conditions were identified (Table 2); sites along the project for which no RECs or de minimis conditions were identified (Table 3); and sites adjoining but not on the project that were identified in environmental databases (Table 4).

Table 1- REC Sites

The following sites were determined to contain RECs

Property Address or Location	Site #	Recognized Environmental Condition (RECs)	Regulatory Database	Land Use
512 Hamilton Road	3	potential release of contaminants based on current and past land uses	PADS, TIER 2, BOL, FINDS	Industrial/Commercial
unknown – area north of Hamilton Road and west of railroad track	5	potential release of contaminants based on current and past land uses	None	Industrial/Commercial
1627 Commerce Parkway	8	potential release of contaminants based on current and past land uses	EDR Hist Auto	Commercial



Table 2 - De minimis Condition Sites

The following sites were determined to contain de minimis conditions

Property Address or Location	Site #	De minimis Condition	Regulatory Database	Land Use
adjoins portions of Hamilton Road and Bunn Street (various addresses)	1	Potential ACM and lead paint	None	Residential/Commercial/ Undeveloped
adjoins portions of Hamilton Road and Bunn Street (various addresses)	2	Potential ACM and lead paint	None	Residential/Undeveloped
adjoins portions of Hamilton Road and Rhodes Road (various addresses)	4	Potential ACM and lead paint	None	Residential/Undeveloped
NSRR Railroad	6	Railroad property	None	Railroad/Undeveloped
Commerce Parkway and Hamilton Road intersection (various addresses)	7	Potential ACM and lead paint	None	Commercial
1708 – 1722 Hamilton Road	9	Potential ACM and lead paint, database listings (no documented releases)	RCRA- CESQG, FINDS, ECHO, TIER 2, BOL	Commercial
1707 – 1721 Hamilton Road	10	Potential ACM and lead paint, database listings (no documented releases)	BOL, TIER 2	Commercial



1-				
adjoins portions of Hamilton Road and Bunn Street (various addresses)	11	Potential ACM and lead paint, database listings (no documented releases)	FINDS, ECHO, AIR, BOL, RCRA- CESQG, RCRA- SQG, TIER 2	Commercial/Undeveloped
1602 Rhodes Lane and surrounding undeveloped properties	12	Potential ACM and lead paint	None	Residential/Undeveloped
1827 -1872 Hamilton Road and 1807 Morrissey Drive	13	Potential ACM and lead paint	None	Commercial

Table 3 - Non REC or De minimis Sites

The following sites along the project were determined not to contain RECs or de minimis conditions

Property Address	Site #	Regulatory Database	Land Use
NA	NA	NA	NA



Table 4 - Adjoining Sites

The following sites, adjoining the project corridor, were identified on environmental databases

Property Address	Site #	Regulatory Database	Land Use
1808 Morrissey Drive	А	FINDS, ECHO, AIRS, UST, BOL, TIER 2	Commercial
1815 Morrissey Drive	В	FINDS, UIC	Commercial

1. Introduction

This report presents the findings of a PESA conducted for the Hamilton Road extension project limits located in Bloomington, McClean County, Illinois. The PESA was conducted for the City of Bloomington and IDOT to identify RECs in connection with the subject property. The proposed project involves construction of new roadway and reconstruction of existing roadway, signal, curb, gutter, and sidewalk improvements.

A REC is the presence or likely presence of any hazardous substances or petroleum products in, on, or at a property: (1) due to release to the environment; (2) under conditions indicative of a release to the environment; or (3) under conditions that pose a material threat of a future release to the environment. De minimis conditions are not recognized environmental conditions. A de minimis condition is a condition that does not present a threat to human health or the environment and that generally would not be subject of an enforcement action if brought to the attention of appropriate governmental agencies.

The PESA findings are stated in accordance with the IDOT Bureau of Local Roads and Streets Manual, Section 20-12, Special Waste Procedures, July 2013.

In conducting this PESA, Hanson obtained reasonably ascertainable information from commercial and publicly-available sources. Information obtained from environmental and historical records is assumed to be accurate and complete unless otherwise noted.

Data on conditions at the listed sites may vary, depending upon when and where obtained, resulting in possible uncertainty with respect to the interpretation of actual conditions at the sites. Hanson can offer no assurances and assumes no responsibility for site conditions or activities that were outside the scope of the PESA. This report discusses and summarizes RECs in connection with the subject property based on a review of reasonably ascertainable information and site observations made during the performance of this PESA. No limitations were encountered that affected the identification of RECs in connection with the subject property.



No PESA can wholly eliminate uncertainty regarding the potential for RECs in connection with a property. A PESA is intended to reduce, but not eliminate, uncertainty regarding the potential for RECs in connection with a property.

The information contained in this report is confidential in nature. This report is exclusively for the use and benefit of the City of Bloomington and IDOT.

2. Project Description and Setting

The project limits are generally located between Bunn Street and Morrissey Drive along existing and proposed areas of Hamilton Road and Rhodes Lane. The construction of new roadway connecting separate sections of Hamilton Road along with improvements to existing roadway components will be completed. Roadway upgrades will also be completed on portions of Bunn Street, Rhodes Lane, and Commerce Parkway. A NSRR railroad track intersects and adjoins portions of the project limits. The project limits are located in Section 15, Township 23 North, Range 2 East of the Third Principal Meridian in McLean County, Illinois. A topographic map showing the site location and aerial photographs identifying project limits and discussed sites are included in Appendix A.

The project limits are approximately two miles in length. Residential, undeveloped and commercial properties adjoin the project limits. The general vicinity surrounding the project limits is primarily developed residential and commercial properties along with some scattered undeveloped areas. The topography of the subject property and vicinity is generally flat.

Hanson performed a site reconnaissance of the subject property on February 2, 2019. The purpose of the site reconnaissance was to identify land use characteristics and to make a visual determination regarding potential RECs that may be associated with the project limits. The project limits and adjoining properties were observed by walking and driving. Snow cover limited site observations and is considered a limiting factor to the site visit. Photographs taken during the site reconnaissance are included in Appendix D.

2.1 Geology

The United States Department of Agriculture (USDA) Natural Resources Conservation Service (NRCS) Web Soil Survey 2.0 depicts the site soils on most of the project area as Ipava silt loam, Sable silty clay loam and Catlin silt loams. The USDA NRCS Web Soil Survey report is included in Appendix C.

2.2 Natural Features and Hazards

According to the National Wetlands Inventory maps, a small area of wetlands are located near the center of the project limits. No other wetlands were identified within the project limits. The project limits occur on two Federal Emergency Management Agency (FEMA) Flood Insurance Rate Maps (FIRM), Map Numbers 17113C0503E (July 16, 2008) and 17113C0504E (July 16, 2008). The entire project limits are located in an area of minimal flood hazard (Zone X).

No observed or known natural hazards such as karst features, landslide-prone areas, or areas of high seismic risk were identified for this project.



3. Site Review

The Hamilton Road extension project limits are located in Bloomington, McClean County, Illinois. The project limits are comprised of existing roadways, developed residential and commercial properties and some undeveloped land. Figures showing the project limits are included in Appendix A.

Environmental Data Resources, Inc. (EDR) was contacted in June 2018 to obtain information on regulated sites on and within the vicinity of the subject property. The EDR Radius Map Report with GeoCheck®, referred to herein as the "EDR Report," reports publicly-available information on sites listed in certain regulatory databases and located within search distances recommended by ASTM Practice E 1527-13. The EDR Report, including radius maps that illustrate the approximate locations of the reported sites relative to the boundaries of the subject property, is included in Appendix B. The EDR Report describes the databases checked and provides the name, address and other pertinent information for each site identified within the search distances.

Historical topographic maps were also reviewed to determine past uses of properties located on or near the project limits. EDR conducted a search but Sanborn maps were unavailable for the project limits. A copy of the EDR Historical Topographic Map report and EDR Sanborn Map reports are included in Appendix C.

3.1 Project Sites

Project sites include all sites that are located within the project limits and for which RECs or de minimis conditions have been identified. Sites considered RECs are discussed in more detail than de minimis sites or sites not considered either a REC or de minimis because their potential to have impacted the project limits is greater. Table 1 lists sites along the project limits for which RECs were identified; Table 2 lists sites along the project limits for which only de minimis conditions were identified; and Table 3 lists sites along the project limits that were determined not to contain RECs or de minimis conditions. Three RECS were identified for this PESA. Each project site is identified on Figure 3 (A and B) included in Appendix A.

In any building located along the project corridor, asbestos-containing materials (ACM) may be present. ACM is therefore a de minimis condition for all sites along the project corridor that contain a building according to the Illinois State Geological Survey (ISGS) *Manual for Conducting Preliminary Environmental Site Assessments for Illinois Department of Transportation Infrastructure Projects (2012)*. Lead paint is also considered a de minimis condition for all commercial buildings and residences constructed before 1978.

<u>Site #1 – Project area adjoining portions of Hamilton Road and Bunn Street (various addresses),</u> Bloomington – residential, undeveloped and commercial properties (de minimis condition)

Residential properties make up the majority of Site #1. The residences adjoin both Hamilton Road and Bunn Street and are located on Avenue G and 13th Street. There is an undeveloped lot located near the southwest corner of the intersection of Hamilton Road and Bunn Street. A couple of commercial style buildings also adjoins Bunn Street southwest of its intersection with Hamilton Road. No listings from this



area of residential, commercial and undeveloped properties were listed in environmental databases and the site reconnaissance did not indicate any RECs.

The following de minimis conditions were identified at this site: potential ACM and lead paint.

<u>Site #2 – Project area adjoining portions of Hamilton Road and Bunn Street (various addresses),</u> Bloomington, residential and undeveloped properties (de minimis condition)

One residential property is located near the northeast corner of the intersection of Hamilton Road and Bunn Street. Undeveloped properties make up the remainder of Site #2. No listings from the Site #2 area were listed in environmental databases and the site reconnaissance did not indicate any RECs.

The following de minimis conditions were identified at this site: potential ACM and lead paint.

Site #3 – 512 Hamilton Road, Bloomington, industrial/commercial property (REC)

Alter Metal Recycling, 512 Hamilton Road, is listed in the FINDS, BOL, TIER 2 and PADS databases. The Tier 2 inventory lists the site as a generator of batteries (wet, filled with acid). The PADS database list the site as a generator with EPA ID ILW00018704. The FINDS and BOL databases only indicate the property was listed in another database. Based on the past and current industrial/commercial uses on this property, the potential release of contaminants from this property onto the subject property is considered a REC.

Site #4 – Project area adjoining portions of Hamilton Road and Rhodes Lane (various addresses), Bloomington – undeveloped and residential properties (de minimis condition)

Residential properties are located south of Hamilton Road and Rhodes Lane within Site #4. The northern half of Site #4 is comprised of undeveloped property. No listings from this area of residential and undeveloped properties were listed in environmental databases and the site reconnaissance did not indicate any RECs.

The following de minimis conditions were identified at this site: potential ACM and lead paint in residences.

<u>Site #5 – Project area north of Hamilton Road and west of railroad track, Bloomington - industrial and undeveloped property (REC)</u>

An excavation company currently utilizes the majority of Site #5. This general area was also investigated in a March 1993 Phase I ESA completed by Lewis, Yockey & Brown, Inc. for the Hamilton Road project. The 1993 Phase I ESA identified this site as an area known for automobile storage and salvage. Large piles of treated railroad ties were also located on the edge of Site #5 just west of the railroad tracks. No listings from this area of commercial and undeveloped property were listed in environmental databases. Based on the past and current industrial/commercial uses on this property, the potential release of contaminants from this property onto the subject property is considered a REC.



Site #6 – Undeveloped and railroad property (no address), Bloomington - (De minimis condition)

Undeveloped and NSRR property is located in the project area listed as Site #6. The NSRR tracks run north/south through this section of the project limits just west of the intersection of Commerce Parkway and Hamilton Road. No listings from this project site were listed in environmental databases and the site reconnaissance did not indicate any RECs.

The following de minimis conditions were identified at this site: railroad property.

<u>Site #7 – Commerce Parkway and Hamilton Road intersection area (various addresses), Bloomington –commercial properties (de minimis condition)</u>

Commercial businesses are located on the properties identified as Site #7. No listings from this area of developed commercial properties were listed in environmental databases and the site reconnaissance did not indicate any RECs.

The following de minimis conditions were identified at this site: potential ACM and lead paint.

Site #8 – 1627 Commerce Parkway, Bloomington - commercial property (REC)

Precision Transmission Inc. and Bussy's Automotive were both listed under the EDR Hist Auto database for the 1627 Commerce Parkway property listed as Site #8. Bussy's Automotive is currently operating on the 1627 Commerce Parkway site. The EDR report lists general transmission and automotive repairs as the type of businesses operated on the property. Precision Transmission Inc. was also listed in the RCRA-SQG, BOL, FINDS and ECHO databases. The RCRA-SQG listing notes ignitable waste and benzene were generated at the facility and no violations were reported. The FINDS, ECHO and BOL databases only indicate the property was listed in another database. Based on the past and current uses on this property, the potential release of contaminants from this property onto the subject property is considered a REC.

Site #9 – 1708 – 1722 Hamilton Road, Bloomington –commercial properties (de minimis condition)

Commercial businesses are located on the properties identified as Site #9. Three properties within Site #9 were listed in the following environmental databases:

1712 Hamilton Road - RCRA-CESQG, FINDS and ECHO databases

1714 Hamilton Road - TIER 2, RCRA-CESQG, FINDS and EHCO databases

1716 Hamilton Road - BOL database.

The listed databases do not indicate documented releases that may have impacted the subject property. No other properties from this area were listed in environmental databases and the site reconnaissance did not indicate any RECs.

The following de minimis conditions were identified at this site: potential ACM and lead paint, database listings.



<u>Site #10 – 1707 – 1721 Hamilton Road, Bloomington –commercial properties (de minimis condition)</u>

Commercial businesses are located on the properties identified as Site #10. One property within Site #10 was listed in the following environmental databases:

1719 Hamilton Road – BOL and TIER 2 databases

The listed databases do not indicate documented releases that may have impacted the subject property and the site is not considered a REC. No other properties from this area were listed in environmental databases and the site reconnaissance did not indicate any RECs.

The following de minimis conditions were identified at this site: potential ACM and lead paint, database listings.

<u>Site #11 - Project area adjoining portions of Hamilton Road, Rhodes Lane and Jeremiah Lane (various addresses), Bloomington – undeveloped and commercial properties (de minimis condition)</u>

Undeveloped and commercial properties are located on the area identified as Site #11. Three addresses within Site #11 were listed in the following environmental databases:

1501 Rhodes Lane – FINDS, ECHO, AIR, BOL and RCRA-CESQG databases 1507 Rhodes Lane – FINDS, TIER 2 and BOL databases 1509 Rhodes Lane – FINDS, RCRA-SQG and ECHO databases

The listed databases do not indicate documented releases that may have impacted the subject property and the sites are not considered RECs. No other properties from this area were listed in environmental databases and the site reconnaissance did not indicate any RECs.

The following de minimis conditions were identified at this site: potential ACM and lead paint, database listings.

<u>Site # 12– 1602 Rhodes Lane and surrounding undeveloped property, Bloomington – residential and undeveloped property (de minimis condition)</u>

A residential property is located at 1602 Rhodes Lane. Undeveloped property makes up the remainder of Site #12. NSRR property adjoins the northern half of Site #12. No listings from this area of residential and undeveloped property were listed in environmental databases and the site reconnaissance did not indicate any RECs.

The following de minimis conditions were identified at this site: potential ACM and lead paint.



<u>Site #13 – 1827 - 1872 Hamilton Road and 1807 Morrissey Drive, Bloomington –commercial and undeveloped properties (de minimis condition)</u>

Greenhouse structures and undeveloped property are located on the area identified as Site #13. No listings from this area of developed and undeveloped properties were listed in environmental databases and the site reconnaissance did not indicate any RECs.

The following de minimis conditions were identified at this site: potential ACM and lead paint.

3.2 Adjoining Sites

A search of federal, state and other environmental databases for reported environmental concerns was also performed for adjoining sites. The following adjoining sites were also viewed during the site reconnaissance.

- Site A 1808 Morrissey Drive FINDS, ECHO, AIRS, UST, BOL, TIER 2
- Site B 1815 Morrissey Drive FINDS, UIC

3.3 Orphan Sites

The records review report listed the following sites that could not be accurately mapped.

- Unknown, 100 block of East Hamilton, CDL
- McClean County LDFL Inc., West Oakland Ave RR3, SEMS-ARCHIVE

4. Conclusions

RECs were identified at the following site along the project corridor.

Site #3 – 512 Hamilton Road, Bloomington – potential release of contaminants

Site #5 – area north of Hamilton Road and west of railroad track, Bloomington – potential release of contaminants

Site #8 – 1627 Commerce Parkway, Bloomington – potential release of contaminants

De minimis conditions were identified at the following sites along the project corridor.

Site #1 – residential, commercial and undeveloped properties, Bloomington – potential ACM and lead paint

Site #2 – residential and undeveloped properties, Bloomington – potential ACM and lead paint

Site #4 - residential and undeveloped properties, Bloomington - potential ACM and lead paint

Site #6 – railroad and undeveloped property, Bloomington – potential ACM and lead paint

Site #7 – commercial properties, Bloomington – potential ACM and lead paint

Site #9 – commercial properties, Bloomington – nearby database listings

Site #10 – commercial properties, Bloomington – potential ACM and lead paint

Site #11 – commercial and undeveloped properties, Bloomington – potential ACM and lead paint

Site #12 – residential and undeveloped properties, Bloomington – potential ACM and lead paint



Site #13 – commercial and undeveloped properties, Bloomington – potential ACM and lead paint

5. Endorsements

Environmental Scientist: Rya Chawless Date: March 4, 2019

6. Address Listings

The following addresses along the project were evaluated for this project. Addresses of sites, if any, adjoining but not along the project are not listed here; see text for discussion of these sites.

Property Address	City	Site #
1348 13 th Street	Bloomington	1
1353 13 th Street	Bloomington	1
1358 13 th Street	Bloomington	1
1373 13 th Street	Bloomington	1
1385 13 th Street	Bloomington	1
1399 13 th Street	Bloomington	1
497 Avenue G	Bloomington	1
490 Avenue G	Bloomington	1
484 Avenue G	Bloomington	1
481 Avenue G	Bloomington	1
474 Avenue G	Bloomington	1
215 Hamilton Road	Bloomington	1
2305 Bunn Street	Bloomington	1
2307 Bunn Street	Bloomington	1
502 Hamilton Road	Bloomington	1,2
512 Hamilton Road	Bloomington	3
511 Hamilton Road	Bloomington	4
517 Hamilton Road	Bloomington	4
521 Rhodes Lane	Bloomington	4
1409 Rhodes Lane	Bloomington	4
1506 Rhodes Lane	Bloomington	4
202 Hamilton Road	Bloomington	7
1624 Commerce Parkway	Bloomington	7
1628 Commerce Parkway	Bloomington	7
1627 Commerce Parkway	Bloomington	8
1708 Hamilton Road	Bloomington	9
1712 Hamilton Road	Bloomington	9



1714 Hamilton Road	Bloomington	9
1716 Hamilton Road	Bloomington	9
1722 Hamilton Road	Bloomington	9
1707 Hamilton Road	Bloomington	10
1701 Hamilton Road	Bloomington	10
1719 Hamilton Road	Bloomington	10
1800 Hamilton Road	Bloomington	10
1721 Hamilton Road	Bloomington	10
1 Jeremiah Lane	Bloomington	11
1102 Hamilton Road	Bloomington	11
2 Jeremiah Lane	Bloomington	11
1102 Hamilton Road	Bloomington	11
1508 Rhodes Lane	Bloomington	11
1501 Rhodes Lane	Bloomington	12
1807 Morrissey Drive	Bloomington	13
1721 Hamilton Road	Bloomington	13
1706 Morrissey Drive	Bloomington	13
1868 Hamilton Road	Bloomington	13
1863 Hamilton Road	Bloomington	13
· · · · · · · · · · · · · · · · · · ·	•	

7. Information Sources

ASTM International (ASTM) E 1527-13, Standard Practice for Environmental Site Assessments: Phase I Environmental Site Assessment Process.

Environmental Data Resources, Inc. (EDR). EDR Records Review Report (June 5, 2018)

Illinois Department of Transportation, Bureau of Design and Environment Manual, Section 27-3, Special Waste Procedures, October 2015.

Illinois Department of Transportation, Bureau of Local Roads and Streets Manual, Section 20-12, Special Waste Procedures, July 2013.

Illinois State Geological Survey, A Manual for Conducting Preliminary Environmental Site Assessments for Illinois Department of Transportation Infrastructure Projects. Second Edition. 2012.

Lewis, Yockey & Brown Inc., Report of Environmental Site Assessment – Proposed Hamilton Road, Bloomington, Illinois, March 12, 1993.

McLean County GIS Aerial, (Aerial photograph used to create Figures 2 & 3).



Appendix A Figures



Figure 1 USGS Topographic Map

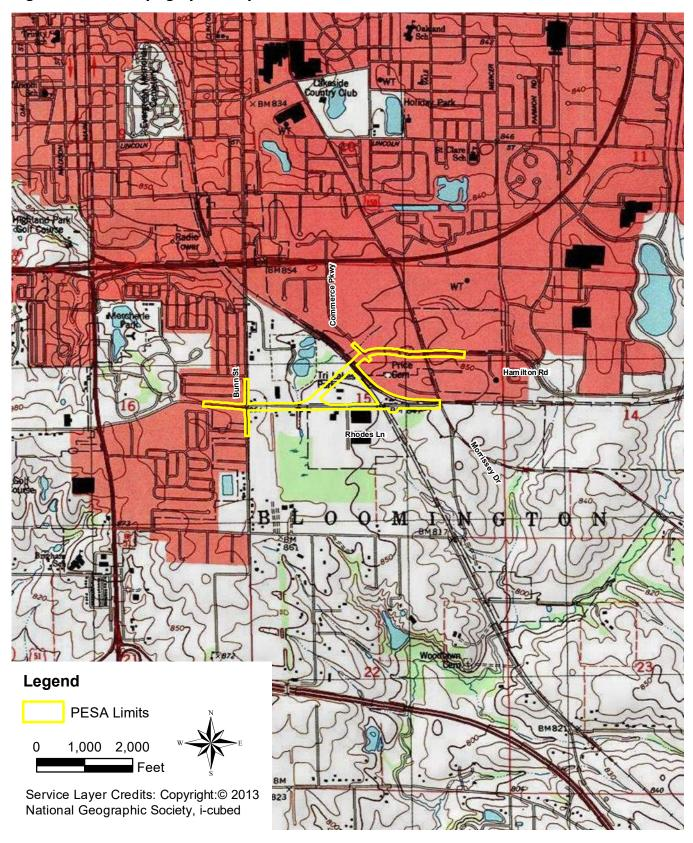
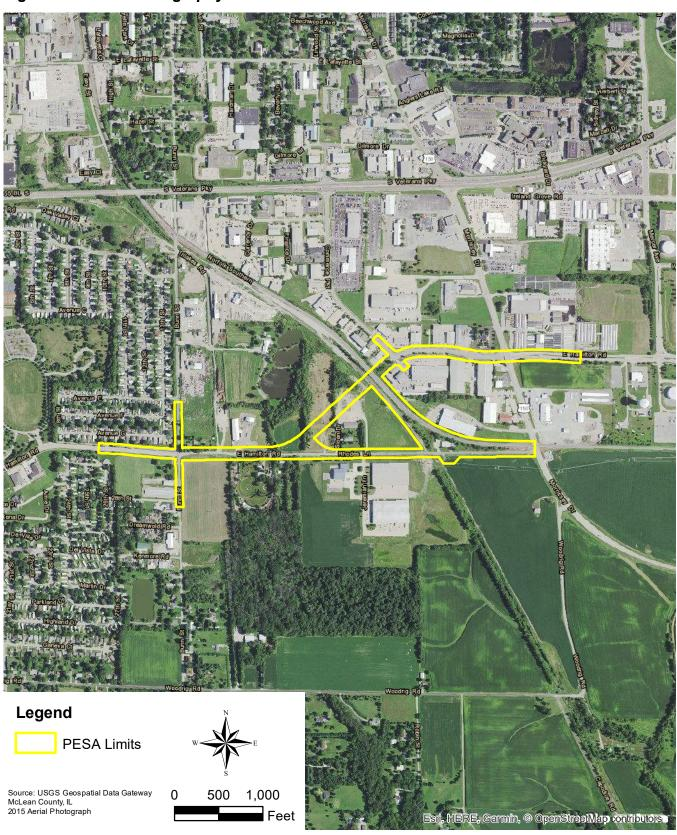
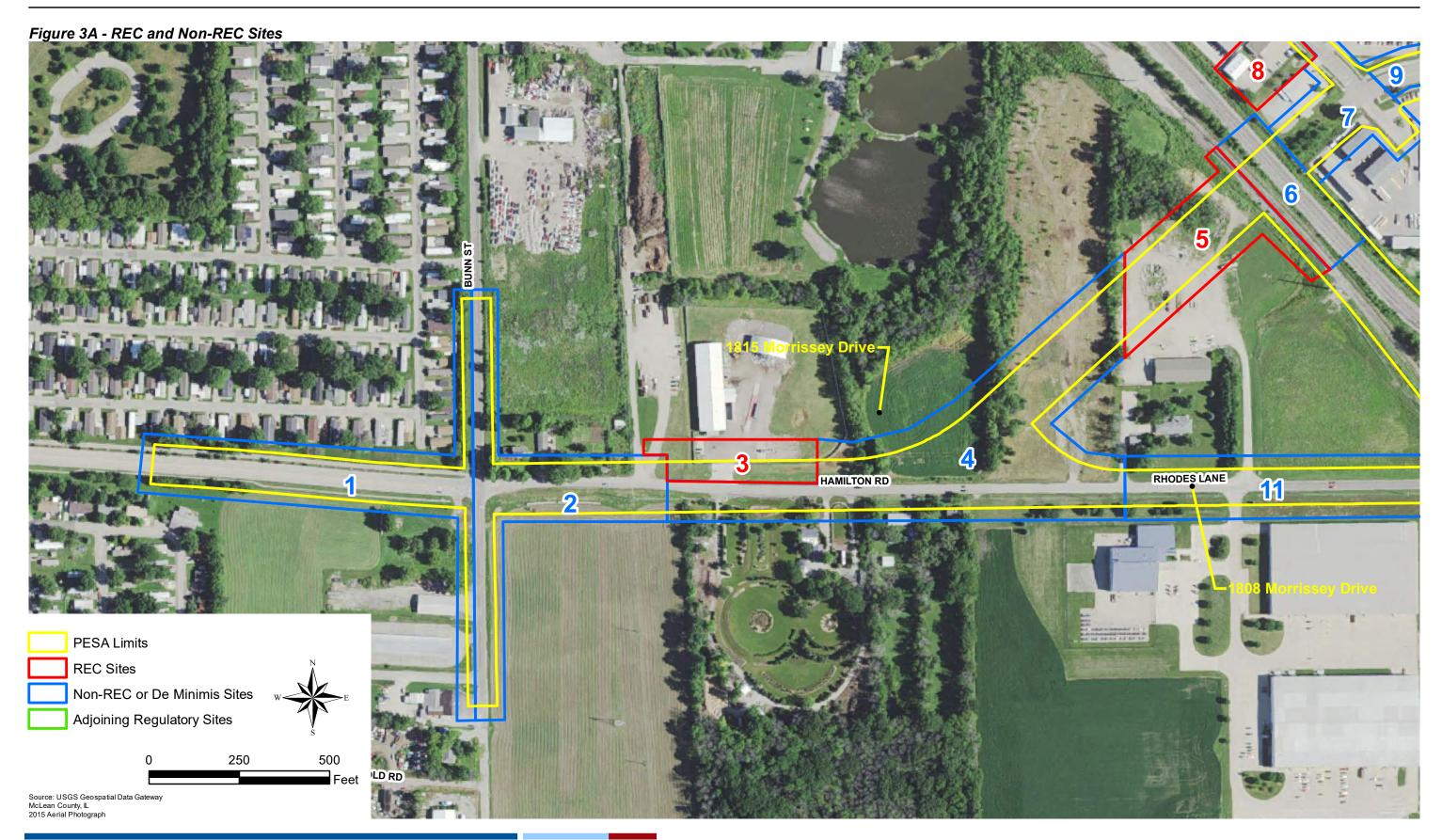




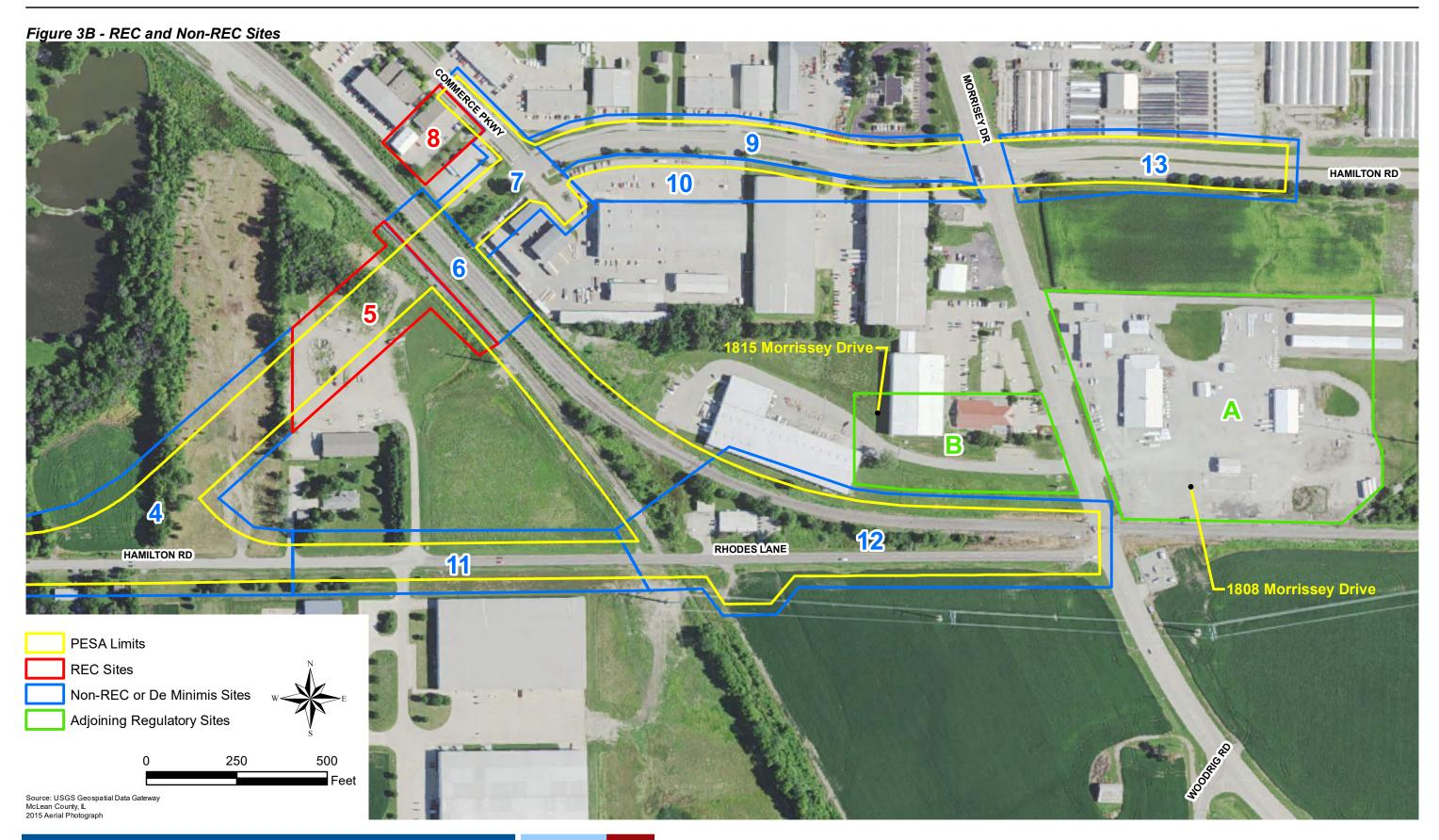
Figure 2 - Aerial Photography













Appendix B EDR Report

Hamilton Road Ext.- ESR Addendum Area

Hamilton Road Bloomington, IL 61704

Inquiry Number: 5321841.2s

June 05, 2018

The EDR Radius Map™ Report with GeoCheck®



6 Armstrong Road, 4th floor Shelton, CT 06484 Toll Free: 800.352.0050 www.edrnet.com

TABLE OF CONTENTS

SECTION	PAGE
Executive Summary	ES1
Overview Map.	2
Detail Map.	3
Map Findings Summary	 4
Map Findings.	
Orphan Summary.	224
Government Records Searched/Data Currency Tracking	GR-1
GEOCHECK ADDENDUM	
Physical Setting Source Addendum	A-1
Physical Setting Source Summary	A-2
Physical Setting SSURGO Soil Map.	A-5
Physical Setting Source Map.	A-16
Physical Setting Source Map Findings	A-18
Physical Setting Source Records Searched	PSGR-1

Thank you for your business.Please contact EDR at 1-800-352-0050 with any questions or comments.

Disclaimer - Copyright and Trademark Notice

This Report contains certain information obtained from a variety of public and other sources reasonably available to Environmental Data Resources, Inc. It cannot be concluded from this Report that coverage information for the target and surrounding properties does not exist from other sources. NO WARRANTY EXPRESSED OR IMPLIED, IS MADE WHATSOEVER IN CONNECTION WITH THIS REPORT. ENVIRONMENTAL DATA RESOURCES, INC. SPECIFICALLY DISCLAIMS THE MAKING OF ANY SUCH WARRANTIES, INCLUDING WITHOUT LIMITATION, MERCHANTABILITY OR FITNESS FOR A PARTICULAR USE OR PURPOSE. ALL RISK IS ASSUMED BY THE USER. IN NO EVENT SHALL ENVIRONMENTAL DATA RESOURCES, INC. BE LIABLE TO ANYONE, WHETHER ARISING OUT OF ERRORS OR OMISSIONS, NEGLIGENCE, ACCIDENT OR ANY OTHER CAUSE, FOR ANY LOSS OF DAMAGE, INCLUDING, WITHOUT LIMITATION, SPECIAL, INCIDENTAL, CONSEQUENTIAL, OR EXEMPLARY DAMAGES. ANY LIABILITY ON THE PART OF ENVIRONMENTAL DATA RESOURCES, INC. IS STRICTLY LIMITED TO A REFUND OF THE AMOUNT PAID FOR THIS REPORT. Purchaser accepts this Report "AS IS". Any analyses, estimates, ratings, environmental risk levels or risk codes provided in this Report are provided for illustrative purposes only, and are not intended to provide, nor should they be interpreted as providing any facts regarding, or prediction or forecast of, any environmental risk for any property. Only a Phase I Environmental Site Assessment performed by an environmental professional can provide information regarding the environmental risk for any property. Additionally, the information provided in this Report is not to be construed as legal advice.

Copyright 2018 by Environmental Data Resources, Inc. All rights reserved. Reproduction in any media or format, in whole or in part, of any report or map of Environmental Data Resources, Inc., or its affiliates, is prohibited without prior written permission.

EDR and its logos (including Sanborn and Sanborn Map) are trademarks of Environmental Data Resources, Inc. or its affiliates. All other trademarks used herein are the property of their respective owners.

A search of available environmental records was conducted by Environmental Data Resources, Inc (EDR). The report was designed to assist parties seeking to meet the search requirements of EPA's Standards and Practices for All Appropriate Inquiries (40 CFR Part 312), the ASTM Standard Practice for Environmental Site Assessments (E 1527-13), the ASTM Standard Practice for Environmental Site Assessments for Forestland or Rural Property (E 2247-16), the ASTM Standard Practice for Limited Environmental Due Diligence: Transaction Screen Process (E 1528-14) or custom requirements developed for the evaluation of environmental risk associated with a parcel of real estate.

TARGET PROPERTY INFORMATION

ADDRESS

HAMILTON ROAD BLOOMINGTON, IL 61704

COORDINATES

Latitude (North): 40.4513460 - 40° 27' 4.84" Longitude (West): 88.9811760 - 88° 58' 52.23"

Universal Tranverse Mercator: Zone 16 UTM X (Meters): 331996.3 UTM Y (Meters): 4479528.0

Elevation: 862 ft. above sea level

USGS TOPOGRAPHIC MAP ASSOCIATED WITH TARGET PROPERTY

Target Property Map: 5681388 BLOOMINGTON EAST, IL

Version Date: 2012

West Map: 5675862 BLOOMINGTON WEST, IL

Version Date: 2012

AERIAL PHOTOGRAPHY IN THIS REPORT

Portions of Photo from: 20150731 Source: USDA

MAPPED SITES SUMMARY

Target Property Address: HAMILTON ROAD BLOOMINGTON, IL 61704

Click on Map ID to see full detail.

MAP ID	SITE NAME	ADDRESS	DATABASE ACRONYMS	RELATIVE ELEVATION	DIST (ft. & mi.) DIRECTION
1	FLEXITECH INC	1719 E HAMILTON RD	BOL, TIER 2	Lower	1 ft.
A2	EVERGREEN FS INC	1808 MORRISSEY	AIRS	Lower	1 ft.
B3	ALTER METAL RECYCLIN	512 E HAMILTON	FINDS	Lower	1 ft.
C4	STATE FARM INSURANCE	1715 EAST HAMILTON R	TIER 2	Lower	1 ft.
A5	EVERGREEN FS INC	1808 MORRISSEY	US AIRS	Lower	1 ft.
A6	F S FARMTOWN	1808 MORRISSEY	UST	Lower	1 ft.
7	STONE CONTAINER CORP	U S HWY 150 S	FINDS, ECHO	Lower	1 ft.
A8	EVERGREEN FS, INC	1808 MORRISSEY DRIVE	AIRS, BOL, TIER 2	Lower	1 ft.
A9	FS CUSTOM TURF	1808 MORRISSEY DRIVE	FINDS, ECHO	Lower	1 ft.
D10	PRECISION TRANSMISSI	1627 COMMERCE PKY	EDR Hist Auto	Lower	1 ft.
D11	PRECISION TRANSMISSI	1627 COMMERCE PKWY	RCRA-SQG, FINDS, ECHO	Lower	1 ft.
E12	HEARTLAND PRINTING	1712 HAMILTON RD STE	BOL	Lower	1 ft.
D13	PRECISION TRANSMISSI	1627 COMMERCE PKWY	BOL	Lower	1 ft.
B14	TRUGREEN CHEMLAWN	1630 COMMERCE PKWY	BOL	Lower	1 ft.
C15	TWIN CITY POWER EQ I	1716 HAMILTON RD	FINDS	Lower	1 ft.
B16	ALTER METAL RECYCLIN	512 E HAMILTON RD	BOL, TIER 2	Lower	1 ft.
B17	TRUGREEN CHEMLAWN	1630 COMMERCE PKWY	FINDS	Lower	1 ft.
C18	TWIN CITY POWER EQ I	1716 HAMILTON RD	BOL	Lower	1 ft.
F19	WEAVER'S RENT-ALL	1815 MORRISSEY DRIVE	UIC	Lower	1 ft.
20	WITTENBERG WOODS/PRA	UNKNOWN	FINDS	Higher	1 ft.
G21	STATE FARM INSURANCE	1507 RHODES LANE	BOL, TIER 2	Lower	1 ft.
H22	BUILDING TECH RESEAR	1501 RHODES LANE	FINDS, ECHO	Lower	1 ft.
H23	STATE FARM INS	1501 RHODES LN	RCRA-CESQG	Lower	1 ft.
H24	STATE FARM INSURANCE	1501 RHODES LN	AIRS, BOL	Lower	1 ft.
H25	ALTER METAL RECYCLIN	512 E HAMILTON RD	PADS	Lower	1 ft.
26	WEAVERS RENT ALL	1815 S MORRISEY	FINDS	Lower	1 ft.
F27	ROCKTENN CP LLC	1815 MORRISSEY DR	FINDS	Lower	1 ft.
G28	STATE FARM MUTUAL AU	1507 RHODES LN	FINDS	Lower	1 ft.
C29	CROWN LIFT TRUCKS	1714 HAMILTON AVE	BOL, TIER 2	Lower	4, 0.001,
C30	CROWN LIFT TRUCKS- B	1714 E. HAMILTON ROA	TIER 2	Lower	4, 0.001,
C31	CROWN LIFT TRUCKS	1714 HAMILTON AVE	FINDS, ECHO	Lower	4, 0.001,
C32	CROWN LIFT TRUCKS	1714 E HAMILTON RD	RCRA-CESQG	Lower	4, 0.001,
E33	STARNET	1712 HAMILTON DR STE	RCRA-CESQG, FINDS, ECHO	Lower	80, 0.015, ENE
l34	CENTURY CHERVROLET N	1602 S MORRISSEY DR	UST	Lower	409, 0.077, ENE
135	CENTURY BODY SHOP	1602 S MORRISSEY	RCRA-SQG, FINDS, ECHO	Lower	409, 0.077, ENE
l36	CENTURY CHEVY BODY S	1602 S MORRISEY	RCRA-CESQG, FINDS, ECHO	Lower	409, 0.077, ENE
J37	BRANDT TRUCK LINE IN	1619 S MORRISSEY	RCRA-CESQG, FINDS, ECHO	Lower	491, 0.093, NE
J38	HALE COSMECEUTICALS	1619 MORRISSEY DRIVE	LUST, UST	Lower	491, 0.093, NE
K39	STATE FARM PARK	202 E HAMILTON	UST	Higher	520, 0.098, West

MAPPED SITES SUMMARY

Target Property Address: HAMILTON ROAD BLOOMINGTON, IL 61704

Click on Map ID to see full detail.

MAP ID	SITE NAME	ADDRESS	DATABASE ACRONYMS	RELATIVE ELEVATION	DIST (ft. & mi.) DIRECTION
K40	STATE FARM	202 E HAMILTON RD	RCRA-SQG	Higher	520, 0.098, West
K41	STATE FARM INSURANCE	202 EAST HAMILTON	LUST	Higher	520, 0.098, West
42	STATE FARM MUTUAL AU	1509 RHODES LANE	RCRA-SQG, FINDS, ECHO	Lower	527, 0.100, ESE
43	SAM LEMAN AUTOBODY	1705 MORRISSEY DR	RCRA-SQG	Lower	604, 0.114, ENE
44	AT&T AMERICAN TOWER,	1907 EAST HAMILTON R	AST	Lower	718, 0.136, East
L45	SIRON AUTO	2415 BUNN ST	RCRA-SQG	Higher	764, 0.145, South
L46	SIRON AUTO	2415 BUNN ST	RCRA-SQG, FINDS, ECHO	Higher	764, 0.145, South
47	SAM LEMAN INC	1602 COMMERCE PKWY	RCRA-SQG, FINDS, ECHO	Lower	782, 0.148, NE
48	PARKWAY HYUNDAI	1608 S MORRISSEY DR	RCRA-SQG, FINDS, ECHO	Lower	1086, 0.206, ENE
49	BRANDTVILLE SERVICE,	U.S. 150 & VETERANS	LUST	Lower	1091, 0.207, NE
M50	J M H TRUCKING INC	RR 2 BOX 298A	RCRA NonGen / NLR	Lower	1118, 0.212, East
51	NAPA AUTO PARTS	8 CURRENCY DR	RCRA-CESQG	Lower	1167, 0.221, NNE
M52	STATE FARM MUTUAL AU	2001 E HAMILTON RD	RCRA-SQG	Lower	1281, 0.243, East
53	CHUCK'S HARLEY DAVID	2027 IRELAND GROVE R	LUST	Lower	1442, 0.273, ENE
N54	BRANDT TRUCK LINE	U.S. 150 & VETERANS	LUST	Lower	1445, 0.274, NE
N55	CENTURY CHEVY	150 & VETERANS PKWY.	LUST	Lower	1635, 0.310, NE
O56	MODINE MFG CO	2047 IRELAND GROVE R	SEMS-ARCHIVE, RCRA NonGen / NLR, FINDS, ECHO	Lower	1680, 0.318, ENE
57	BARKER MOTOR CO.	2030 IRELAND GROVE R	LUST	Lower	1814, 0.344, ENE
58	MCLEAN COUNTY SERVIC	RT. 150 SOUTH	LUST	Lower	1888, 0.358, NE
O59	ENTERPRISE RENT-A-CA	1206 SOUTH VETERANS	ENG CONTROLS, INST CONTROL, SRP	Lower	1904, 0.361, ENE
O 60	WILDER SUBDIVISION 2	IRELAND GROVE ROAD &	SRP	Lower	1937, 0.367, ENE
61	FISCA OIL CO.	2007 SOUTH MAIN	LUST	Lower	2215, 0.420, WNW
P62	CORN BELT ENERGY COR	1502 MORRISSEY	LUST, BOL	Lower	2325, 0.440, NE
63	L. MARIE BISHOP ESTA	2405 SOUTH MAIN STRE	SRP	Higher	2420, 0.458, WSW
64	QUALITY OIL	2613 VETERANS PKWY.	LUST	Lower	2506, 0.475, NE
P65	HICKSATOMIC STATIONS	1412 MORRISSEY DR	LUST, BOL	Lower	2530, 0.479, NE
66	DAIRY MART CONVENIEN	1919 SOUTH MAIN ST.	LUST	Lower	2624, 0.497, WNW

TARGET PROPERTY SEARCH RESULTS

The target property was not listed in any of the databases searched by EDR.

DATABASES WITH NO MAPPED SITES

No mapped sites were found in EDR's search of available ("reasonably ascertainable ") government records either on the target property or within the search radius around the target property for the following databases:

STANDARD ENVIRONMENTAL RECORDS

Federal NPL site list			
NPL	National Priority List		
Proposed NPL	Proposed National Priority List Sites		
NPL LIENS	- Federal Superrund Liens		
Federal Delisted NPL site lis	st		
Delisted NPL	National Priority List Deletions		
Federal CERCLIS list			
	Federal Facility Site Information listing Superfund Enterprise Management System		
<u></u>	- Caponana - morphoo managomon Cyclom		
Federal RCRA CORRACTS	facilities list		
CORRACTS	Corrective Action Report		
Federal RCRA non-CORRA	CTS TSD facilities list		
RCRA-TSDF	RCRA - Treatment, Storage and Disposal		
Federal RCRA generators li	st		
RCRA-LQG.	RCRA - Large Quantity Generators		
Federal institutional control	ls / engineering controls registries		
	Land Use Control Information System		
	Engineering Controls Sites List Sites with Institutional Controls		
OO INOT OONTROL	- Oles with institutional Controls		
Federal ERNS list			
ERNS	Emergency Response Notification System		
State- and tribal - equivalen			
SSU	State Sites Unit Listing		

State and tribal landfill and/or solid waste disposal site lists
--

CCDD...... Clean Construction or Demolition Debris

SWF/LF..... Available Disposal for Solid Waste in Illinois - Solid Waste Landfills Subject to

State Surcharge

LF SPECIAL WASTE....... Special Waste Site List
IL NIPC........ Solid Waste Landfill Inventory

State and tribal leaking storage tank lists

INDIAN LUST Leaking Underground Storage Tanks on Indian Land LUST TRUST Underground Storage Tank Fund Payment Priority List

State and tribal registered storage tank lists

FEMA UST..... Underground Storage Tank Listing

INDIAN UST..... Underground Storage Tanks on Indian Land

State and tribal voluntary cleanup sites

INDIAN VCP..... Voluntary Cleanup Priority Listing

State and tribal Brownfields sites

BROWNFIELDS..... Municipal Brownfields Redevelopment Grant Program Project Descriptions

ADDITIONAL ENVIRONMENTAL RECORDS

Local Brownfield lists

US BROWNFIELDS..... A Listing of Brownfields Sites

Local Lists of Landfill / Solid Waste Disposal Sites

INDIAN ODI...... Report on the Status of Open Dumps on Indian Lands

ODI...... Open Dump Inventory

DEBRIS REGION 9..... Torres Martinez Reservation Illegal Dump Site Locations

IHS OPEN DUMPS..... Open Dumps on Indian Land

Local Lists of Hazardous waste / Contaminated Sites

US HIST CDL..... Delisted National Clandestine Laboratory Register

CDL..... Meth Drug Lab Site Listing

US CDL...... National Clandestine Laboratory Register

Local Land Records

LIENS 2..... CERCLA Lien Information

Records of Emergency Release Reports

HMIRS..... Hazardous Materials Information Reporting System

SPILLS..... State spills

SPILLS 90...... SPILLS 90 data from FirstSearch

Other Ascertainable Records

FUDS....... Formerly Used Defense Sites DOD...... Department of Defense Sites

SCRD DRYCLEANERS...... State Coalition for Remediation of Drycleaners Listing

US FIN ASSUR..... Financial Assurance Information

EPA WATCH LIST..... EPA WATCH LIST

2020 COR ACTION...... 2020 Corrective Action Program List

TSCA...... Toxic Substances Control Act

TRIS...... Toxic Chemical Release Inventory System

RAATS......RCRA Administrative Action Tracking System

PRP...... Potentially Responsible Parties

ICIS...... Integrated Compliance Information System

Act)/TSCA (Toxic Substances Control Act)

COAL ASH EPA..... Coal Combustion Residues Surface Impoundments List

PCB TRANSFORMER...... PCB Transformer Registration Database

RADINFO...... Radiation Information Database

HIST FTTS..... FIFRA/TSCA Tracking System Administrative Case Listing

DOT OPS...... Incident and Accident Data

CONSENT...... Superfund (CERCLA) Consent Decrees

INDIAN RESERV..... Indian Reservations

FUSRAP..... Formerly Utilized Sites Remedial Action Program

UMTRA...... Uranium Mill Tailings Sites
LEAD SMELTERS..... Lead Smelter Sites
US MINES..... Mines Master Index File
ABANDONED MINES..... Abandoned Mines

UXO...... Unexploded Ordnance Sites

DOCKET HWC..... Hazardous Waste Compliance Docket Listing

FUELS PROGRAM..... EPA Fuels Program Registered Listing CHICAGO ENV..... Environmental Records Dataset

COAL ASH...... Coal Ash Site Listing
DRYCLEANERS....... Illinois Licensed Drycleaners

Financial Assurance Information Listing

HWAR..... Hazard Waste Annual Report IMPDMENT.... Surface Impoundment Inventory NPDES..... A Listing of Active Permits

PIMW..... Potentially Infectious Medical Waste

EDR HIGH RISK HISTORICAL RECORDS

EDR Exclusive Records

EDR MGP..... EDR Proprietary Manufactured Gas Plants

EDR Hist Cleaner EDR Exclusive Historical Cleaners

EDR RECOVERED GOVERNMENT ARCHIVES

Exclusive Recovered Govt. Archives

SURROUNDING SITES: SEARCH RESULTS

Surrounding sites were identified in the following databases.

Elevations have been determined from the USGS Digital Elevation Model and should be evaluated on a relative (not an absolute) basis. Relative elevation information between sites of close proximity should be field verified. Sites with an elevation equal to or higher than the target property have been differentiated below from sites with an elevation lower than the target property.

Page numbers and map identification numbers refer to the EDR Radius Map report where detailed data on individual sites can be reviewed.

Sites listed in **bold italics** are in multiple databases.

Unmappable (orphan) sites are not considered in the foregoing analysis.

STANDARD ENVIRONMENTAL RECORDS

Federal CERCLIS NFRAP site list

SEMS-ARCHIVE: SEMS-ARCHIVE (Superfund Enterprise Management System Archive) tracks sites that have no further interest under the Federal Superfund Program based on available information. The list was formerly known as the CERCLIS-NFRAP, renamed to SEMS ARCHIVE by the EPA in 2015. EPA may perform a minimal level of assessment work at a site while it is archived if site conditions change and/or new information becomes available. Archived sites have been removed and archived from the inventory of SEMS sites. Archived status indicates that, to the best of EPA's knowledge, assessment at a site has been completed and that EPA has determined no further steps will be taken to list the site on the National Priorities List (NPL), unless information indicates this decision was not appropriate or other considerations require a recommendation for listing at a later time. The decision does not necessarily mean that there is no hazard associated with a given site; it only means that based upon available information, the location is not judged to be potential NPL site.

A review of the SEMS-ARCHIVE list, as provided by EDR, and dated 01/09/2018 has revealed that there is 1 SEMS-ARCHIVE site within approximately 0.5 miles of the target property.

Lower Elevation	Address	Direction / Distance	Map ID	Page
MODINE MFG CO	2047 IRELAND GROVE R	ENE 1/4 - 1/2 (0.318 mi.)	O56	212

Federal RCRA generators list

RCRA-SQG: RCRAInfo is EPA's comprehensive information system, providing access to data supporting the Resource Conservation and Recovery Act (RCRA) of 1976 and the Hazardous and Solid Waste Amendments (HSWA) of 1984. The database includes selective information on sites which generate, transport, store, treat and/or dispose of hazardous waste as defined by the Resource Conservation and Recovery Act (RCRA). Small quantity generators (SQGs) generate between 100 kg and 1,000 kg of hazardous waste per month.

A review of the RCRA-SQG list, as provided by EDR, and dated 12/11/2017 has revealed that there are 10 RCRA-SQG sites within approximately 0.25 miles of the target property.

Equal/Higher Elevation	Address	Direction / Distance	Map ID	Page
STATE FARM	202 E HAMILTON RD	W 0 - 1/8 (0.098 mi.)	K40	194

Equal/Higher Elevation	Address	Direction / Distance	Map ID	Page
SIRON AUTO	2415 BUNN ST	S 1/8 - 1/4 (0.145 mi.)	L45	199
SIRON AUTO	2415 BUNN ST	S 1/8 - 1/4 (0.145 mi.)	L46	200
Lower Elevation	Address	Direction / Distance	Map ID	Page
PRECISION TRANSMISSI	1627 COMMERCE PKWY	0 - 1/8 (0.000 mi.)	D11	154
CENTURY BODY SHOP	1602 S MORRISSEY	ENE 0 - 1/8 (0.077 mi.)	<i>1</i> 35	181
STATE FARM MUTUAL AU	1509 RHODES LANE	ESE 0 - 1/8 (0.100 mi.)	42	196
SAM LEMAN AUTOBODY	1705 MORRISSEY DR	ENE 0 - 1/8 (0.114 mi.)	43	198
SAM LEMAN INC	1602 COMMERCE PKWY	NE 1/8 - 1/4 (0.148 mi.)	47	202
PARKWAY HYUNDAI	1608 S MORRISSEY DR	ENE 1/8 - 1/4 (0.206 mi.)	48	204
STATE FARM MUTUAL AU	2001 E HAMILTON RD	E 1/8 - 1/4 (0.243 mi.)	M52	209

RCRA-CESQG: RCRAInfo is EPA's comprehensive information system, providing access to data supporting the Resource Conservation and Recovery Act (RCRA) of 1976 and the Hazardous and Solid Waste Amendments (HSWA) of 1984. The database includes selective information on sites which generate, transport, store, treat and/or dispose of hazardous waste as defined by the Resource Conservation and Recovery Act (RCRA). Conditionally exempt small quantity generators (CESQGs) generate less than 100 kg of hazardous waste, or less than 1 kg of acutely hazardous waste per month.

A review of the RCRA-CESQG list, as provided by EDR, and dated 12/11/2017 has revealed that there are 6 RCRA-CESQG sites within approximately 0.25 miles of the target property.

Lower Elevation	Address	Direction / Distance	Map ID	Page
STATE FARM INS	1501 RHODES LN	0 - 1/8 (0.000 mi.)	H23	162
CROWN LIFT TRUCKS	1714 E HAMILTON RD	0 - 1/8 (0.001 mi.)	C32	174
STARNET	1712 HAMILTON DR STE	ENE 0 - 1/8 (0.015 mi.)	E33	176
CENTURY CHEVY BODY S	1602 S MORRISEY	ENE 0 - 1/8 (0.077 mi.)	<i>1</i> 36	183
BRANDT TRUCK LINE IN	1619 S MORRISSEY	NE 0 - 1/8 (0.093 mi.)	J37	187
NAPA AUTO PARTS	8 CURRENCY DR	NNE 1/8 - 1/4 (0.221 mi.)	51	207

State and tribal leaking storage tank lists

LUST: The Leaking Underground Storage Tank Incident Reports contain an inventory of reported leaking underground storage tank incidents. The data come from the Illinois Environmental Protection Agency's LUST Incident Report.

A review of the LUST list, as provided by EDR, and dated 04/23/2018 has revealed that there are 13 LUST sites within approximately 0.5 miles of the target property.

Equal/Higher Elevation	Address	Direction / Distance	Map ID	Page
STATE FARM INSURANCE NFA/NFR Letter: 1995-06-07 Incident Num: 942812 IL EPA Id: 1130205211	202 EAST HAMILTON	W 0 - 1/8 (0.098 mi.)	K41	196
Lower Elevation	Address	Direction / Distance	Map ID	Page
HALE COSMECEUTICALS	1619 MORRISSEY DRIVE	NE 0 - 1/8 (0.093 mi.)	J38	190

NFA/NFR Letter: 2002-05-22 NFA/NFR Letter: 1994-11-02 Incident Num: 961574 Incident Num: 992684 Incident Num: 930052 IL EPA Id: 1130205071				
BRANDTVILLE SERVICE, Incident Num: 961970 IL EPA Id: 1130205246	U.S. 150 & VETERANS	NE 1/8 - 1/4 (0.207 mi.)	49	206
CHUCK'S HARLEY DAVID NFA/NFR Letter: 2002-11-01 Incident Num: 920821 IL EPA Id: 1130205146	2027 IRELAND GROVE R	ENE 1/4 - 1/2 (0.273 mi.)	53	211
BRANDT TRUCK LINE NFA/NFR Letter: 1997-01-08 Incident Num: 902504 IL EPA Id: 1130205246	U.S. 150 & VETERANS	NE 1/4 - 1/2 (0.274 mi.)	N54	211
CENTURY CHEVY NFA/NFR Letter: 2009-05-04 Incident Num: 920377 IL EPA Id: 1130205049	150 & VETERANS PKWY.	NE 1/4 - 1/2 (0.310 mi.)	N55	212
BARKER MOTOR CO. NFA/NFR Letter: 1998-08-27 Incident Num: 903550 IL EPA Id: 1130200023	2030 IRELAND GROVE R	ENE 1/4 - 1/2 (0.344 mi.)	57	215
MCLEAN COUNTY SERVIC NFA/NFR Letter: 2014-05-09 Incident Num: 982996 IL EPA Id: 1130205153	RT. 150 SOUTH	NE 1/4 - 1/2 (0.358 mi.)	58	216
FISCA OIL CO. Incident Num: 891127 IL EPA Id: 1130200039	2007 SOUTH MAIN	WNW 1/4 - 1/2 (0.420 mi.)	61	219
CORN BELT ENERGY COR NFA/NFR Letter: 1999-08-23 Incident Num: 972034 IL EPA Id: 1130205024	1502 MORRISSEY	NE 1/4 - 1/2 (0.440 mi.)	P62	219
QUALITY OIL Incident Num: 20002233 Incident Num: 20120240 IL EPA Id: 1130205291	2613 VETERANS PKWY.	NE 1/4 - 1/2 (0.475 mi.)	64	221
HICKSATOMIC STATIONS NFA/NFR Letter: 2004-07-13 Incident Num: 20000600 IL EPA Id: 1130205267	1412 MORRISSEY DR	NE 1/4 - 1/2 (0.479 mi.)	P65	221
DAIRY MART CONVENIEN NFA/NFR Letter: 2000-03-15 NFA/NFR Letter: 1996-10-28 Incident Num: 972227 Incident Num: 961525 IL EPA Id: 1130205227	1919 SOUTH MAIN ST.	WNW 1/4 - 1/2 (0.497 mi.)	66	222

State and tribal registered storage tank lists

UST: The Underground Storage Tank database contains registered USTs. USTs are regulated under Subtitle I of the Resource Conservation and Recovery Act (RCRA). The data come from the Illinois State Fire Marshal's STC Facility List.

A review of the UST list, as provided by EDR, and dated 04/23/2018 has revealed that there are 4 UST sites within approximately 0.25 miles of the target property.

Equal/Higher Elevation	Address	Direction / Distance	Map ID	Page
STATE FARM PARK Tank Status: Removed Status: CLOSED Facility Id: 4033702	202 E HAMILTON	W 0 - 1/8 (0.098 mi.)	K39	193
Lower Elevation	Address	Direction / Distance	Map ID	Page
F S FARMTOWN Tank Status: Removed Tank Status: Currently in use Status: ACTIVE Facility Id: 4012122	1808 MORRISSEY	0 - 1/8 (0.000 mi.)	A6	21
CENTURY CHERVROLET N Tank Status: Removed Status: CLOSED Facility Id: 4023414	1602 S MORRISSEY DR	ENE 0 - 1/8 (0.077 mi.)	l34	178
HALE COSMECEUTICALS Tank Status: Removed Status: CLOSED Facility Id: 4031479	1619 MORRISSEY DRIVE	NE 0 - 1/8 (0.093 mi.)	J38	190

AST: Listing of all aboveground tanks inspected by Office of State Fire Marshal.

A review of the AST list, as provided by EDR, and dated 01/02/2018 has revealed that there is 1 AST site within approximately 0.25 miles of the target property.

Lower Elevation	Address	Direction / Distance	Map ID	Page
AT&T AMERICAN TOWER,	1907 EAST HAMILTON R	E 1/8 - 1/4 (0.136 mi.)	44	199
Occupancy Number: 001-059-MK				

State and tribal institutional control / engineering control registries

ENG CONTROLS: Sites with Engineering Controls.

A review of the ENG CONTROLS list, as provided by EDR, and dated 03/28/2018 has revealed that there is 1 ENG CONTROLS site within approximately 0.5 miles of the target property.

Lower Elevation	Address	Direction / Distance	Map ID	Page
ENTERPRISE RENT-A-CA	1206 SOUTH VETERANS	ENE 1/4 - 1/2 (0.361 mi.)	O59	216

Illinois Epa Id: 1130205304

INST CONTROL: Legal or administrative restrictions on land use and/or other activities (e.g., groundwater use restrictions) which effectively limit exposure to contamination may be employed as alternatives to removal or treatment of contamination.

A review of the INST CONTROL list, as provided by EDR, and dated 03/28/2018 has revealed that there is 1 INST CONTROL site within approximately 0.5 miles of the target property.

Lower Elevation	Address	Direction / Distance	Map ID	Page
ENTERPRISE RENT-A-CA	1206 SOUTH VETERANS	ENE 1/4 - 1/2 (0.361 mi.)	O59	216
Illinois EPA Id: 1130205304				

State and tribal voluntary cleanup sites

SRP: Illinois Environmental Protection Agency, Site Remediation Program Database

A review of the SRP list, as provided by EDR, and dated 03/28/2018 has revealed that there are 3 SRP sites within approximately 0.5 miles of the target property.

Equal/Higher Elevation	Address	Direction / Distance	Map ID	Page
L. MARIE BISHOP ESTA IL EPA Id: 1130205239	2405 SOUTH MAIN STRE	WSW 1/4 - 1/2 (0.458 mi.)	63	220
Lower Elevation	Address	Direction / Distance	Map ID	Page
ENTERPRISE RENT-A-CA IL EPA Id: 1130205304	1206 SOUTH VETERANS	ENE 1/4 - 1/2 (0.361 mi.)	O59	216
WILDER SUBDIVISION 2 IL EPA ld: 1130205506	IRELAND GROVE ROAD &	ENE 1/4 - 1/2 (0.367 mi.)	O60	218

ADDITIONAL ENVIRONMENTAL RECORDS

Other Ascertainable Records

RCRA NonGen / NLR: RCRAInfo is EPA's comprehensive information system, providing access to data supporting the Resource Conservation and Recovery Act (RCRA) of 1976 and the Hazardous and Solid Waste Amendments (HSWA) of 1984. The database includes selective information on sites which generate, transport, store, treat and/or dispose of hazardous waste as defined by the Resource Conservation and Recovery Act (RCRA). Non-Generators do not presently generate hazardous waste.

A review of the RCRA NonGen / NLR list, as provided by EDR, and dated 12/11/2017 has revealed that there is 1 RCRA NonGen / NLR site within approximately 0.25 miles of the target property.

Lower Elevation	Address	Direction / Distance	Map ID	Page
J M H TRUCKING INC	RR 2 BOX 298A	E 1/8 - 1/4 (0.212 mi.)	M50	206

PADS: The PCB Activity Database identifies generators, transporters, commercial storers and/or brokers and disposers of PCBs who are required to notify the United States Environmental Protection Agency of such activities. The source of this database is the U.S. EPA.

A review of the PADS list, as provided by EDR, and dated 06/01/2017 has revealed that there is 1 PADS site within approximately 0.001 miles of the target property.

Lower Elevation	Address	Direction / Distance	Map ID	Page
ALTER METAL RECYCLIN	512 E HAMILTON RD	0 - 1/8 (0.000 mi.)	H25	164

US AIRS: The database is a sub-system of Aerometric Information Retrieval System (AIRS). AFS contains compliance data on air pollution point sources regulated by the U.S. EPA and/or state and local air regulatory agencies. This information comes from source reports by various stationary sources of air pollution, such as electric power plants, steel mills, factories, and universities, and provides information about the air pollutants they produce. Action, air program, air program pollutant, and general level plant data. It is used to track emissions and compliance data from industrial plants.

A review of the US AIRS list, as provided by EDR, has revealed that there is 1 US AIRS site within approximately 0.001 miles of the target property.

Lower Elevation	Address	Direction / Distance	Map ID	Page
EVERGREEN FS INC	1808 MORRISSEY	0 - 1/8 (0.000 mi.)	A5	21
Database: US AIRS MINOR, Date of	Government Version: 10/12/2016			

FINDS: The Facility Index System contains both facility information and "pointers" to other sources of information that contain more detail. These include: RCRIS; Permit Compliance System (PCS); Aerometric Information Retrieval System (AIRS); FATES (FIFRA [Federal Insecticide Fungicide Rodenticide Act] and TSCA Enforcement System, FTTS [FIFRA/TSCA Tracking System]; CERCLIS; DOCKET (Enforcement Docket used to manage and track information on civil judicial enforcement cases for all environmental statutes); Federal Underground Injection Control (FURS); Federal Reporting Data System (FRDS); Surface Impoundments (SIA); TSCA Chemicals in Commerce Information System (CICS); PADS; RCRA-J (medical waste transporters/disposers); TRIS; and TSCA. The source of this database is the U.S. EPA/NTIS.

A review of the FINDS list, as provided by EDR, and dated 02/21/2018 has revealed that there are 12 FINDS sites within approximately 0.001 miles of the target property.

Equal/Higher Elevation	Address	Direction / Distance	Map ID	Page
WITTENBERG WOODS/PRA	UNKNOWN	0 - 1/8 (0.000 mi.)	20	159
Lower Elevation	Address	Direction / Distance	Map ID	Page
ALTER METAL RECYCLIN	512 E HAMILTON	0 - 1/8 (0.000 mi.)	В3	19
STONE CONTAINER CORP	U S HWY 150 S	0 - 1/8 (0.000 mi.)	7	30
FS CUSTOM TURF	1808 MORRISSEY DRIVE	0 - 1/8 (0.000 mi.)	A9	153
PRECISION TRANSMISSI	1627 COMMERCE PKWY	0 - 1/8 (0.000 mi.)	D11	154
TWIN CITY POWER EQ I	1716 HAMILTON RD	0 - 1/8 (0.000 mi.)	C15	156
TRUGREEN CHEMLAWN	1630 COMMERCE PKWY	0 - 1/8 (0.000 mi.)	B17	158
BUILDING TECH RESEAR	1501 RHODES LANE	0 - 1/8 (0.000 mi.)	H22	161
WEAVERS RENT ALL	1815 S MORRISEY	0 - 1/8 (0.000 mi.)	26	164
ROCKTENN CP LLC	1815 MORRISSEY DR	0 - 1/8 (0.000 mi.)	F27	165
STATE FARM MUTUAL AU	1507 RHODES LN	0 - 1/8 (0.000 mi.)	G28	165
CROWN LIFT TRUCKS	1714 HAMILTON AVE	0 - 1/8 (0.001 mi.)	C31	174

ECHO: ECHO provides integrated compliance and enforcement information for about 800,000 regulated facilities nationwide.

A review of the ECHO list, as provided by EDR, and dated 01/13/2018 has revealed that there are 5 ECHO sites within approximately 0.001 miles of the target property.

Lower Elevation	Address	Direction / Distance	Map ID	Page
STONE CONTAINER CORP	U S HWY 150 S	0 - 1/8 (0.000 mi.)	7	30
FS CUSTOM TURF	1808 MORRISSEY DRIVE	0 - 1/8 (0.000 mi.)	A9	153
PRECISION TRANSMISSI	1627 COMMERCE PKWY	0 - 1/8 (0.000 mi.)	D11	154
BUILDING TECH RESEAR	1501 RHODES LANE	0 - 1/8 (0.000 mi.)	H22	161
CROWN LIFT TRUCKS	1714 HAMILTON AVE	0 - 1/8 (0.001 mi.)	C31	174

AIRS: A listing of air permits and emissions information.

A review of the AIRS list, as provided by EDR, and dated 12/31/2017 has revealed that there are 3 AIRS sites within approximately 0.001 miles of the target property.

Lower Elevation	Address	Direction / Distance	Map ID	Page
EVERGREEN FS INC Facility Id: 7448	1808 MORRISSEY	0 - 1/8 (0.000 mi.)	A2	9
EVERGREEN FS, INC STATE FARM INSURANCE Facility Id: 16378	1808 MORRISSEY DRIVE 1501 RHODES LN	0 - 1/8 (0.000 mi.) 0 - 1/8 (0.000 mi.)	A8 H24	31 163

BOL: Bureau of Land inventory for facility information. Data results are cross-linked with all on-line database system applications from IEPA - Bureau of Land as well as USEPA FRS database.

A review of the BOL list, as provided by EDR, and dated 03/08/2018 has revealed that there are 10 BOL sites within approximately 0.001 miles of the target property.

Lower Elevation	Address	Direction / Distance	Map ID	Page
FLEXITECH INC Site Id: 170001576578 Inv Num: 1130205361	1719 E HAMILTON RD	0 - 1/8 (0.000 mi.)	1	8
EVERGREEN FS, INC Site Id: 170000118101 Inv Num: 1130205409	1808 MORRISSEY DRIVE	0 - 1/8 (0.000 mi.)	A8	31
HEARTLAND PRINTING Site Id: 170002240714 Inv Num: 1130205513	1712 HAMILTON RD STE	0 - 1/8 (0.000 mi.)	E12	156
PRECISION TRANSMISSI Site Id: 170000671903 Inv Num: 1130205214	1627 COMMERCE PKWY	0 - 1/8 (0.000 mi.)	D13	156
TRUGREEN CHEMLAWN Site Id: 170000672573 Inv Num: 1130205288	1630 COMMERCE PKWY	0 - 1/8 (0.000 mi.)	B14	156
ALTER METAL RECYCLIN Site Id: 170002099360	512 E HAMILTON RD	0 - 1/8 (0.000 mi.)	B16	157

EXECUTIVE SUMMARY

Inv Num: 1130205491				
TWIN CITY POWER EQ I Site Id: 170000672127 Inv Num: 1130205238	1716 HAMILTON RD	0 - 1/8 (0.000 mi.)	C18	158
STATE FARM INSURANCE Site Id: 170000672626 Inv Num: 1130205293	1507 RHODES LANE	0 - 1/8 (0.000 mi.)	G21	160
STATE FARM INSURANCE Site Id: 170000117255 Inv Num: 1130205245	1501 RHODES LN	0 - 1/8 (0.000 mi.)	H24	163
CROWN LIFT TRUCKS Site Id: 170001678646 Inv Num: 1130205380	1714 HAMILTON AVE	0 - 1/8 (0.001 mi.)	C29	165

TIER 2: A listing of facilities which store or manufacture hazardous materials and submit a chemical inventory report.

A review of the TIER 2 list, as provided by EDR, and dated 12/31/2017 has revealed that there are 7 TIER 2 sites within approximately 0.001 miles of the target property.

Lower Elevation	Address	Direction / Distance	Map ID	Page	
FLEXITECH INC	1719 E HAMILTON RD	0 - 1/8 (0.000 mi.)	1	8	
STATE FARM INSURANCE	1715 EAST HAMILTON R	0 - 1/8 (0.000 mi.)	C4	19	
EVERGREEN FS, INC	1808 MORRISSEY DRIVE	0 - 1/8 (0.000 mi.)	A8	31	
ALTER METAL RECYCLIN	512 E HAMILTON RD	0 - 1/8 (0.000 mi.)	B16	157	
STATE FARM INSURANCE	1507 RHODES LANE	0 - 1/8 (0.000 mi.)	G21	160	
CROWN LIFT TRUCKS	1714 HAMILTON AVE	0 - 1/8 (0.001 mi.)	C29	165	
CROWN LIFT TRUCKS- B	1714 E. HAMILTON ROA	0 - 1/8 (0.001 mi.)	C30	172	

UIC: Injection wells are used for disposal of fluids by "injection" into the subsurface. The construction of injection wells range from very technical designs with twenty-four hour monitoring to simply a hole dug in the ground to control runoff. As a result of this diversity, the UIC Program divides injection wells into five different classes.

A review of the UIC list, as provided by EDR, and dated 02/21/2018 has revealed that there is 1 UIC site within approximately 0.001 miles of the target property.

Lower Elevation	Address	Direction / Distance	Map ID	Page	
WEAVER'S RENT-ALL	1815 MORRISSEY DRIVE	0 - 1/8 (0.000 mi.)	F19	159	
Facility Id: ILEA755					

EDR HIGH RISK HISTORICAL RECORDS

EDR Exclusive Records

EXECUTIVE SUMMARY

EDR Hist Auto: EDR has searched selected national collections of business directories and has collected listings of potential gas station/filling station/service station sites that were available to EDR researchers. EDR's review was limited to those categories of sources that might, in EDR's opinion, include gas station/filling station/service station establishments. The categories reviewed included, but were not limited to gas, gas station, gasoline station, filling station, auto, automobile repair, auto service station, service station, etc. This database falls within a category of information EDR classifies as "High Risk Historical Records", or HRHR. EDR's HRHR effort presents unique and sometimes proprietary data about past sites and operations that typically create environmental concerns, but may not show up in current government records searches.

A review of the EDR Hist Auto list, as provided by EDR, has revealed that there is 1 EDR Hist Auto site within approximately 0.125 miles of the target property.

Lower Elevation	Address	Direction / Distance	Map ID	Page
PRECISION TRANSMISSI	1627 COMMERCE PKY	0 - 1/8 (0.000 mi.)	D10	153

EXECUTIVE SUMMARY

Due to poor or inadequate address information, the following sites were not mapped. Count: 2 records.

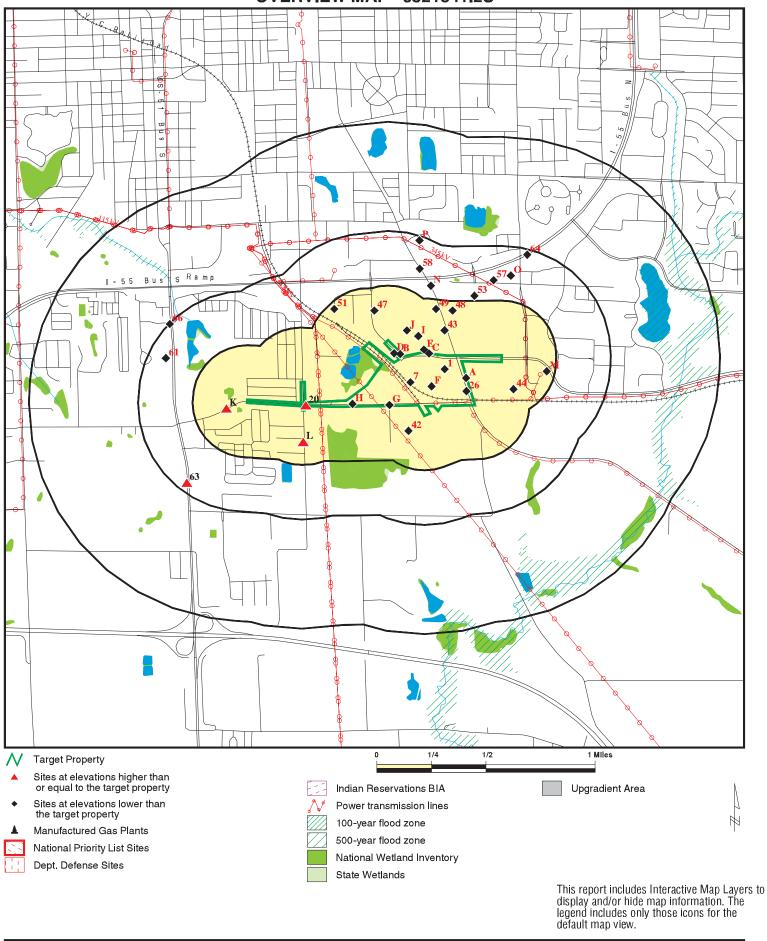
Site Name Database(s)

MCLEAN COUNTY LDELING SEMS-APCHIVE

MCLEAN COUNTY LDFL INC SEMS-ARCHIVE

CDL

OVERVIEW MAP - 5321841.2S



SITE NAME: Hamilton Road Ext.- ESR Addendum Area

ADDRESS: Hamilton Road

Bloomington IL 61704 LAT/LONG: 40.451346 / 88.981176 Hanson Professional Services, Inc.

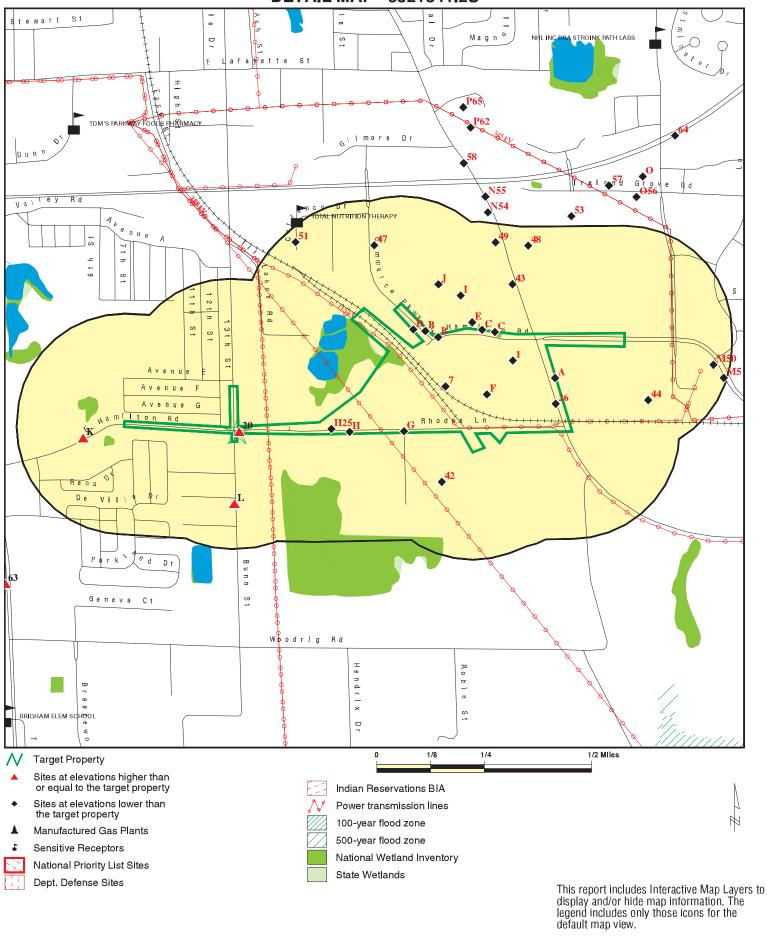
CLIENT: Hanson Profess CONTACT: April H. Becker

INQUIRY#: 5321841.2s

DATE: June 05, 2018 1:27 pm

Copyright © 2018 EDR, Inc. © 2015 TomTom Rel. 2015.

DETAIL MAP - 5321841.2S



SITE NAME: Hamilton Road Ext.- ESR Addendum Area

ADDRESS: Hamilton Road

Bloomington IL 61704 LAT/LONG: 40.451346 / 88.981176 Hanson Professional Services, Inc.

CLIENT: Hanson Profess CONTACT: April H. Becker

INQUIRY#: 5321841.2s

DATE: June 05, 2018 1:28 pm

Database	Search Distance (Miles)	Target Property	< 1/8	1/8 - 1/4	1/4 - 1/2	1/2 - 1	>1	Total Plotted
STANDARD ENVIRONMENT	TAL RECORDS							
Federal NPL site list								
NPL Proposed NPL NPL LIENS	1.000 1.000 0.001		0 0 0	0 0 NR	0 0 NR	0 0 NR	NR NR NR	0 0 0
Federal Delisted NPL sit	e list							
Delisted NPL	1.000		0	0	0	0	NR	0
Federal CERCLIS list								
FEDERAL FACILITY SEMS	0.500 0.500		0 0	0 0	0 0	NR NR	NR NR	0 0
Federal CERCLIS NFRA	P site list							
SEMS-ARCHIVE	0.500		0	0	1	NR	NR	1
Federal RCRA CORRAC	TS facilities li	ist						
CORRACTS	1.000		0	0	0	0	NR	0
Federal RCRA non-COR	RACTS TSD f	acilities list						
RCRA-TSDF	0.500		0	0	0	NR	NR	0
Federal RCRA generator	s list							
RCRA-LQG RCRA-SQG RCRA-CESQG	0.250 0.250 0.250		0 5 5	0 5 1	NR NR NR	NR NR NR	NR NR NR	0 10 6
Federal institutional con engineering controls reg								
LUCIS US ENG CONTROLS US INST CONTROL	0.500 0.500 0.500		0 0 0	0 0 0	0 0 0	NR NR NR	NR NR NR	0 0 0
Federal ERNS list								
ERNS	0.001		0	NR	NR	NR	NR	0
State- and tribal - equiva	lent CERCLIS	3						
SSU	1.000		0	0	0	0	NR	0
State and tribal landfill a solid waste disposal site								
CCDD SWF/LF LF SPECIAL WASTE IL NIPC	0.500 0.500 0.500 0.500		0 0 0 0	0 0 0 0	0 0 0 0	NR NR NR NR	NR NR NR NR	0 0 0 0
State and tribal leaking	storage tank l	ists						
LUST	0.500		2	1	10	NR	NR	13

Database	Search Distance (Miles)	Target Property	< 1/8	1/8 - 1/4	1/4 - 1/2	1/2 - 1	> 1	Total Plotted
INDIAN LUST LUST TRUST	0.500 0.500		0 0	0 0	0 0	NR NR	NR NR	0 0
State and tribal registere	ed storage tal	nk lists						
FEMA UST UST AST INDIAN UST	0.250 0.250 0.250 0.250		0 4 0 0	0 0 1 0	NR NR NR NR	NR NR NR NR	NR NR NR NR	0 4 1 0
State and tribal institution control / engineering co		es						
ENG CONTROLS INST CONTROL	0.500 0.500		0 0	0 0	1 1	NR NR	NR NR	1 1
State and tribal voluntar	y cleanup site	es						
SRP INDIAN VCP	0.500 0.500		0 0	0 0	3 0	NR NR	NR NR	3 0
State and tribal Brownfie	elds sites							
BROWNFIELDS	0.500		0	0	0	NR	NR	0
ADDITIONAL ENVIRONMEN	NTAL RECORD	<u>s</u>						
Local Brownfield lists								
US BROWNFIELDS	0.500		0	0	0	NR	NR	0
Local Lists of Landfill / S Waste Disposal Sites	Solid							
INDIAN ODI ODI DEBRIS REGION 9 IHS OPEN DUMPS	0.500 0.500 0.500 0.500		0 0 0 0	0 0 0 0	0 0 0 0	NR NR NR NR	NR NR NR NR	0 0 0
Local Lists of Hazardous Contaminated Sites	s waste /							
US HIST CDL CDL US CDL	0.001 0.001 0.001		0 0 0	NR NR NR	NR NR NR	NR NR NR	NR NR NR	0 0 0
Local Land Records								
LIENS 2	0.001		0	NR	NR	NR	NR	0
Records of Emergency I	Release Repo	rts						
HMIRS SPILLS SPILLS 90	0.001 0.001 0.001		0 0 0	NR NR NR	NR NR NR	NR NR NR	NR NR NR	0 0 0
Other Ascertainable Rec	cords							
RCRA NonGen / NLR FUDS	0.250 1.000		0 0	1 0	NR 0	NR 0	NR NR	1 0

Database	Search Distance (Miles)	Target Property	< 1/8	1/8 - 1/4	1/4 - 1/2	1/2 - 1	> 1	Total Plotted
	(1411100)						<u> </u>	
DOD	1.000		0	0	0	0	NR	0
SCRD DRYCLEANERS	0.500		0	0	0	NR	NR	0
US FIN ASSUR	0.001		0	NR	NR	NR	NR	0
EPA WATCH LIST	0.001		0	NR	NR	NR	NR	0
2020 COR ACTION	0.250		0	0	NR	NR	NR	0
TSCA	0.001		0	NR	NR	NR	NR	0
TRIS	0.001		0	NR	NR	NR	NR	0
SSTS	0.001		0	NR	NR	NR	NR	0
ROD	1.000		0	0	0	0	NR	0
RMP	0.001		0	NR	NR	NR	NR	0
RAATS	0.001		0	NR	NR	NR	NR	0
PRP PADS	0.001		0 1	NR NR	NR NR	NR NR	NR NR	0
ICIS	0.001 0.001		0	NR NR	NR NR	NR NR	NR NR	1 0
FTTS	0.001		0	NR	NR	NR	NR	0
MLTS	0.001		0	NR	NR	NR	NR	0
COAL ASH DOE	0.001		0	NR	NR	NR	NR	0
COAL ASH EPA	0.500		Ö	0	0	NR	NR	Ö
PCB TRANSFORMER	0.001		Ö	NR	NR	NR	NR	Ö
RADINFO	0.001		Ö	NR	NR	NR	NR	Ö
HIST FTTS	0.001		0	NR	NR	NR	NR	0
DOT OPS	0.001		0	NR	NR	NR	NR	0
CONSENT	1.000		0	0	0	0	NR	0
INDIAN RESERV	0.001		0	NR	NR	NR	NR	0
FUSRAP	1.000		0	0	0	0	NR	0
UMTRA	0.500		0	0	0	NR	NR	0
LEAD SMELTERS	0.001		0	NR	NR	NR	NR	0
US AIRS	0.001		1	NR	NR	NR	NR	1
US MINES	0.250		0	0	NR	NR	NR	0
ABANDONED MINES FINDS	0.001		0 12	NR	NR	NR NR	NR	0 12
UXO	0.001 1.000		0	NR 0	NR 0	0	NR NR	0
DOCKET HWC	0.001		0	NR	NR	NR	NR	0
ECHO	0.001		5	NR	NR	NR	NR	5
FUELS PROGRAM	0.250		Ö	0	NR	NR	NR	0
AIRS	0.001		3	NR	NR	NR	NR	3
BOL	0.001		10	NR	NR	NR	NR	10
CHICAGO ENV	0.001		0	NR	NR	NR	NR	0
COAL ASH	0.500		0	0	0	NR	NR	0
DRYCLEANERS	0.250		0	0	NR	NR	NR	0
Financial Assurance	0.001		0	NR	NR	NR	NR	0
HWAR	0.001		0	NR	NR	NR	NR	0
IMPDMENT	0.500		0	0	0	NR	NR	0
NPDES	0.001		0	NR	NR	NR	NR	0
PIMW	0.250		0	0	NR	NR	NR	0
TIER 2	0.001		7	NR	NR	NR	NR	7
UIC	0.001		1	NR	NR	NR	NR	1
EDR HIGH RISK HISTORICA	L RECORDS							
EDR Exclusive Records								
EDR MGP	1.000		0	0	0	0	NR	0

Database	Search Distance (Miles)	Target Property	< 1/8	1/8 - 1/4	1/4 - 1/2	1/2 - 1	> 1	Total Plotted
EDR Hist Auto EDR Hist Cleaner	0.125 0.125		1 0	NR NR	NR NR	NR NR	NR NR	1 0
EDR RECOVERED GOVE	-	/ES						
RGA HWS	0.001		0	NR	NR	NR	NR	0
RGA LF RGA LUST	0.001 0.001		0 0	NR NR	NR NR	NR NR	NR NR	0 0
- Totals		0	57	9	16	0	0	82

NOTES:

TP = Target Property

NR = Not Requested at this Search Distance

Sites may be listed in more than one database

Direction Distance

Elevation Site Database(s) EPA ID Number

1 FLEXITECH INC BOL \$113297321 1719 E HAMILTON RD TIER 2 N/A

< 1/8 BLOOMINGTON, IL 61704 1 ft.

11.

BOL:

 Relative:
 Site Id:
 170001576578

 Lower
 Inv Num:
 1130205361

 Actual:
 Interest Name:
 Flexitech Inc

 852 ft.
 Interest Type:
 BOL

 Media Code:
 LAND

TIER 2:

Year: 2016
Corporate Name: Flexitech Inc.
Latitude: 40.4537
Longitude: -88.969
Facility Fax: 2178405768

Fire Dept: Bloomington Fire Department

LEPC: McLean
Owner: Flexitech Inc.
Owner Phone: 3096644225

Owner Street: 1719 East Hamilton Road
Owner City/State/ZipCode: Bloomington, IL 61704-

Mailing Name: Flexitech Inc.

Mailing Street: 1719 E. Hamilton Rd.
Mailing City/State/ZipCode: Bloomington, IL 61704Chemical Name: Lead Acid Battery

CAS Number: N/A Chemical EHS: No

Chemical Contents: Mixture, Liquid,
Chemical Health Hazards: Immediate, Delayed,
Chemical Max Daily Amount(pounds): 10,000-24,999
Chemical Avg Daily Amount(pounds): 10,000-24,999
Max Daily Range: Not reported

Year: 2015
Corporate Name: Flexitech Inc.
Latitude: 40.4537
Longitude: -88.969
Facility Fax: 2178405768

Fire Dept: Bloomington Fire Department

LEPC: McLean
Owner: Flexitech Inc.
Owner Phone: 3096644225

Owner Street: 1719 East Hamilton Road Owner City/State/ZipCode: Bloomington, IL 61704-

Mailing Name: Flexitech Inc.

Mailing Street: 1719 E. Hamilton Rd.
Mailing City/State/ZipCode: Bloomington, IL 61704Chemical Name: Lead Acid Battery

CAS Number: N/A Chemical EHS: No

Chemical Contents: Mixture, Liquid,
Chemical Health Hazards: Immediate, Delayed,
Chemical Max Daily Amount(pounds): 10,000-24,999
Chemical Avg Daily Amount(pounds): 10,000-24,999
Max Daily Range: Not reported

EDR ID Number

Direction Distance

Elevation Site Database(s) EPA ID Number

A2 EVERGREEN FS INC AIRS S107741839
1808 MORRISSEY N/A

< 1/8 BLOOMINGTON, IL 61704 1 ft.

Site 1 of 5 in cluster A

Relative: AIRS:

Lower2nd Address:Not reportedActual:Facility ID:7448856 ft.Year:2006

Contact Name: Bob Eichelberger
Contact Title: Not reported
Contact Telephone: 309-662-9321
Contact Fax: 309-662-9325
Contact Ext: Not reported

Contact Email: bobe@evergreen.com

ID Number: 113804AAA
Cease Operation Date: Not reported
SIC Code: 5191
NAICS: Not reported
Type Code: LOC
Latitude: 40.452158
Longitude: -88.964821

Detail:

ID Number: 113804AAA
Tons Per Year: CF4
Year: Not reported
Pollutant Code: CF4

ID Number: 113804AAA
Tons Per Year: COG
Year: Not reported

Pollutant Code: COG

ID Number: 113804AAA

Tons Per Year: 0.1700000000000001

Year: 2012 Pollutant Code: VOM

ID Number: 113804AAA

Year: 2009 Pollutant Code: VOM

ID Number: 113804AAA

Tons Per Year: 0.2092700000000001

Year: 2008 Pollutant Code: VOM

 ID Number:
 113804AAA

 Tons Per Year:
 CF4

 Year:
 2014

 Pollutant Code:
 CF4

ID Number: 113804AAA
Tons Per Year: COG
Year: 2014
Pollutant Code: COG

EDR ID Number

Direction Distance Elevation

stance EDR ID Number evation Site Database(s) EPA ID Number

EVERGREEN FS INC (Continued)

S107741839

ID Number: 113804AAA

Tons Per Year: 0.2101840000000001

Year: Not reported Pollutant Code: VOM

ID Number: 113804AAA

Tons Per Year: 0.2101840000000001

Year: 2014 Pollutant Code: VOM

ID Number: 113804AAA

Tons Per Year: 0.179999999999999

Year: 2011 Pollutant Code: VOM

ID Number: 113804AAA

Tons Per Year: 0.1700000000000001

Year: 2010 Pollutant Code: VOM

ID Number: 113804AAA

Year: 2009 Pollutant Code: VOM

ID Number: 113804AAA

Tons Per Year: 0.2092700000000001

Year: 2008 Pollutant Code: VOM

2nd Address: Not reported Facility ID: Not reported Year: 2010 Contact Name: Not reported Not reported Contact Title: Contact Telephone: Not reported Contact Fax: Not reported Not reported Contact Ext: Not reported Contact Email: ID Number: 113804AAA Cease Operation Date: Not reported SIC Code: 5191 NAICS: Not reported Type Code: Not reported Latitude: Not reported

Detail:

Longitude:

ID Number: 113804AAA
Tons Per Year: CF4
Year: Not reported

Not reported

Pollutant Code: CF4

ID Number: 113804AAA
Tons Per Year: COG
Year: Not reported
Pollutant Code: COG

Direction Distance

EDR ID Number Elevation Site Database(s) **EPA ID Number**

EVERGREEN FS INC (Continued)

S107741839

ID Number: 113804AAA

0.17000000000000001 Tons Per Year:

2012 Year: Pollutant Code: VOM

ID Number: 113804AAA

Tons Per Year: 0.19928999999999999

Year: 2009 Pollutant Code: VOM

ID Number: 113804AAA

0.20927000000000001 Tons Per Year:

Year: 2008 Pollutant Code: VOM

ID Number: 113804AAA Tons Per Year: CF4 2014 Year:

Pollutant Code: CF4

ID Number: 113804AAA Tons Per Year: COG Year: 2014 Pollutant Code: COG

ID Number: 113804AAA

0.21018400000000001 Tons Per Year:

Year: Not reported Pollutant Code: VOM

ID Number: 113804AAA

Tons Per Year: 0.21018400000000001

Year: 2014 Pollutant Code: VOM

ID Number: 113804AAA

Tons Per Year: 0.1799999999999999

Year: 2011 Pollutant Code: VOM

ID Number: 113804AAA

Tons Per Year: 0.170000000000000001

Year: 2010 Pollutant Code: VOM

ID Number: 113804AAA

Tons Per Year: 0.1992899999999999

Year: 2009 Pollutant Code: VOM

113804AAA ID Number:

Tons Per Year: 0.20927000000000001

2008 Year: Pollutant Code: VOM

2nd Address: Not reported

Direction Distance Elevation

nce EDR ID Number ation Site Database(s) EPA ID Number

Not reported

Not reported

EVERGREEN FS INC (Continued)

S107741839

Facility ID: Not reported 2008 Year: Contact Name: Not reported Contact Title: Not reported Contact Telephone: Not reported Contact Fax: Not reported Contact Ext: Not reported Contact Email: Not reported ID Number: 113804AAA Cease Operation Date: Not reported SIC Code: 5191 NAICS: Not reported Type Code: Not reported

Detail:

Latitude:

Longitude:

ID Number: 113804AAA
Tons Per Year: CF4
Year: Not reported

Pollutant Code: CF4

ID Number: 113804AAA
Tons Per Year: COG
Year: Not reported
Pollutant Code: COG

ID Number: 113804AAA

Tons Per Year: 0.1700000000000001

Year: 2012 Pollutant Code: VOM

ID Number: 113804AAA

Tons Per Year: 0.1992899999999999

Year: 2009 Pollutant Code: VOM

ID Number: 113804AAA

Tons Per Year: 0.2092700000000001

Year: 2008 Pollutant Code: VOM

 ID Number:
 113804AAA

 Tons Per Year:
 CF4

 Year:
 2014

 Pollutant Code:
 CF4

 ID Number:
 113804AAA

 Tons Per Year:
 COG

 Year:
 2014

 Pollutant Code:
 COG

ID Number: 113804AAA

Tons Per Year: 0.2101840000000001

Year: Not reported Pollutant Code: VOM

Poliutarit Code.

ID Number: 113804AAA

MAP FINDINGS Map ID Direction

Distance

EDR ID Number Elevation Site Database(s) **EPA ID Number**

EVERGREEN FS INC (Continued)

S107741839

Tons Per Year: 0.21018400000000001

Year: 2014 Pollutant Code: VOM

ID Number: 113804AAA

0.1799999999999999 Tons Per Year:

Year: 2011 Pollutant Code: VOM

ID Number: 113804AAA

0.170000000000000001 Tons Per Year:

Year: 2010 Pollutant Code: VOM

ID Number: 113804AAA

0.19928999999999999 Tons Per Year:

Year: 2009 Pollutant Code: VOM

ID Number: 113804AAA

0.20927000000000001 Tons Per Year:

2008 Year: Pollutant Code: VOM

2nd Address: Not reported Facility ID: Not reported Year: 2011 Contact Name: Not reported Contact Title: Not reported Contact Telephone: Not reported Contact Fax: Not reported Contact Ext: Not reported Contact Email: Not reported 113804AAA ID Number: Cease Operation Date: Not reported SIC Code: 5191 NAICS: Not reported

Type Code: Not reported Not reported Latitude: Longitude: Not reported

Detail:

ID Number: 113804AAA Tons Per Year: CF4

Year: Not reported

Pollutant Code: CF4

ID Number: 113804AAA Tons Per Year: COG Year: Not reported Pollutant Code: COG

ID Number: 113804AAA

Tons Per Year: 0.170000000000000001

Year: 2012 Pollutant Code: VOM

Distance Elevation

nce EDR ID Number ation Site Database(s) EPA ID Number

EVERGREEN FS INC (Continued)

S107741839

ID Number: 113804AAA

Tons Per Year: 0.199289999999999

Year: 2009 Pollutant Code: VOM

ID Number: 113804AAA

Tons Per Year: 0.2092700000000001

Year: 2008 Pollutant Code: VOM

ID Number: 113804AAA
Tons Per Year: CF4
Year: 2014
Pollutant Code: CF4

ID Number:113804AAATons Per Year:COGYear:2014Pollutant Code:COG

ID Number: 113804AAA

Tons Per Year: 0.2101840000000001

Year: Not reported Pollutant Code: VOM

ID Number: 113804AAA

Tons Per Year: 0.2101840000000001

Year: 2014 Pollutant Code: VOM

ID Number: 113804AAA

Tons Per Year: 0.1799999999999999

Year: 2011 Pollutant Code: VOM

ID Number: 113804AAA

Tons Per Year: 0.17000000000000001

Year: 2010 Pollutant Code: VOM

ID Number: 113804AAA

Year: 2009 Pollutant Code: VOM

ID Number: 113804AAA

Tons Per Year: 0.2092700000000001

Year: 2008 Pollutant Code: VOM

2nd Address:Not reportedFacility ID:Not reportedYear:2009Contact Name:Not reportedContact Title:Not reportedContact Telephone:Not reported

MAP FINDINGS Map ID Direction

Distance

EDR ID Number Elevation Site Database(s) **EPA ID Number**

EVERGREEN FS INC (Continued)

S107741839

Contact Fax: Not reported Not reported Contact Ext: Contact Email: Not reported ID Number: 113804AAA Cease Operation Date: Not reported SIC Code: 5191

NAICS: Not reported Type Code: Not reported Latitude: Not reported Longitude: Not reported

Detail:

113804AAA ID Number: Tons Per Year: CF4 Year: Not reported Pollutant Code: CF4

ID Number: 113804AAA Tons Per Year: COG Year: Not reported Pollutant Code: COG

ID Number: 113804AAA

Tons Per Year: 0.17000000000000001

2012 Year: Pollutant Code: VOM

ID Number: 113804AAA

Tons Per Year: 0.1992899999999999

Year: 2009 Pollutant Code: VOM

ID Number: 113804AAA

0.20927000000000001 Tons Per Year:

Year: 2008 Pollutant Code: VOM

ID Number: 113804AAA Tons Per Year: CF4 2014 Year: CF4 Pollutant Code:

ID Number: 113804AAA Tons Per Year: COG Year: 2014 COG Pollutant Code:

113804AAA ID Number:

Tons Per Year: 0.21018400000000001

Not reported Year: Pollutant Code: VOM

ID Number: 113804AAA

0.21018400000000001 Tons Per Year:

2014 Year: VOM Pollutant Code:

ID Number: 113804AAA

MAP FINDINGS Map ID Direction

Distance

EDR ID Number Elevation Site Database(s) **EPA ID Number**

EVERGREEN FS INC (Continued)

S107741839

Tons Per Year: 0.1799999999999999

Year: 2011 Pollutant Code: VOM

ID Number: 113804AAA

0.17000000000000001 Tons Per Year:

Year: 2010 Pollutant Code: VOM

ID Number: 113804AAA

0.1992899999999999 Tons Per Year:

Year: 2009 Pollutant Code: VOM

ID Number: 113804AAA

0.20927000000000001 Tons Per Year:

Year: 2008 Pollutant Code: VOM

2nd Address: Not reported Facility ID: Not reported Year: 2012 Contact Name: Not reported Not reported Contact Title: Not reported Contact Telephone: Not reported Contact Fax: Contact Ext: Not reported Not reported Contact Email: 113804AAA ID Number: Cease Operation Date: Not reported

NAICS: Not reported Type Code: Not reported Not reported Latitude: Longitude: Not reported

5191

Detail:

SIC Code:

ID Number: 113804AAA Tons Per Year: CF4 Year: Not reported Pollutant Code: CF4

ID Number: 113804AAA Tons Per Year: COG Year: Not reported Pollutant Code: COG

ID Number: 113804AAA

0.170000000000000001 Tons Per Year:

Year: 2012 Pollutant Code: VOM

ID Number: 113804AAA

Tons Per Year: 0.1992899999999999

2009 Year: Pollutant Code: VOM

Direction Distance Elevation

stance EDR ID Number evation Site Database(s) EPA ID Number

EVERGREEN FS INC (Continued)

S107741839

ID Number: 113804AAA

Tons Per Year: 0.2092700000000001

Year: 2008 Pollutant Code: VOM

 ID Number:
 113804AAA

 Tons Per Year:
 CF4

 Year:
 2014

 Pollutant Code:
 CF4

ID Number: 113804AAA
Tons Per Year: COG
Year: 2014
Pollutant Code: COG

ID Number: 113804AAA

Tons Per Year: 0.2101840000000001

Year: Not reported

Pollutant Code: VOM

ID Number: 113804AAA

Tons Per Year: 0.2101840000000001

Year: 2014 Pollutant Code: VOM

ID Number: 113804AAA

Year: 2011 Pollutant Code: VOM

ID Number: 113804AAA

Tons Per Year: 0.1700000000000001

Year: 2010 Pollutant Code: VOM

ID Number: 113804AAA

Year: 2009 Pollutant Code: VOM

ID Number: 113804AAA

Tons Per Year: 0.2092700000000001

Year: 2008 Pollutant Code: VOM

2nd Address: Not reported Facility ID: 7448
Year: 2007

Contact Name: Bob Eichelberger Contact Title: Not reported 309-662-9321 Contact Telephone: Not reported Contact Fax: Contact Ext: Not reported Not reported Contact Email: ID Number: 113804AAA Cease Operation Date: Not reported

Direction Distance Elevation

stance EDR ID Number evation Site Database(s) EPA ID Number

EVERGREEN FS INC (Continued)

S107741839

SIC Code: 5191

NAICS: Not reported

Type Code: Not reported

Latitude: Not reported

Longitude: Not reported

Detail:

ID Number: 113804AAA Tons Per Year: CF4

Year: Not reported

Pollutant Code: CF4

ID Number:113804AAATons Per Year:COGYear:Not reportedPollutant Code:COG

ID Number: 113804AAA

Tons Per Year: 0.1700000000000001

Year: 2012 Pollutant Code: VOM

ID Number: 113804AAA

Year: 2009 Pollutant Code: VOM

ID Number: 113804AAA

Tons Per Year: 0.2092700000000001

Year: 2008 Pollutant Code: VOM

ID Number:113804AAATons Per Year:CF4Year:2014Pollutant Code:CF4

ID Number:113804AAATons Per Year:COGYear:2014Pollutant Code:COG

ID Number: 113804AAA

Tons Per Year: 0.2101840000000001

Year: Not reported Pollutant Code: VOM

ID Number: 113804AAA

Tons Per Year: 0.2101840000000001

Year: 2014 Pollutant Code: VOM

ID Number: 113804AAA

Year: 2011 Pollutant Code: VOM

ID Number: 113804AAA

Direction Distance

Distance Elevation Site EDR ID Number

EDR ID Number

EPA ID Number

EVERGREEN FS INC (Continued) S107741839

Tons Per Year: 0.1700000000000001

Year: 2010 Pollutant Code: VOM

ID Number: 113804AAA

Year: 2009 Pollutant Code: VOM

ID Number: 113804AAA

Tons Per Year: 0.2092700000000001

Year: 2008 Pollutant Code: VOM

B3 ALTER METAL RECYCLING BLOOMINGTON FINDS 1017812330

512 E HAMILTON N/A

/8 BLOOMINGTON, IL 61704

< 1/8 BLOOMINGTON, IL 61704 1 ft.

Site 1 of 4 in cluster B

Relative: FINDS:

Lower

Actual: Registry ID: 110064372780

850 ft.

Environmental Interest/Information System

ACES (Illinois - Agency Compliance And Enforcement System) is the

Illinois EPA Project to facilitate the permitting operations

Click this hyperlink while viewing on your computer to access

additional FINDS: detail in the EDR Site Report.

C4 STATE FARM INSURANCE COMPANIES - HAMILTON WAREHOUS TIER 2 S118839002

1715 EAST HAMILTON ROAD

< 1/8 BLOOMINGTON, IL 61704

1 ft.

Site 1 of 7 in cluster C

Relative: TIER 2: Lower Year: 2017

Actual: Corporate Name: State Farm Insurance Companies - Hamilton Warehouse

 851 ft.
 Latitude:
 40.4538

 Longitude:
 -88.9699

 Facility Fax:
 3097662996

Fire Dept: Bloomington Fire Department

LEPC: McLean

Owner: State Farm - Hamilton Warehouse

Owner Phone: 3097633357

Owner Street: 1715 East hamilton Road Owner City/State/ZipCode: Bloomington, IL 61704-

Mailing Name: State Farm Insurance Companies
Mailing Street: Three State Farm Plaza, L-1
Mailing City/State/ZipCode: Bloomington, IL 61791-

Chemical Name: SULFURIC ACID

CAS Number: 7664939

N/A

Direction Distance

Elevation Site Database(s) EPA ID Number

STATE FARM INSURANCE COMPANIES - HAMILTON WAREHOUSE (Continued)

S118839002

EDR ID Number

Chemical EHS: Yes

Chemical Contents: Pure, Liquid,

Chemical Health Hazards: Reactivity, Immediate,

Chemical Max Daily Amount(pounds): 1,000-4,999
Chemical Avg Daily Amount(pounds): 1,000-4,999
Max Daily Range: Not reported

Year: 2016

Corporate Name: State Farm Insurance Companies - Hamilton Warehouse

 Latitude:
 40.4538

 Longitude:
 -88.9699

 Facility Fax:
 3097662996

Fire Dept: Bloomington Fire Department

LEPC: McLean

Owner: State Farm - Hamilton Warehouse

Owner Phone: 3097669444

Owner Street: 1715 East hamilton Road Owner City/State/ZipCode: Bloomington, IL 61704-

Mailing Name: State Farm Insurance Companies
Mailing Street: One State Farm Plaza, C-2
Mailing City/State/ZipCode: Bloomington, IL 61710-0001

Chemical Name: Sulfuric acid
CAS Number: 7664939
Chemical EHS: Yes
Chemical Contents: Pure, Liquid,

Chemical Health Hazards: Reactivity, Immediate,

Chemical Max Daily Amount(pounds): 1,000-4,999
Chemical Avg Daily Amount(pounds): 1,000-4,999
Max Daily Range: Not reported

Year: 2015

Corporate Name: State Farm Insurance Companies - Hamilton Warehouse

 Latitude:
 40.4538

 Longitude:
 -88.9699

 Facility Fax:
 3097662996

Fire Dept: Bloomington Fire Department

LEPC: McLean

Owner: State Farm - Hamilton Warehouse

Owner Phone: 3097633357

Owner Street: 1715 East hamilton Road Owner City/State/ZipCode: Bloomington, IL 61704-

Mailing Name: State Farm Insurance Companies
Mailing Street: One State Farm Plaza, C-2
Mailing City/State/ZipCode: Bloomington, IL 61710-0001

Chemical Name: Sulfuric acid
CAS Number: 7664939
Chemical EHS: Yes

Chemical Contents: Pure, Liquid,

Chemical Health Hazards: Reactivity, Immediate,

Chemical Max Daily Amount(pounds): 1,000-4,999
Chemical Avg Daily Amount(pounds): 1,000-4,999
Max Daily Range: Not reported

Direction Distance

Distance Elevation Site EDR ID Number

Database(s) EPA ID Number

A5 EVERGREEN FS INC US AIRS 1006518552

1808 MORRISSEY N/A

< 1/8 BLOOMINGTON, IL 61704

1 ft.

Site 2 of 5 in cluster A

Relative: US AIRS MINOR:

Lower Envid: 1006518552

Actual: Region Code: 05

856 ft. Programmatic ID: AIR IL000113804AAA Facility Registry ID: 110001347178

D and B Number:

Primary SIC Code:

NAICS Code:

Default Air Classification Code:

Facility Type of Ownership Code:

Air CMS Category Code:

HPV Status:

Not reported

Not reported

US AIRS MINOR:

Envid: 1006518552

Region Code: 05

Programmatic ID: AIR IL000113804AAA
Facility Registry ID: 110001347178
D and B Number: Not reported
Primary SIC Code: 5191
NAICS Code: 424910
Default Air Classification Code: MIN
Facility Type of Ownership Code: POF

Air CMS Category Code: Not reported HPV Status: Not reported

A6 F S FARMTOWN UST U001145748
1808 MORRISSEY N/A

< 1/8 BLOOMINGTON, IL 61704

1 ft.

Site 3 of 5 in cluster A

Relative: UST:

LowerFacility ID:4012122Actual:Facility Status:ACTIVE

856 ft. Facility Type: SELF-SERVICE/UNATTENDED SELF-SERVICE

Owner Id: U0027569
Owner Name: Evergreen FS, Inc.
Owner Address: P.O. Box 1367
Owner City,St,Zip: Bloomington, IL 61702

Tank Number:

Tank Status: Removed Tank Capacity: 6000 Tank Substance: Gasoline Last Used Date: Not reported OSFM First Notify Date: 5/6/1986 Red Tag Issue Date: Not reported Install Date: Not reported **Green Tag Decal:** S005146 **Green Tag Issue Date:** 7/20/2017 **Green Tag Expire Date:** 12/31/2019 Fee Due: \$0.00

Direction Distance

EDR ID Number Elevation Site Database(s) **EPA ID Number**

F S FARMTOWN (Continued)

U001145748

Motor Fuel Permit Inspection Date: 7/20/2017 Motor Fuel Permit Expiration Date: 12/31/2019 MOTOR FUEL TYPE: SelfSrv Pending Nov: Ν IEMA: 98-2996 **Equipment Type:** Not reported Equipment: Not reported Last Passing Date: Not reported Test Expire Date: Not reported Removed Date: 12/7/1998 Abandoned Date: Not reported

Tank Number: 10

Tank Status: Currently in use

30000 Tank Capacity: Tank Substance: **Dyed Diesel** Last Used Date: Not reported OSFM First Notify Date: 4/9/2007 Red Tag Issue Date: Not reported Install Date: 11/8/2006 **Green Tag Decal:** S005146 **Green Tag Issue Date:** 7/20/2017 **Green Tag Expire Date:** 12/31/2019 Fee Due: \$0.00 Motor Fuel Permit Inspection Date: 7/20/2017 Motor Fuel Permit Expiration Date: 12/31/2019 MOTOR FUEL TYPE: SelfSrv

Pending Nov: IEMA: Not reported

Corrosion Prot - Piping **Equipment Type:** Equipment: Other Aboveground Piping

Last Passing Date: Test Expire Date: N/A

Removed Date: Not reported Not reported Abandoned Date:

Tank Number: 11

Currently in use Tank Status:

Tank Capacity: 30000 Tank Substance: **Dyed Diesel** Last Used Date: Not reported 4/9/2007 OSFM First Notify Date: Red Tag Issue Date: Not reported Install Date: 11/8/2006 **Green Tag Decal:** S005146 Green Tag Issue Date: 7/20/2017 **Green Tag Expire Date:** 12/31/2019 Fee Due: \$0.00

Motor Fuel Permit Inspection Date: 7/20/2017 Motor Fuel Permit Expiration Date: 12/31/2019 MOTOR FUEL TYPE: SelfSrv Pending Nov:

IEMA: Not reported

Equipment Type: Corrosion Prot - Piping Equipment: Other Aboveground Piping

Direction Distance Elevation

Site Database(s) **EPA ID Number**

F S FARMTOWN (Continued)

U001145748

EDR ID Number

Last Passing Date: N/A Test Expire Date: N/A

Removed Date: Not reported Abandoned Date: Not reported

Tank Number: 12

Tank Status: Currently in use

Tank Capacity: 30000 Tank Substance: **Dyed Diesel** Last Used Date: Not reported 4/9/2007 OSFM First Notify Date: Red Tag Issue Date: Not reported Install Date: 11/8/2006 **Green Tag Decal:** S005146 7/20/2017 **Green Tag Issue Date:** 12/31/2019 **Green Tag Expire Date:** Fee Due: \$0.00 Motor Fuel Permit Inspection Date: 7/20/2017 Motor Fuel Permit Expiration Date: 12/31/2019

MOTOR FUEL TYPE: SelfSrv Pending Nov: Ν

Not reported IEMA:

Equipment Type: Corrosion Prot - Piping Equipment: Other Aboveground Piping

Last Passing Date: N/A Test Expire Date: N/A

Removed Date: Not reported Abandoned Date: Not reported

Tank Number: 13

Tank Status: Currently in use Tank Capacity: 30000

Diesel Fuel Tank Substance: Not reported Last Used Date: OSFM First Notify Date: 4/9/2007 Red Tag Issue Date: Not reported Install Date: 11/8/2006 **Green Tag Decal:** S005146 Green Tag Issue Date: 7/20/2017 **Green Tag Expire Date:** 12/31/2019 Fee Due: \$0.00 Motor Fuel Permit Inspection Date: 7/20/2017 Motor Fuel Permit Expiration Date: 12/31/2019

MOTOR FUEL TYPE: SelfSrv Pending Nov: Ν IEMA: Not reported

Equipment Type: Corrosion Prot - Piping Equipment: Other Aboveground Piping

Last Passing Date: N/A Test Expire Date: Not reported Removed Date: Abandoned Date: Not reported

Tank Number: 14

Direction
Distance
Elevation

tance EDR ID Number vation Site Database(s) EPA ID Number

F S FARMTOWN (Continued)

MOTOR FUEL TYPE:

MOTOR FUEL TYPE:

U001145748

Tank Status: Currently in use

30000 Tank Capacity: Tank Substance: B-99 Last Used Date: Not reported OSFM First Notify Date: 4/9/2007 Not reported Red Tag Issue Date: Install Date: 11/8/2006 S005146 **Green Tag Decal:** Green Tag Issue Date: 7/20/2017 **Green Tag Expire Date:** 12/31/2019 Fee Due: \$0.00 Motor Fuel Permit Inspection Date: 7/20/2017 Motor Fuel Permit Expiration Date: 12/31/2019

Pending Nov: N IEMA: Not reported

Equipment Type: Corrosion Prot - Piping
Equipment: Other Aboveground Piping

SelfSrv

Last Passing Date: N/A
Test Expire Date: N/A

Removed Date: Not reported Abandoned Date: Not reported

Tank Number: 15

Tank Status: Currently in use Tank Capacity: 30000 Tank Substance: Diesel Fuel Last Used Date: Not reported OSFM First Notify Date: 4/9/2007 Red Tag Issue Date: Not reported Install Date: 11/8/2006 **Green Tag Decal:** S005146 **Green Tag Issue Date:** 7/20/2017 **Green Tag Expire Date:** 12/31/2019 Fee Due: \$0.00 Motor Fuel Permit Inspection Date: 7/20/2017 Motor Fuel Permit Expiration Date: 12/31/2019

Pending Nov: N IEMA: Not reported

Equipment Type: Corrosion Prot - Piping Equipment: Other Aboveground Piping

SelfSrv

Last Passing Date: N/A
Test Expire Date: N/A

Removed Date: Not reported Abandoned Date: Not reported

Tank Number: 16

Tank Status:Currently in useTank Capacity:30000Tank Substance:Diesel FuelLast Used Date:Not reportedOSFM First Notify Date:4/9/2007Red Tag Issue Date:Not reportedInstall Date:11/8/2006

Direction Distance Elevation

e EDR ID Number on Site Database(s) EPA ID Number

F S FARMTOWN (Continued)

U001145748

Green Tag Decal: S005146 **Green Tag Issue Date:** 7/20/2017 **Green Tag Expire Date:** 12/31/2019 Fee Due: \$0.00 Motor Fuel Permit Inspection Date: 7/20/2017 Motor Fuel Permit Expiration Date: 12/31/2019 MOTOR FUEL TYPE: SelfSrv Pending Nov: Ν

IEMA: Not reported

Equipment Type: Corrosion Prot - Piping Equipment: Other Aboveground Piping

Last Passing Date: N/A
Test Expire Date: N/A
Perpayed Date: N/A
Not re

Removed Date: Not reported Abandoned Date: Not reported

Tank Number: 17

Tank Status: Currently in use

Tank Capacity: 15000 Tank Substance: Ethanol Last Used Date: Not reported OSFM First Notify Date: 4/9/2007 Red Tag Issue Date: Not reported Install Date: 11/8/2006 **Green Tag Decal:** S005146 **Green Tag Issue Date:** 7/20/2017 **Green Tag Expire Date:** 12/31/2019 Fee Due: \$0.00 Motor Fuel Permit Inspection Date: 7/20/2017 Motor Fuel Permit Expiration Date: 12/31/2019 MOTOR FUEL TYPE: SelfSrv

IEMA: Not reported

Equipment Type: Corrosion Prot - Piping Equipment: Other Aboveground Piping

Last Passing Date: N/A
Test Expire Date: N/A

Pending Nov:

Removed Date: Not reported Abandoned Date: Not reported

Tank Number: 18

Motor Fuel Permit Expiration Date:

MOTOR FUEL TYPE:

Tank Status: Currently in use

Tank Capacity: 15000 **Dyed Diesel** Tank Substance: Last Used Date: Not reported **OSFM First Notify Date:** 4/9/2007 Red Tag Issue Date: Not reported Install Date: 11/8/2006 S005146 **Green Tag Decal: Green Tag Issue Date:** 7/20/2017 **Green Tag Expire Date:** 12/31/2019 \$0.00 Fee Due: Motor Fuel Permit Inspection Date: 7/20/2017

12/31/2019

SelfSrv

Direction Distance

EDR ID Number Elevation Site Database(s) **EPA ID Number**

F S FARMTOWN (Continued)

U001145748

Pending Nov: Ν

IEMA: Not reported

Corrosion Prot - Piping **Equipment Type:** Equipment: Other Aboveground Piping

Last Passing Date: N/A Test Expire Date: N/A

Removed Date: Not reported Abandoned Date: Not reported

Tank Number: 19

Tank Status: Currently in use

15000 Tank Capacity: Tank Substance: Kerosene Last Used Date: Not reported OSFM First Notify Date: 4/9/2007 Red Tag Issue Date: Not reported Install Date: 11/8/2006 **Green Tag Decal:** S005146 Green Tag Issue Date: 7/20/2017 **Green Tag Expire Date:** 12/31/2019 Fee Due: \$0.00 Motor Fuel Permit Inspection Date: 7/20/2017 Motor Fuel Permit Expiration Date: 12/31/2019

MOTOR FUEL TYPE: SelfSrv Pending Nov: Ν

Not reported IEMA:

Equipment Type: Corrosion Prot - Piping Equipment: Other Aboveground Piping

Last Passing Date: N/A Test Expire Date: N/A

Removed Date: Not reported Abandoned Date: Not reported

Tank Number: 2

Tank Status: Removed Tank Capacity: 6000 Tank Substance: Diesel Fuel Not reported Last Used Date: OSFM First Notify Date: 5/6/1986 Red Tag Issue Date: Not reported Install Date: Not reported S005146 **Green Tag Decal:** Green Tag Issue Date: 7/20/2017 **Green Tag Expire Date:** 12/31/2019 Fee Due: \$0.00

Motor Fuel Permit Inspection Date: 7/20/2017 Motor Fuel Permit Expiration Date: 12/31/2019 MOTOR FUEL TYPE: SelfSrv Pending Nov:

IEMA: Not reported Equipment Type: Not reported Equipment: Not reported Last Passing Date: Not reported Test Expire Date: Not reported Removed Date: 12/7/1998

Direction Distance Elevation

EDR ID Number Site Database(s) **EPA ID Number**

Not reported

20

F S FARMTOWN (Continued) Abandoned Date:

Tank Number:

Pending Nov:

Tank Status:

U001145748

Tank Status: Currently in use

15000 Tank Capacity: Diesel Fuel Tank Substance: Last Used Date: Not reported **OSFM First Notify Date:** 4/9/2007 Red Tag Issue Date: Not reported Install Date: 11/8/2006 S005146 **Green Tag Decal:** Green Tag Issue Date: 7/20/2017 **Green Tag Expire Date:** 12/31/2019 Fee Due: \$0.00 Motor Fuel Permit Inspection Date: 7/20/2017 Motor Fuel Permit Expiration Date: 12/31/2019 MOTOR FUEL TYPE: SelfSrv

Not reported IEMA:

Equipment Type: Corrosion Prot - Piping Equipment: Other Aboveground Piping

Last Passing Date: N/A Test Expire Date: N/A Removed Date: Not reported Abandoned Date: Not reported

3 Tank Number:

Removed 2000 Tank Capacity: Tank Substance: Gasoline Last Used Date: Not reported **OSFM First Notify Date:** 5/6/1986 Red Tag Issue Date: Not reported Install Date: Not reported **Green Tag Decal:** S005146 **Green Tag Issue Date:** 7/20/2017 **Green Tag Expire Date:** 12/31/2019 Fee Due: \$0.00 Motor Fuel Permit Inspection Date: 7/20/2017 Motor Fuel Permit Expiration Date: 12/31/2019 MOTOR FUEL TYPE: SelfSrv Pending Nov:

IEMA: Not reported **Equipment Type:** Not reported Equipment: Not reported Last Passing Date: Not reported Test Expire Date: Not reported Removed Date: 12/7/1998 Abandoned Date: Not reported

Tank Number: 4

Tank Status: Removed Tank Capacity: 2000 Tank Substance: Kerosene

Direction Distance Elevation

Site Database(s) EPA ID Number

F S FARMTOWN (Continued)

U001145748

EDR ID Number

Last Used Date: Not reported 5/6/1986 OSFM First Notify Date: Red Tag Issue Date: Not reported Install Date: Not reported Green Tag Decal: S005146 **Green Tag Issue Date:** 7/20/2017 **Green Tag Expire Date:** 12/31/2019 Fee Due: \$0.00 Motor Fuel Permit Inspection Date: 7/20/2017 Motor Fuel Permit Expiration Date: 12/31/2019 MOTOR FUEL TYPE: SelfSrv Pending Nov: Ν

IEMA: Not reported Equipment Type: Not reported Equipment: Not reported Equipment: Not reported Last Passing Date: Not reported Test Expire Date: Not reported Removed Date: 12/7/1998 Abandoned Date: Not reported

Tank Number: 5

Tank Status: Removed Tank Capacity: 3000 Tank Substance: Gasoline Last Used Date: Not reported OSFM First Notify Date: 5/6/1986 Red Tag Issue Date: Not reported Install Date: 11/8/2006 **Green Tag Decal:** S005146 Green Tag Issue Date: 7/20/2017 **Green Tag Expire Date:** 12/31/2019 Fee Due: \$0.00 Motor Fuel Permit Inspection Date: 7/20/2017 Motor Fuel Permit Expiration Date: 12/31/2019 MOTOR FUEL TYPE: SelfSrv Pending Nov: Ν

IEMA: Not reported Equipment Type: Not reported Equipment: Not reported Equipment: Not reported Last Passing Date: Not reported Test Expire Date: Not reported Removed Date: 11/29/1988 Abandoned Date: Not reported

Tank Number: 6

Tank Status: Currently in use Tank Capacity: 10000 Tank Substance: Diesel Fuel Last Used Date: Not reported **OSFM First Notify Date:** 12/15/1998 Not reported Red Tag Issue Date: Install Date: 10/13/1998 **Green Tag Decal:** S005146 Green Tag Issue Date: 7/20/2017 **Green Tag Expire Date:** 12/31/2019

Direction Distance

EDR ID Number Elevation Site Database(s) **EPA ID Number**

F S FARMTOWN (Continued)

U001145748

Fee Due: \$0.00 Motor Fuel Permit Inspection Date: 7/20/2017 Motor Fuel Permit Expiration Date: 12/31/2019 MOTOR FUEL TYPE: SelfSrv Pending Nov:

IEMA: Not reported

Equipment Type: Corrosion Prot - Piping

Equipment: Sacrificial Anode Flex Connector spike anode

Last Passing Date: 5/10/2017 Test Expire Date: 5/10/2020 Removed Date: Not reported Abandoned Date: Not reported

Tank Number:

Tank Status: Currently in use

Tank Capacity: 10000 Tank Substance: Gasoline Last Used Date: Not reported OSFM First Notify Date: 12/15/1998 Red Tag Issue Date: Not reported Install Date: 10/13/1998 **Green Tag Decal:** S005146 **Green Tag Issue Date:** 7/20/2017 **Green Tag Expire Date:** 12/31/2019 Fee Due: \$0.00 Motor Fuel Permit Inspection Date: 7/20/2017 Motor Fuel Permit Expiration Date: 12/31/2019

MOTOR FUEL TYPE: SelfSrv Pending Nov: Ν IEMA: Not reported

Equipment Type: Corrosion Prot - Piping

Equipment: Sacrificial Anode Flex Connector spike anode

Last Passing Date: 5/10/2017 5/10/2020 Test Expire Date: Removed Date: Not reported Abandoned Date: Not reported

Tank Number:

Tank Status: Currently in use

Tank Capacity: 8000 Tank Substance: E-85

Last Used Date: Not reported 12/15/1998 **OSFM First Notify Date:** Red Tag Issue Date: Not reported Install Date: 10/13/1998 **Green Tag Decal:** S005146 Green Tag Issue Date: 7/20/2017 12/31/2019 **Green Tag Expire Date:** Fee Due: \$0.00

Motor Fuel Permit Inspection Date: 7/20/2017 Motor Fuel Permit Expiration Date: 12/31/2019 MOTOR FUEL TYPE: SelfSrv Pending Nov:

IEMA: Not reported

Equipment Type: Corrosion Prot - Piping

MAP FINDINGS Map ID Direction

Distance

EDR ID Number Elevation Site Database(s) **EPA ID Number**

F S FARMTOWN (Continued)

U001145748

Equipment: Sacrificial Anode Flex Connector spike anode

5/10/2017 Last Passing Date: Test Expire Date: 5/10/2020 Removed Date: Not reported Abandoned Date: Not reported

Tank Number:

Tank Status: Currently in use

Tank Capacity: 30000 Tank Substance: Gasoline Last Used Date: Not reported 4/9/2007 **OSFM First Notify Date:** Red Tag Issue Date: Not reported Install Date: 11/8/2006 **Green Tag Decal:** S005146 **Green Tag Issue Date:** 7/20/2017 **Green Tag Expire Date:** 12/31/2019 Fee Due: \$0.00 Motor Fuel Permit Inspection Date: 7/20/2017 Motor Fuel Permit Expiration Date: 12/31/2019

MOTOR FUEL TYPE: SelfSrv Pending Nov: Ν

IEMA: Not reported

Equipment Type: Corrosion Prot - Piping Equipment: Other Aboveground Piping

Last Passing Date: N/A Test Expire Date: N/A

Removed Date: Not reported Abandoned Date: Not reported

7 STONE CONTAINER CORP

U S HWY 150 S

< 1/8 **BLOOMINGTON, IL 61701**

1 ft.

FINDS:

Relative:

Lower Registry ID: 110007263727

Actual: 851 ft.

Environmental Interest/Information System

AFS (Aerometric Information Retrieval System (AIRS) Facility Subsystem) replaces the former Compliance Data System (CDS), the National Emission Data System (NEDS), and the Storage and Retrieval of Aerometric Data (SAROAD). AIRS is the national repository for information concerning airborne pollution in the United States. AFS is used to track emissions and compliance data from industrial plants. AFS data are utilized by states to prepare State Implementation Plans to comply with regulatory programs and by EPA as an input for the estimation of total national emissions. AFS is undergoing a major redesign to support facility operating permits required under Title V of the Clean Air Act.

ACES (Illinois - Agency Compliance And Enforcement System) is the Illinois EPA Project to facilitate the permitting operations

AIR EMISSIONS CLASSIFICATION UNKNOWN

FINDS

ECHO

1004481218

N/A

Direction Distance

EDR ID Number Elevation Site Database(s) **EPA ID Number**

STONE CONTAINER CORP (Continued)

1004481218

AIR MINOR

Click this hyperlink while viewing on your computer to access additional FINDS: detail in the EDR Site Report.

ECHO:

1004481218 Envid: Registry ID: 110007263727

DFR URL: http://echo.epa.gov/detailed-facility-report?fid=110007263727

EVERGREEN FS, INC. - FARMTOWN 150 Α8 AIRS S110152444 **1808 MORRISSEY DRIVE BOL** N/A TIER 2

< 1/8 **BLOOMINGTON, IL 61704**

1 ft.

Site 4 of 5 in cluster A

AIRS: Relative: Lower

2nd Address: Not reported Facility ID: Not reported Actual: Year: 2014 856 ft. Contact Name: Not reported Contact Title: Not reported Contact Telephone: Not reported Contact Fax:

Not reported Contact Ext: Not reported Contact Email: Not reported ID Number: 113804AAA Cease Operation Date: Not reported SIC Code: 5191

NAICS: Not reported Type Code: Not reported Not reported Latitude: Not reported Longitude:

Detail:

ID Number: 113804AAA Tons Per Year: CF4 Year: Not reported Pollutant Code: CF4

ID Number: 113804AAA Tons Per Year: COG Year: Not reported Pollutant Code: COG

ID Number: 113804AAA

0.170000000000000001 Tons Per Year:

Year: 2012 Pollutant Code: VOM

ID Number: 113804AAA

Tons Per Year: 0.1992899999999999

Year: 2009 Pollutant Code: VOM

ID Number: 113804AAA

Tons Per Year: 0.20927000000000001

Direction Distance

EDR ID Number Elevation Site Database(s) **EPA ID Number**

EVERGREEN FS, INC. - FARMTOWN 150 (Continued)

Year: 2008 Pollutant Code: VOM

ID Number: 113804AAA Tons Per Year: CF4 2014 Year: Pollutant Code: CF4

ID Number: 113804AAA Tons Per Year: COG 2014 Year: Pollutant Code: COG

ID Number: 113804AAA

0.21018400000000001 Tons Per Year:

Year: Not reported

Pollutant Code: VOM

ID Number: 113804AAA

0.21018400000000001 Tons Per Year:

Year: 2014 Pollutant Code: VOM

ID Number: 113804AAA

0.1799999999999999 Tons Per Year:

Year: 2011 VOM Pollutant Code:

113804AAA ID Number:

Tons Per Year: 0.17000000000000001

2010 Year: Pollutant Code: VOM

ID Number: 113804AAA

0.1992899999999999 Tons Per Year:

2009 Year: Pollutant Code: VOM

ID Number: 113804AAA

Tons Per Year: 0.20927000000000001

Year: 2008 Pollutant Code: VOM

2nd Address: Not reported Facility ID: Not reported Year: Not reported Contact Name: Not reported Not reported Contact Title: Contact Telephone: Not reported Contact Fax: Not reported Contact Ext: Not reported Not reported Contact Email: ID Number: 113804AAA Cease Operation Date: Not reported SIC Code: 5191 NAICS: Not reported

TC5321841.2s Page 32

S110152444

Direction Distance

EDR ID Number Elevation Site Database(s) **EPA ID Number**

EVERGREEN FS, INC. - FARMTOWN 150 (Continued)

S110152444

Type Code: Not reported Latitude: Not reported Longitude: Not reported

Detail:

ID Number: 113804AAA CF4 Tons Per Year: Not reported Year: Pollutant Code: CF4

ID Number: 113804AAA Tons Per Year: COG

Year: Not reported Pollutant Code: COG

ID Number: 113804AAA

Tons Per Year: 0.17000000000000001

Year: 2012 Pollutant Code: VOM

113804AAA ID Number:

Tons Per Year: 0.1992899999999999

Year: 2009 Pollutant Code: VOM

ID Number: 113804AAA

Tons Per Year: 0.20927000000000001

Year: 2008 Pollutant Code: VOM

ID Number: 113804AAA Tons Per Year: CF4 Year: 2014 Pollutant Code: CF4

ID Number: 113804AAA Tons Per Year: COG Year: 2014 Pollutant Code: COG

113804AAA ID Number:

0.21018400000000001 Tons Per Year:

Year: Not reported Pollutant Code: VOM

ID Number: 113804AAA

Tons Per Year: 0.21018400000000001

Year: 2014 Pollutant Code: VOM

ID Number: 113804AAA

Tons Per Year: 0.1799999999999999

Year: 2011 Pollutant Code: VOM

ID Number: 113804AAA

Tons Per Year: 0.17000000000000001

2010 Year:

Direction Distance

EDR ID Number Elevation Site Database(s) **EPA ID Number**

EVERGREEN FS, INC. - FARMTOWN 150 (Continued)

S110152444

VOM Pollutant Code:

ID Number: 113804AAA

Tons Per Year: 0.1992899999999999

Year: 2009 Pollutant Code: VOM

ID Number: 113804AAA

Tons Per Year: 0.20927000000000001

Year: 2008 Pollutant Code: VOM

BOL:

Site Id: 170000118101 Inv Num: 1130205409 Interest Name: Evergreen FS Inc

Interest Type: **BOL** Media Code: LAND

TIER 2:

2017 Year:

Corporate Name: Evergreen FS Inc. 40.4527 Latitude: -88.9665 Longitude:

Fire Dept: Bloomington Township Fire Protection District

LEPC: McLean Evergreen FS Inc. Owner: 3096632392 Owner Phone: Owner Street: 402 N Hershey Road

Owner City/State/ZipCode: Bloomington, IL 61702 Mailing Name: Evergreen FS, Inc. Mailing Street: 402 N Hershey Rd Mailing City/State/ZipCode: Bloomington, IL 61702 Chemical Name: AMMONIUM SULFATE (AMS)

CAS Number: 7783202 Chemical EHS: No Pure, Solid, **Chemical Contents:** Chemical Health Hazards: Not reported 10,000-24,999 Chemical Max Daily Amount(pounds): Chemical Avg Daily Amount(pounds): 5,000-9,999 Max Daily Range: Not reported

2017 Year:

Evergreen FS Inc. Corporate Name: Latitude: 40.4527 -88.9665 Longitude:

Fire Dept: Bloomington Township Fire Protection District

LEPC: McLean

Evergreen FS Inc. Owner: Owner Phone: 3096632392 402 N Hershey Road Owner Street: Owner City/State/ZipCode: Bloomington, IL 61702 Mailing Name: Evergreen FS, Inc. Mailing Street: 402 N Hershev Rd Mailing City/State/ZipCode: Bloomington, IL 61702

Direction Distance

Elevation Site Database(s) EPA ID Number

EVERGREEN FS, INC. - FARMTOWN 150 (Continued)

S110152444

EDR ID Number

Chemical Name: PREMIX ANTIFREEZE

CAS Number: N/A Chemical EHS: No

Chemical Contents: Mixture, Liquid, Chemical Health Hazards: Immediate, Chemical Max Daily Amount(pounds): 25,000-49,999 Chemical Avg Daily Amount(pounds): 10,000-24,999 Max Daily Range: Not reported

Year: 2017

Corporate Name: Evergreen FS Inc.

Latitude: 40.4527 Longitude: -88.9665

Fire Dept: Bloomington Township Fire Protection District

LEPC: McLean

Owner: Evergreen FS Inc.
Owner Phone: 3096632392

Owner Street:

Owner City/State/ZipCode:

Mailing Name:

Mailing Street:

Mailing City/State/ZipCode:

Mailing City/State/ZipCode:

Chemical Name:

402 N Hershey Rd

Bloomington, IL 61702

Bloomington, IL 61702

BloDIESEL B100

CAS Number: N/A
Chemical EHS: No

Chemical Contents: Mixture, Liquid,
Chemical Health Hazards: Immediate,
Chemical Max Daily Amount(pounds): 100,000-499,999
Chemical Avg Daily Amount(pounds): 100,000-499,999
Max Daily Range: Not reported

Year: 2017

Corporate Name: Evergreen FS Inc.

Latitude: 40.4527 Longitude: -88.9665

Fire Dept: Bloomington Township Fire Protection District

LEPC:McLeanOwner:Evergreen FS Inc.Owner Phone:3096632392Owner Street:402 N Hershey Road

Owner City/State/ZipCode:

Mailing Name:

Mailing Street:

Mailing City/State/ZipCode:

Mailing City/State/ZipCode:

Chemical Name:

Bloomington, IL 61702

Bloomington, IL 61702

Bloomington, IL 61702

DIESEL EXHAUST FLUID

CAS Number: N/A Chemical EHS: No

Chemical Contents: Mixture, Liquid, Immediate, Chemical Max Daily Amount(pounds): 10,000-24,999 Chemical Avg Daily Amount(pounds): 10,000-24,999 Max Daily Range: Not reported

Year: 2017

Corporate Name: Evergreen FS Inc.

Latitude: 40.4527 Longitude: -88.9665

Direction Distance

Elevation Site Database(s) EPA ID Number

EVERGREEN FS, INC. - FARMTOWN 150 (Continued)

S110152444

EDR ID Number

Fire Dept: Bloomington Township Fire Protection District

LEPC: McLean Evergreen FS Inc. Owner: Owner Phone: 3096632392 Owner Street: 402 N Hershey Road Owner City/State/ZipCode: Bloomington, IL 61702 Mailing Name: Evergreen FS, Inc. Mailing Street: 402 N Hershey Rd Mailing City/State/ZipCode: Bloomington, IL 61702

Chemical Name: DIESEL NO 1

CAS Number: N/A Chemical EHS: No

Chemical Contents: Mixture, Liquid,

Chemical Health Hazards: Fire, Immediate, Delayed,

Chemical Max Daily Amount(pounds): 100,000-499,999
Chemical Avg Daily Amount(pounds): 100,000-499,999
Max Daily Range: Not reported

Year: 2017

Corporate Name: Evergreen FS Inc.
Latitude: 40.4527
Longitude: -88.9665

Fire Dept: Bloomington Township Fire Protection District

LEPC: McLean

Owner: Evergreen FS Inc.
Owner Phone: 3096632392
Owner Street: 402 N Hershey Road
Owner City/State/ZipCode: Bloomington, IL 61702
Mailing Name: Evergreen FS, Inc.
Mailing Street: 402 N Hershey Rd
Mailing City/State/ZipCode: Bloomington, IL 61702

Chemical Name: ETHYL ALCOHOL (ETHANOL)

CAS Number: N/A
Chemical EHS: No

Chemical Contents: Mixture, Liquid,

Chemical Health Hazards: Fire, Immediate, Delayed,

Chemical Max Daily Amount(pounds): 100,000-499,999
Chemical Avg Daily Amount(pounds): 25,000-49,999
Max Daily Range: Not reported

Year: 2017

Corporate Name: Evergreen FS Inc.
Latitude: 40.4527
Longitude: -88.9665

Fire Dept: Bloomington Township Fire Protection District

LEPC: McLean
Owner: Evergreen FS Inc.

Owner Phone: 3096632392
Owner Street: 402 N Hershey Road
Owner City/State/ZipCode: Bloomington, IL 61702
Mailing Name: Evergreen FS, Inc.
Mailing Street: 402 N Hershey Rd
Mailing City/State/ZipCode: Bloomington, IL 61702
Chemical Name: FLEXSTAR GT3.5

CAS Number: N/A
Chemical EHS: No

Chemical Contents: Mixture, Liquid,

Direction Distance

Elevation Site Database(s) EPA ID Number

EVERGREEN FS, INC. - FARMTOWN 150 (Continued)

S110152444

EDR ID Number

Chemical Health Hazards: Not reported Chemical Max Daily Amount(pounds): 10,000-24,999 Chemical Avg Daily Amount(pounds): 1,000-4,999 Max Daily Range: Not reported

Year: 2017

Corporate Name: Evergreen FS Inc.

Latitude: 40.4527 Longitude: -88.9665

Fire Dept: Bloomington Township Fire Protection District

FS POWER FLUID

LEPC: McLean

Owner: Evergreen FS Inc.
Owner Phone: 3096632392
Owner Street: 402 N Hershey Road
Owner City/State/ZipCode: Bloomington, IL 61702
Mailing Name: Evergreen FS, Inc.
Mailing Street: 402 N Hershey Rd
Mailing City/State/ZipCode: Bloomington, IL 61702

CAS Number: N/A
Chemical EHS: No

Chemical Name:

Chemical Contents: Mixture, Liquid,
Chemical Health Hazards: Delayed,
Chemical Max Daily Amount(pounds): 50,000-74,999
Chemical Avg Daily Amount(pounds): 25,000-49,999
Max Daily Range: Not reported

Year: 2017

Corporate Name: Evergreen FS Inc.

Latitude: 40.4527 Longitude: -88.9665

Fire Dept: Bloomington Township Fire Protection District

LEPC: McLean
Owner: Evergreen FS Inc.
Owner Phone: 3096632392
Owner Street: 402 N Hershey Road
Owner City/State/ZipCode: Bloomington, IL 61702

Mailing Name: Evergreen FS, Inc.
Mailing Street: 402 N Hershey Rd
Mailing City/State/ZipCode: Bloomington, IL 61702
Chamical Name: FS SUPER LUBE GOL

Chemical Name: FS SUPER LUBE GOLD 15W40 OIL

CAS Number: N/A Chemical EHS: No

Chemical Contents: Mixture, Liquid,
Chemical Health Hazards: Delayed,
Chemical Max Daily Amount(pounds): 75,000-99,999
Chemical Avg Daily Amount(pounds): 25,000-49,999
Max Daily Range: Not reported

Year: 2017

Corporate Name: Evergreen FS Inc.

Latitude: 40.4527 Longitude: -88.9665

Fire Dept: Bloomington Township Fire Protection District

LEPC: McLean
Owner: Evergreen FS Inc.
Owner Phone: 3096632392

Direction Distance

Elevation Site Database(s) EPA ID Number

EVERGREEN FS, INC. - FARMTOWN 150 (Continued)

S110152444

EDR ID Number

Owner Street:

Owner City/State/ZipCode:

Mailing Name:

Mailing Street:

Mailing City/State/ZipCode:

Bloomington, IL 61702

Evergreen FS, Inc.

402 N Hershey Rd

Mailing City/State/ZipCode:

Bloomington, IL 61702

Chemical Name: FUSILADE DX

CAS Number: N/A Chemical EHS: No

Chemical Contents: Mixture, Liquid,
Chemical Health Hazards: Not reported
Chemical Max Daily Amount(pounds): 10,000-24,999
Chemical Avg Daily Amount(pounds): 5,000-9,999
Max Daily Range: Not reported

Year: 2017

Corporate Name: Evergreen FS Inc.
Latitude: 40.4527
Longitude: -88.9665

Fire Dept: Bloomington Township Fire Protection District

LEPC: McLean

Evergreen FS Inc. Owner: Owner Phone: 3096632392 402 N Hershev Road Owner Street: Owner City/State/ZipCode: Bloomington, IL 61702 Mailing Name: Evergreen FS, Inc. 402 N Hershey Rd Mailing Street: Mailing City/State/ZipCode: Bloomington, IL 61702 Chemical Name: **GASOLINE WITH ETHANOL**

CAS Number: N/A
Chemical EHS: No

Chemical Contents: Mixture, Liquid,
Chemical Health Hazards: Fire, Delayed,
Chemical Max Daily Amount(pounds): 100,000-499,999
Chemical Avg Daily Amount(pounds): 75,000-99,999
Max Daily Range: Not reported

Year: 2017

Corporate Name: Evergreen FS Inc.

Latitude: 40.4527 Longitude: -88.9665

Fire Dept: Bloomington Township Fire Protection District

LEPC: McLean

Owner: Evergreen FS Inc.
Owner Phone: 3096632392

Owner Street:

Owner City/State/ZipCode:

Mailing Name:

Mailing Street:

Mailing City/State/ZipCode:

Mailing City/State/ZipCode:

Chemical Name:

Mul N Hershey Rd

Bloomington, IL 61702

Bloomington, IL 61702

Chemical Name:

Ice Melt (Thaw Master)

CAS Number: N/A
Chemical EHS: No

Chemical Contents: Mixture, Solid,
Chemical Health Hazards: Immediate,
Chemical Max Daily Amount(pounds): 100,000-499,999
Chemical Avg Daily Amount(pounds): 10,000-24,999
Max Daily Range: Not reported

Direction Distance

Elevation Site Database(s) EPA ID Number

EVERGREEN FS, INC. - FARMTOWN 150 (Continued)

S110152444

EDR ID Number

Year: 2017

Corporate Name: Evergreen FS Inc.

Latitude: 40.4527 Longitude: -88.9665

Fire Dept: Bloomington Township Fire Protection District

LEPC: McLean

Owner: Evergreen FS Inc. 3096632392 Owner Phone: Owner Street: 402 N Hershey Road Owner City/State/ZipCode: Bloomington, IL 61702 Mailing Name: Evergreen FS, Inc. Mailing Street: 402 N Hershey Rd Mailing City/State/ZipCode: Bloomington, IL 61702 Chemical Name: KEROSENE K 1

CAS Number: N/A
Chemical EHS: No

Chemical Contents: Mixture, Liquid,

Chemical Health Hazards: Fire, Immediate, Delayed,

Chemical Max Daily Amount(pounds): 100,000-499,999
Chemical Avg Daily Amount(pounds): 25,000-49,999
Max Daily Range: Not reported

Year: 2017

Corporate Name: Evergreen FS Inc.
Latitude: 40.4527
Longitude: -88.9665

Fire Dept: Bloomington Township Fire Protection District

LEPC: McLean

Owner: Evergreen FS Inc.

Owner Phone: 3096632392

Owner Street: 402 N Hershey Road

Owner City/State/ZipCode: Bloomington, IL 61702

Mailing Name: Evergreen FS, Inc.
Mailing Street: 402 N Hershey Rd
Mailing City/State/ZipCode: Bloomington, IL 61702

Chemical Name: N-SERVE 24 NITROGEN STABILIZER

CAS Number: N/A
Chemical EHS: No

Chemical Contents: Mixture, Liquid,

Chemical Health Hazards: Fire, Immediate, Delayed,

Chemical Max Daily Amount(pounds): 50,000-74,999
Chemical Avg Daily Amount(pounds): 25,000-49,999
Max Daily Range: Not reported

Year: 2017

Corporate Name: Evergreen FS Inc.
Latitude: 40.4527
Longitude: -88.9665

Fire Dept: Bloomington Township Fire Protection District

LEPC: McLean

Owner: Evergreen FS Inc.
Owner Phone: 3096632392
Owner Street: 402 N Hershey Road
Owner City/State/ZipCode: Bloomington, IL 61702
Mailing Name: Evergreen FS, Inc.
Mailing Street: 402 N Hershey Rd
Mailing City/State/ZipCode: Bloomington, IL 61702

Direction Distance

Elevation Site Database(s) EPA ID Number

EVERGREEN FS, INC. - FARMTOWN 150 (Continued)

S110152444

EDR ID Number

Chemical Name: NO 2 DIESEL FUEL

CAS Number: N/A Chemical EHS: No

Chemical Contents: Mixture, Liquid,

Chemical Health Hazards: Fire, Immediate, Delayed,
Chemical Max Daily Amount(pounds): 1,000,000-9,999,999
Chemical Avg Daily Amount(pounds): 500,000-999,999
Max Daily Range: Not reported

Year: 2017

Corporate Name: Evergreen FS Inc.

Latitude: 40.4527 Longitude: -88.9665

Fire Dept: Bloomington Township Fire Protection District

LEPC: McLean
Owner: Evergreen FS Inc.

Owner Phone: 3096632392
Owner Street: 402 N Hershey Road
Owner City/State/ZipCode: Bloomington, IL 61702

Mailing Name: Evergreen FS, Inc.
Mailing Street: 402 N Hershey Rd
Mailing City/State/ZipCode: Bloomington, IL 61702

Chemical Name: ANTIFREEZE

CAS Number: N/A
Chemical EHS: No

Chemical Contents: Mixture, Liquid, Chemical Health Hazards: Immediate, Chemical Max Daily Amount(pounds): 25,000-49,999 Chemical Avg Daily Amount(pounds): 10,000-24,999 Max Daily Range: Not reported

Year: 2016

Corporate Name: Evergreen FS, Inc. - Farmtown 150

Latitude: 40.4527 Longitude: -88.9665

Fire Dept: Bloomington Township Fire Protection District

LEPC: McLean
Owner: Kendall Miller
Owner Phone: 3096632392

Owner Street: Evergreen FS PO 1367
Owner City/State/ZipCode: Bloomington, IL 61702
Mailing Name: Evergreen FS, Inc.
Mailing Street: PO Box 1367

Mailing City/State/ZipCode: Bloomington, IL 61702 Chemical Name: ANTIFREEZE

Chemical Name: ANTII
CAS Number: N/A
Chemical EHS: No

Chemical Contents: Mixture, Liquid, Chemical Health Hazards: Immediate, Chemical Max Daily Amount(pounds): 25,000-49,999 Chemical Avg Daily Amount(pounds): 10,000-24,999 Max Daily Range: Not reported

Year: 2016

Corporate Name: Evergreen FS, Inc. - Farmtown 150

Latitude: 40.4527 Longitude: -88.9665

Direction Distance

Elevation Site Database(s) EPA ID Number

EVERGREEN FS, INC. - FARMTOWN 150 (Continued)

S110152444

EDR ID Number

Fire Dept: Bloomington Township Fire Protection District

LEPC: McLean
Owner: Kendall Miller
Owner Phone: 3096632392

Owner Street: Evergreen FS PO 1367
Owner City/State/ZipCode: Bloomington, IL 61702
Mailing Name: Evergreen FS, Inc.
Mailing Street: PO Box 1367

Mailing City/State/ZipCode: Bloomington, IL 61702

Chemical Name: SPECTRA LUBE RED GREASE

CAS Number: N/A Chemical EHS: No

Chemical Contents: Mixture, Liquid,
Chemical Health Hazards: Fire, Immediate,
Chemical Max Daily Amount(pounds): 10,000-24,999
Chemical Avg Daily Amount(pounds): 5,000-9,999
Max Daily Range: Not reported

Year: 2016

Corporate Name: Evergreen FS, Inc. - Farmtown 150

Latitude: 40.4527 Longitude: -88.9665

Fire Dept: Bloomington Township Fire Protection District

LEPC: McLean
Owner: Kendall Miller
Owner Phone: 3096632392

Owner Street: Evergreen FS PO 1367
Owner City/State/ZipCode: Bloomington, IL 61702
Mailing Name: Evergreen FS, Inc.
Mailing Street: PO Box 1367

Mailing City/State/ZipCode: Bloomington, IL 61702
Chemical Name: DIESEL EXHAUST FLUID

CAS Number: N/A Chemical EHS: No

Chemical Contents: Mixture, Liquid, Chemical Health Hazards: Immediate, Chemical Max Daily Amount(pounds): 10,000-24,999 Chemical Avg Daily Amount(pounds): 10,000-24,999 Max Daily Range: Not reported

Year: 2016

Corporate Name: Evergreen FS, Inc. - Farmtown 150

Latitude: 40.4527 Longitude: -88.9665

Fire Dept: Bloomington Township Fire Protection District

LEPC: McLean
Owner: Kendall Miller
Owner Phone: 3096632392

Owner Street: Evergreen FS PO 1367
Owner City/State/ZipCode: Bloomington, IL 61702
Mailing Name: Evergreen FS, Inc.
Mailing Street: PO Box 1367
Mailing City/State/ZipCode: Bloomington, IL 61702

Chemical Name: DIESEL NO 1
CAS Number: N/A
Chemical EHS: No

Chemical Contents: Mixture, Liquid,

Direction Distance

Elevation Site Database(s) EPA ID Number

EVERGREEN FS, INC. - FARMTOWN 150 (Continued)

S110152444

EDR ID Number

Chemical Health Hazards: Fire, Immediate, Delayed,

Chemical Max Daily Amount(pounds): 100,000-499,999
Chemical Avg Daily Amount(pounds): 100,000-499,999
Max Daily Range: Not reported

Year: 2016

Corporate Name: Evergreen FS, Inc. - Farmtown 150

Latitude: 40.4527 Longitude: -88.9665

Fire Dept: Bloomington Township Fire Protection District

LEPC: McLean
Owner: Kendall Miller
Owner Phone: 3096632392

Owner Street: Evergreen FS PO 1367
Owner City/State/ZipCode: Bloomington, IL 61702
Mailing Name: Evergreen FS, Inc.
Mailing Street: PO Box 1367

Mailing City/State/ZipCode: Bloomington, IL 61702

Chemical Name: ETHYL ALCOHOL (ETHANOL)

CAS Number: N/A
Chemical EHS: No

Chemical Contents: Mixture, Liquid,

Chemical Health Hazards: Fire, Immediate, Delayed,

Chemical Max Daily Amount(pounds): 75,000-99,999
Chemical Avg Daily Amount(pounds): 25,000-49,999
Max Daily Range: Not reported

Year: 2016

Corporate Name: Evergreen FS, Inc. - Farmtown 150

Latitude: 40.4527 Longitude: -88.9665

Fire Dept: Bloomington Township Fire Protection District

LEPC: McLean
Owner: Kendall Miller
Owner Phone: 3096632392

Owner Street: Evergreen FS PO 1367
Owner City/State/ZipCode: Bloomington, IL 61702
Mailing Name: Evergreen FS, Inc.
Mailing Street: PO Box 1367
Mailing City/State/ZipCode: Bloomington, IL 61702

Mailing City/State/ZipCode: Bloomington, IL Chemical Name: FORCE 3G

CAS Number: N/A
Chemical EHS: No

Chemical Contents: Mixture, Solid,
Chemical Health Hazards: Immediate, Delayed,
Chemical Max Daily Amount(pounds): 10,000-24,999
Chemical Avg Daily Amount(pounds): 5,000-9,999
Max Daily Range: Not reported

Year: 2016

Corporate Name: Evergreen FS, Inc. - Farmtown 150

Latitude: 40.4527 Longitude: -88.9665

Fire Dept: Bloomington Township Fire Protection District

LEPC: McLean
Owner: Kendall Miller
Owner Phone: 3096632392

Direction Distance

Elevation Site Database(s) EPA ID Number

EVERGREEN FS, INC. - FARMTOWN 150 (Continued)

S110152444

EDR ID Number

Owner Street: Evergreen FS PO 1367
Owner City/State/ZipCode: Bloomington, IL 61702
Mailing Name: Evergreen FS, Inc.
Mailing Street: PO Box 1367
Mailing City/State/ZipCode: Bloomington, IL 61702
Chemical Name: FS POWER FLUID

CAS Number: N/A
Chemical EHS: No

Chemical Contents: Mixture, Liquid, Chemical Health Hazards: Delayed, Chemical Max Daily Amount(pounds): 50,000-74,999 Chemical Avg Daily Amount(pounds): 25,000-49,999 Max Daily Range: Not reported

Year: 2016

Corporate Name: Evergreen FS, Inc. - Farmtown 150

Latitude: 40.4527 Longitude: -88.9665

Fire Dept: Bloomington Township Fire Protection District

LEPC: McLean
Owner: Kendall Miller
Owner Phone: 3096632392

Owner Street: Evergreen FS PO 1367
Owner City/State/ZipCode: Bloomington, IL 61702
Mailing Name: Evergreen FS, Inc.
Mailing Street: PO Box 1367
Mailing City/State/ZipCode: Bloomington, IL 61702

Chemical Name: FS SUPER LUBE GOLD 15W40 OIL

CACALITICAL NAME: F5 SUPER LUBE GOLI

CAS Number: N/A Chemical EHS: No

Chemical Contents: Mixture, Liquid,
Chemical Health Hazards: Delayed,
Chemical Max Daily Amount(pounds): 75,000-99,999
Chemical Avg Daily Amount(pounds): 25,000-49,999
Max Daily Range: Not reported

Year: 2016

Corporate Name: Evergreen FS, Inc. - Farmtown 150

Latitude: 40.4527 Longitude: -88.9665

Fire Dept: Bloomington Township Fire Protection District

LEPC: McLean
Owner: Kendall Miller
Owner Phone: 3096632392
Owner Street: Evergreen FS PO 1367

Owner City/State/ZipCode:

Mailing Name:

Mailing Street:

Mailing City/State/ZipCode:

Mailing City/State/ZipCode:

Chemical Name:

Bloomington, IL 61702

PO Box 1367

Bloomington, IL 61702

GASOLINE WITH ETHANOL

CAS Number: N/A Chemical EHS: No

Chemical Contents: Mixture, Liquid,
Chemical Health Hazards: Fire, Delayed,
Chemical Max Daily Amount(pounds): 100,000-499,999
Chemical Avg Daily Amount(pounds): 75,000-99,999
Max Daily Range: Not reported

Direction Distance

Elevation Site Database(s) EPA ID Number

EVERGREEN FS, INC. - FARMTOWN 150 (Continued)

S110152444

EDR ID Number

Year: 2016

Corporate Name: Evergreen FS, Inc. - Farmtown 150

Latitude: 40.4527 Longitude: -88.9665

Fire Dept: Bloomington Township Fire Protection District

LEPC: McLean
Owner: Kendall Miller
Owner Phone: 3096632392

Owner Street: Evergreen FS PO 1367
Owner City/State/ZipCode: Bloomington, IL 61702
Mailing Name: Evergreen FS, Inc.
Mailing Street: PO Box 1367
Mailing City/State/ZipCode: Bloomington, IL 61702

Chemical Name: GRAMOXONE SL 2.0

CAS Number: N/A Chemical EHS: No

Chemical Contents: Mixture, Liquid,
Chemical Health Hazards: Immediate, Delayed,

Chemical Max Daily Amount(pounds): 0-99
Chemical Avg Daily Amount(pounds): 0-99
Max Daily Range: Not reported

Year: 2016

Corporate Name: Evergreen FS, Inc. - Farmtown 150

Latitude: 40.4527 Longitude: -88.9665

Fire Dept: Bloomington Township Fire Protection District

LEPC: McLean
Owner: Kendall Miller
Owner Phone: 3096632392

Owner Street: Evergreen FS PO 1367
Owner City/State/ZipCode: Bloomington, IL 61702
Mailing Name: Evergreen FS, Inc.
Mailing Street: PO Box 1367
Mailing City/State/ZipCode: Bloomington, IL 61702

Chemical Name: KEROSENE K 1
CAS Number: N/A
Chemical EHS: No

Chemical Contents: Mixture, Liquid,

Chemical Health Hazards: Fire, Immediate, Delayed,

Chemical Max Daily Amount(pounds): 10,000-24,999
Chemical Avg Daily Amount(pounds): 5,000-9,999
Max Daily Range: Not reported

Year: 2016

Corporate Name: Evergreen FS, Inc. - Farmtown 150

Latitude: 40.4527 Longitude: -88.9665

Fire Dept: Bloomington Township Fire Protection District

LEPC:McLeanOwner:Kendall MillerOwner Phone:3096632392

Owner Street: Evergreen FS PO 1367
Owner City/State/ZipCode: Bloomington, IL 61702
Mailing Name: Evergreen FS, Inc.
Mailing Street: PO Box 1367

Mailing City/State/ZipCode: Bloomington, IL 61702

Direction Distance

Elevation Site Database(s) EPA ID Number

EVERGREEN FS, INC. - FARMTOWN 150 (Continued)

S110152444

EDR ID Number

Chemical Name: N-SERVE 24 NITROGEN STABILIZER

CAS Number: N/A
Chemical EHS: No

Chemical Contents: Mixture, Liquid,

Chemical Health Hazards: Fire, Immediate, Delayed,

Chemical Max Daily Amount(pounds): 50,000-74,999
Chemical Avg Daily Amount(pounds): 25,000-49,999
Max Daily Range: Not reported

Year: 2016

Corporate Name: Evergreen FS, Inc. - Farmtown 150

Latitude: 40.4527 Longitude: -88.9665

Fire Dept: Bloomington Township Fire Protection District

LEPC:McLeanOwner:Kendall MillerOwner Phone:3096632392

Owner Street: Evergreen FS PO 1367
Owner City/State/ZipCode: Bloomington, IL 61702
Mailing Name: Evergreen FS, Inc.
Mailing Street: PO Box 1367

Mailing City/State/ZipCode: Bloomington, IL 61702 Chemical Name: NO 2 DIESEL FUEL

CAS Number: N/A
Chemical EHS: No

Chemical Contents: Mixture, Liquid,

Chemical Health Hazards: Fire, Immediate, Delayed,
Chemical Max Daily Amount(pounds): 1,000,000-9,999,999
Chemical Avg Daily Amount(pounds): 500,000-999,999
Max Daily Range: Not reported

Year: 2016

Corporate Name: Evergreen FS, Inc. - Farmtown 150

Latitude: 40.4527 Longitude: -88.9665

Fire Dept: Bloomington Township Fire Protection District

LEPC: McLean
Owner: Kendall Miller
Owner Phone: 3096632392

Owner Street: Evergreen FS PO 1367
Owner City/State/ZipCode: Bloomington, IL 61702
Mailing Name: Evergreen FS, Inc.
Mailing Street: PO Box 1367

Mailing City/State/ZipCode: Bloomington, IL 61702 Chemical Name: PREMIX ANTIFREEZE

CAS Number: N/A
Chemical EHS: No

Chemical Contents: Mixture, Liquid, Immediate, Chemical Max Daily Amount(pounds): 25,000-49,999 Chemical Avg Daily Amount(pounds): 10,000-24,999 Max Daily Range: Not reported

Year: 2016

Corporate Name: Evergreen FS, Inc. - Farmtown 150

Latitude: 40.4527 Longitude: -88.9665

Direction Distance

Elevation Site Database(s) EPA ID Number

EVERGREEN FS, INC. - FARMTOWN 150 (Continued)

S110152444

EDR ID Number

Fire Dept: Bloomington Township Fire Protection District

LEPC: McLean
Owner: Kendall Miller
Owner Phone: 3096632392

Owner Street: Evergreen FS PO 1367
Owner City/State/ZipCode: Bloomington, IL 61702
Mailing Name: Evergreen FS, Inc.
Mailing Street: PO Box 1367
Mailing City/State/ZipCode: Placetime IL 64700

Mailing City/State/ZipCode: Bloomington, IL 61702 Chemical Name: BIODIESEL B100

CAS Number: N/A Chemical EHS: No

Chemical Contents: Mixture, Liquid,
Chemical Health Hazards: Immediate,
Chemical Max Daily Amount(pounds): 100,000-499,999
Chemical Avg Daily Amount(pounds): 100,000-499,999
Max Daily Range: Not reported

Year: 2015

Corporate Name: Evergreen FS, Inc. - Farmtown 150

Latitude: 40.4527 Longitude: -88.9665

Fire Dept: Bloomington Township Fire Protection District

LEPC: McLean

Owner: Evergreen FS Inc.
Owner Phone: 3096632392
Owner Street: 402 N Hershey Road
Owner City/State/ZipCode: Bloomington, IL 61702
Mailing Name: Evergreen FS, Inc.
Mailing Street: PO Box 1367

Mailing City/State/ZipCode: Bloomington, IL 61702 Chemical Name: AMMONIUM SULFATE

CAS Number: N/A
Chemical EHS: No
Chemical Contents: Pure, Solid,
Chemical Health Hazards: Immediate,
Chemical Max Daily Amount(pounds): 10,000-24,999
Chemical Avg Daily Amount(pounds): 5,000-9,999
Max Daily Range: Not reported

Year: 2015

Corporate Name: Evergreen FS, Inc. - Farmtown 150

Latitude: 40.4527 Longitude: -88.9665

Fire Dept: Bloomington Township Fire Protection District LEPC: McLean

LEPC: McLean
Owner: Evergreen FS Inc.
Owner Phone: 3096632392
Owner Street: 402 N Hershey Road
Owner City/State/ZipCode: Bloomington, IL 61702
Mailing Name: Evergreen FS, Inc.
Mailing Street: PO Box 1367

Mailing City/State/ZipCode: Bloomington, IL 61702
Chemical Name: WINDSHIELD WASHER FLUID

CAS Number: N/A
Chemical EHS: No

Chemical Contents: Mixture, Liquid,

Direction Distance

Elevation Site Database(s) EPA ID Number

EVERGREEN FS, INC. - FARMTOWN 150 (Continued)

S110152444

EDR ID Number

Chemical Health Hazards: Fire, Immediate, Delayed,

Chemical Max Daily Amount(pounds): 10,000-24,999
Chemical Avg Daily Amount(pounds): 5,000-9,999
Max Daily Range: Not reported

Year: 2015

Corporate Name: Evergreen FS, Inc. - Farmtown 150

Latitude: 40.4527 Longitude: -88.9665

Fire Dept: Bloomington Township Fire Protection District

LEPC: McLean

Owner: Evergreen FS Inc.
Owner Phone: 3096632392
Owner Street: 402 N Hershey Road
Owner City/State/ZipCode: Bloomington, IL 61702
Mailing Name: Evergreen FS, Inc.
Mailing Street: PO Box 1367

Mailing City/State/ZipCode: Bloomington, IL 61702
Chemical Name: DIESEL EXHAUST FLUID

CAS Number: N/A
Chemical EHS: No

Chemical Contents: Mixture, Liquid,
Chemical Health Hazards: Immediate,
Chemical Max Daily Amount(pounds): 100,000-499,999
Chemical Avg Daily Amount(pounds): 75,000-99,999
Max Daily Range: Not reported

Year: 2015

Corporate Name: Evergreen FS, Inc. - Farmtown 150

Latitude: 40.4527 Longitude: -88.9665

Fire Dept: Bloomington Township Fire Protection District

LEPC: McLean Owner: Evergreen FS Inc. 3096632392 Owner Phone: 402 N Hershey Road Owner Street: Owner City/State/ZipCode: Bloomington, IL 61702 Mailing Name: Evergreen FS, Inc. Mailing Street: PO Box 1367 Bloomington, IL 61702 Mailing City/State/ZipCode:

Chemical Name: DIESEL NO 1

CAS Number: N/A

CAS Number: N/A
Chemical EHS: No

Chemical Contents: Mixture, Liquid,

Chemical Health Hazards: Fire, Immediate, Delayed,

Chemical Max Daily Amount(pounds): 100,000-499,999
Chemical Avg Daily Amount(pounds): 100,000-499,999
Max Daily Range: 100,000-499,999
Not reported

Year: 2015

Corporate Name: Evergreen FS, Inc. - Farmtown 150

Latitude: 40.4527 Longitude: -88.9665

Fire Dept: Bloomington Township Fire Protection District

LEPC: McLean
Owner: Evergreen FS Inc.
Owner Phone: 3096632392

MAP FINDINGS Map ID

Direction Distance

Elevation Site Database(s) **EPA ID Number**

EVERGREEN FS, INC. - FARMTOWN 150 (Continued)

S110152444

EDR ID Number

Owner Street: 402 N Hershey Road Bloomington, IL 61702 Owner City/State/ZipCode: Mailing Name: Evergreen FS, Inc. Mailing Street: PO Box 1367 Mailing City/State/ZipCode: Bloomington, IL 61702

Chemical Name: ETHYL ALCOHOL (ETHANOL)

CAS Number: N/A Chemical EHS: No

Chemical Contents: Mixture, Liquid,

Chemical Health Hazards: Fire, Immediate, Delayed,

25,000-49,999 Chemical Max Daily Amount(pounds): Chemical Avg Daily Amount(pounds): 10,000-24,999 Max Daily Range: Not reported

Year:

Corporate Name: Evergreen FS, Inc. - Farmtown 150

Latitude: 40.4527 -88.9665 Longitude:

Fire Dept: Bloomington Township Fire Protection District

LEPC: McLean

Evergreen FS Inc. Owner: Owner Phone: 3096632392 402 N Hershev Road Owner Street: Owner City/State/ZipCode: Bloomington, IL 61702 Mailing Name: Evergreen FS, Inc. Mailing Street: PO Box 1367

Mailing City/State/ZipCode: Bloomington, IL 61702

Chemical Name: FORCE 3G CAS Number: N/A Chemical EHS: No

Chemical Contents: Mixture, Solid, Chemical Health Hazards: Immediate, Delayed, Chemical Max Daily Amount(pounds): 10,000-24,999 Chemical Avg Daily Amount(pounds): 5,000-9,999 Not reported Max Daily Range:

Year:

Corporate Name: Evergreen FS, Inc. - Farmtown 150

Latitude: 40.4527 Longitude: -88.9665

Fire Dept: Bloomington Township Fire Protection District

LEPC: McLean

Owner: Evergreen FS Inc. 3096632392 Owner Phone:

Owner Street: 402 N Hershey Road Owner City/State/ZipCode: Bloomington, IL 61702 Mailing Name: Evergreen FS, Inc. Mailing Street: PO Box 1367 Mailing City/State/ZipCode: Bloomington, IL 61702 Chemical Name: **FS POWER FLUID**

CAS Number: N/A Chemical EHS: No

Chemical Contents: Mixture, Liquid, Chemical Health Hazards: Delayed, Chemical Max Daily Amount(pounds): 25,000-49,999 Chemical Avg Daily Amount(pounds): 10.000-24.999 Max Daily Range: Not reported

Direction Distance

Elevation Site Database(s) EPA ID Number

EVERGREEN FS, INC. - FARMTOWN 150 (Continued)

S110152444

EDR ID Number

Year: 2015

Corporate Name: Evergreen FS, Inc. - Farmtown 150

Latitude: 40.4527 Longitude: -88.9665

Fire Dept: Bloomington Township Fire Protection District

LEPC: McLean

Owner: Evergreen FS Inc.
Owner Phone: 3096632392
Owner Street: 402 N Hershey Road
Owner City/State/ZipCode: Bloomington, IL 61702
Mailing Name: Evergreen FS, Inc.
Mailing Street: PO Box 1367
Mailing City/State/ZipCode: Bloomington, IL 61702

Chemical Name: FS SUPER LUBE GOLD 15W40 OIL

CAS Number: N/A Chemical EHS: No

Chemical Contents: Mixture, Liquid,
Chemical Health Hazards: Delayed,
Chemical Max Daily Amount(pounds): 75,000-99,999
Chemical Avg Daily Amount(pounds): 25,000-49,999
Max Daily Range: Not reported

Year: 2015

Corporate Name: Evergreen FS, Inc. - Farmtown 150

Latitude: 40.4527 Longitude: -88.9665

Fire Dept: Bloomington Township Fire Protection District

LEPC: McLean
Owner: Evergreen FS Inc.
Owner Phone: 3096632392
Owner Street: 402 N Hershey Road
Owner City/State/ZipCode: Bloomington, IL 61702
Mailing Name: Evergreen FS, Inc.

Mailing Street: PO Box 1367
Mailing City/State/ZipCode: Bloomington, IL 61702
Chemical Name: GASOLINE WITH ETHANOL

CAS Number: N/A
Chemical EHS: No

Chemical Contents: Mixture, Liquid,
Chemical Health Hazards: Fire, Delayed,
Chemical Max Daily Amount(pounds): 100,000-499,999
Chemical Avg Daily Amount(pounds): 75,000-99,999
Max Daily Range: Not reported

Year: 2015

Corporate Name: Evergreen FS, Inc. - Farmtown 150

Latitude: 40.4527 Longitude: -88.9665

Fire Dept: Bloomington Township Fire Protection District

LEPC: McLean

Owner: Evergreen FS Inc.

Owner Phone: 3096632392

Owner Street: 402 N Hershey Road

Owner City/State/ZipCode: Bloomington, IL 61702
Mailing Name: Evergreen FS, Inc.
Mailing Street: PO Box 1367

Mailing City/State/ZipCode: Bloomington, IL 61702

Direction Distance

Elevation Site Database(s) EPA ID Number

EVERGREEN FS, INC. - FARMTOWN 150 (Continued)

S110152444

EDR ID Number

Chemical Name: Gramoxone Inteon
CAS Number: 1910425
Chemical EHS: Yes
Chemical Contents: Pure, Liquid,
Chemical Health Hazards: Immediate, Delayed,

Chemical Max Daily Amount(pounds): 0-99
Chemical Avg Daily Amount(pounds): 0-99
Max Daily Range: Not reported

Year: 2015

Corporate Name: Evergreen FS, Inc. - Farmtown 150

Latitude: 40.4527 Longitude: -88.9665

Fire Dept: Bloomington Township Fire Protection District

LEPC:McLeanOwner:Evergreen FS Inc.Owner Phone:3096632392

Owner Street: 402 N Hershey Road
Owner City/State/ZipCode: Bloomington, IL 61702
Mailing Name: Evergreen FS, Inc.
Mailing Street: PO Box 1367

Mailing City/State/ZipCode: Bloomington, IL 61702 Chemical Name: KEROSENE K 1

CAS Number: N/A
Chemical EHS: No

Chemical Contents: Mixture, Liquid,

Chemical Health Hazards: Fire, Immediate, Delayed,

Chemical Max Daily Amount(pounds): 100,000-499,999
Chemical Avg Daily Amount(pounds): 50,000-74,999
Max Daily Range: Not reported

Year: 2015

Corporate Name: Evergreen FS, Inc. - Farmtown 150

Latitude: 40.4527 Longitude: -88.9665

Fire Dept: Bloomington Township Fire Protection District

LEPC: McLean
Owner: Evergreen FS Inc.
Owner Phone: 3096632392
Owner Street: 402 N Hershey Road
Owner City/State/ZipCode: Bloomington, IL 61702
Mailing Name: Evergreen FS, Inc.
Mailing Street: PO Box 1367

Mailing City/State/ZipCode: Bloomington, IL 61702

Chemical Name: N-SERVE 24 NITROGEN STABILIZER

CAS Number: N/A
Chemical EHS: No
Chemical Contents: Mixture, Liquid,

Chemical Health Hazards: Fire, Immediate, Delayed,

Chemical Max Daily Amount(pounds): 50,000-74,999
Chemical Avg Daily Amount(pounds): 25,000-49,999
Max Daily Range: Not reported

Year: 2015

Corporate Name: Evergreen FS, Inc. - Farmtown 150

Latitude: 40.4527 Longitude: -88.9665

Direction Distance

Elevation Site Database(s) EPA ID Number

EVERGREEN FS, INC. - FARMTOWN 150 (Continued)

S110152444

EDR ID Number

Fire Dept: Bloomington Township Fire Protection District

LEPC: McLean
Owner: Evergreen FS Inc.
Owner Phone: 3096632392
Owner Street: 402 N Hershey Road
Owner City/State/ZipCode: Bloomington, IL 61702
Mailing Name: Evergreen FS, Inc.
Mailing Street: PO Box 1367

Mailing City/State/ZipCode: Bloomington, IL 61702 Chemical Name: NO 2 DIESEL FUEL

CAS Number: N/A
Chemical EHS: No

Chemical Contents: Mixture, Liquid,

Chemical Health Hazards: Fire, Immediate, Delayed,
Chemical Max Daily Amount(pounds): 1,000,000-9,999,999
Chemical Avg Daily Amount(pounds): 500,000-999,999
Max Daily Range: Not reported

Year: 2015

Corporate Name: Evergreen FS, Inc. - Farmtown 150

Latitude: 40.4527 Longitude: -88.9665

Fire Dept: Bloomington Township Fire Protection District

LEPC: McLean

Owner: Evergreen FS Inc.
Owner Phone: 3096632392
Owner Street: 402 N Hershey Road
Owner City/State/ZipCode: Bloomington, IL 61702
Mailing Name: Evergreen FS, Inc.
Mailing Street: PO Box 1367

Mailing City/State/ZipCode: Bloomington, IL 61702 Chemical Name: PREMIX ANTIFREEZE

CAS Number: N/A Chemical EHS: No

Chemical Contents: Mixture, Liquid, Chemical Health Hazards: Immediate, Chemical Max Daily Amount(pounds): 50,000-74,999 Chemical Avg Daily Amount(pounds): 25,000-49,999 Max Daily Range: Not reported

Year: 2015

Corporate Name: Evergreen FS, Inc. - Farmtown 150

Latitude: 40.4527 Longitude: -88.9665

Fire Dept: Bloomington Township Fire Protection District

LEPC: McLean
Owner: Evergreen FS Inc.
Owner Phone: 3096632392
Owner Street: 402 N Hershey Road
Owner City/State/ZipCode: Bloomington, IL 61702
Mailing Name: Evergreen FS, Inc.

Mailing Street: PO Box 1367
Mailing City/State/ZipCode: Bloomington, IL 61702

Chemical Name: RADAR LV
CAS Number: N/A
Chemical EHS: No

Chemical Contents: Mixture, Liquid,

Direction Distance

Elevation Site Database(s) EPA ID Number

EVERGREEN FS, INC. - FARMTOWN 150 (Continued)

S110152444

EDR ID Number

Chemical Health Hazards: Fire, Immediate, Delayed,

Chemical Max Daily Amount(pounds): 10,000-24,999
Chemical Avg Daily Amount(pounds): 5,000-9,999
Max Daily Range: Not reported

Year: 2015

Corporate Name: Evergreen FS, Inc. - Farmtown 150

Latitude: 40.4527 Longitude: -88.9665

Fire Dept: Bloomington Township Fire Protection District

LEPC: McLean

Owner: Evergreen FS Inc.
Owner Phone: 3096632392
Owner Street: 402 N Hershey Road
Owner City/State/ZipCode: Bloomington, IL 61702
Mailing Name: Evergreen FS, Inc.
Mailing Street: PO Box 1367

Mailing City/State/ZipCode: Bloomington, IL 61702

Chemical Name: UNBRANDED CONVENTIONAL GASOLINE

CAS Number: N/A
Chemical EHS: No

Chemical Contents: Mixture, Liquid,

Chemical Health Hazards: Fire, Immediate, Delayed,

Chemical Max Daily Amount(pounds): 100,000-499,999
Chemical Avg Daily Amount(pounds): 75,000-99,999
Max Daily Range: Not reported

Year: 2015

Corporate Name: Evergreen FS, Inc. - Farmtown 150

Latitude: 40.4527 Longitude: -88.9665

Fire Dept: Bloomington Township Fire Protection District

LEPC: McLean

Owner: Evergreen FS Inc.

Owner Phone: 3096632392

Owner Street: 402 N Hershey Road

Owner City/State/ZipCode: Bloomington, IL 61702

Mailing Name: Evergreen FS, Inc.

Mailing Street: PO Box 1367

Mailing City/State/ZipCode: Bloomington, IL 61702 Chemical Name: COBRA HERBICIDE

CAS Number: N/A Chemical EHS: No

Chemical Contents: Mixture, Liquid,

Chemical Health Hazards: Fire, Immediate, Delayed,

Chemical Max Daily Amount(pounds): 10,000-24,999
Chemical Avg Daily Amount(pounds): 5,000-9,999
Max Daily Range: Not reported

Year: 2014

Corporate Name: Evergreen FS, Inc.

Latitude: 40.4544
Longitude: -88.9681
Fire Dept: Not reported
LEPC: McLean
Owner: Kendall Miller
Owner Phone: 3096632392

Direction Distance

Elevation Site Database(s) EPA ID Number

EVERGREEN FS, INC. - FARMTOWN 150 (Continued)

S110152444

EDR ID Number

Owner Street: Evergreen FS PO 1367
Owner City/State/ZipCode: Bloomington, IL 61702
Mailing Name: Evergreen FS, Inc.
Mailing Street: PO Box 1367
Mailing City/State/ZipCode: Bloomington, IL 61702
Chemical Name: HELOSATE PLUS

CAS Number: N/A
Chemical EHS: No
Chemical Contents: Mixture
Chemical Health Hazards: Liquid
Chemical Max Daily Amount(pounds): Not reported
Chemical Avg Daily Amount(pounds): Immediate
Max Daily Range: Not reported

Year: 2014

Corporate Name: Evergreen FS, Inc.

Latitude: 40.4544
Longitude: -88.9681
Fire Dept: Not reported
LEPC: McLean
Owner: Kendall Miller
Owner Phone: 3096632392

Owner Street: Evergreen FS PO 1367
Owner City/State/ZipCode: Bloomington, IL 61702
Mailing Name: Evergreen FS, Inc.
Mailing Street: PO Box 1367

Mailing City/State/ZipCode: Bloomington, IL 61702

Chemical Name: Ice Melt CAS Number: N/A Chemical EHS: Yes **Chemical Contents:** Mixture Chemical Health Hazards: Solid Chemical Max Daily Amount(pounds): Not reported Chemical Avg Daily Amount(pounds): **Immediate** Max Daily Range: Not reported

Year: 2014

Corporate Name: Evergreen FS, Inc.

Latitude: 40.4544
Longitude: -88.9681
Fire Dept: Not reported
LEPC: McLean
Owner: Kendall Miller
Owner Phone: 3096632392

Owner Street: Evergreen FS PO 1367
Owner City/State/ZipCode: Bloomington, IL 61702
Mailing Name: Evergreen FS, Inc.
Mailing Street: PO Box 1367
Mailing City/State/ZipCode: Bloomington, IL 61702

Chemical Name: INSTINCT NITROGEN STABILIZER

CAS Number: N/A
Chemical EHS: No
Chemical Contents: Mixture
Chemical Health Hazards: Liquid
Chemical Max Daily Amount(pounds): Not reported
Chemical Avg Daily Amount(pounds): Immediate
Max Daily Range: Not reported

MAP FINDINGS Map ID Direction

Distance Elevation

Site Database(s) **EPA ID Number**

EVERGREEN FS, INC. - FARMTOWN 150 (Continued)

S110152444

EDR ID Number

Year: 2014

Corporate Name: Evergreen FS, Inc.

Latitude: 40.4544 Longitude: -88.9681 Fire Dept: Not reported LEPC: McLean Owner: Kendall Miller Owner Phone: 3096632392

Owner Street: Evergreen FS PO 1367 Owner City/State/ZipCode: Bloomington, IL 61702 Mailing Name: Evergreen FS, Inc. Mailing Street: PO Box 1367

Mailing City/State/ZipCode: Bloomington, IL 61702

Chemical Name: RADAR LV CAS Number: N/A Chemical EHS: No **Chemical Contents:** Mixture Chemical Health Hazards: Liquid Chemical Max Daily Amount(pounds): Not reported

Chemical Avg Daily Amount(pounds): Fire

Max Daily Range: Not reported

2014 Year:

Corporate Name: Evergreen FS, Inc.

40.4544 Latitude: -88.9681 Longitude: Fire Dept: Not reported LEPC: McLean Owner: Kendall Miller Owner Phone: 3096632392

Owner Street: Evergreen FS PO 1367 Bloomington, IL 61702 Owner City/State/ZipCode: Mailing Name: Evergreen FS, Inc. Mailing Street: PO Box 1367

Mailing City/State/ZipCode: Bloomington, IL 61702

Chemical Name: RADAR LV CAS Number: N/A Chemical EHS: Yes **Chemical Contents:** Mixture Chemical Health Hazards: Liquid Chemical Max Daily Amount(pounds): Not reported

Chemical Avg Daily Amount(pounds): Fire

Max Daily Range: Not reported

2014 Year:

Evergreen FS, Inc. Corporate Name:

Latitude: 40.4544 -88.9681 Longitude: Fire Dept: Not reported LEPC: McLean Owner: Kendall Miller Owner Phone: 3096632392

Evergreen FS PO 1367 Owner Street: Owner City/State/ZipCode: Bloomington, IL 61702 Mailing Name: Evergreen FS, Inc. Mailing Street: PO Box 1367

Mailing City/State/ZipCode: Bloomington, IL 61702

Direction Distance

Elevation Site Database(s) EPA ID Number

EVERGREEN FS, INC. - FARMTOWN 150 (Continued)

S110152444

EDR ID Number

Chemical Name: 18-0-6 Fertilizer

CAS Number: N/A
Chemical EHS: No
Chemical Contents: Mixture
Chemical Health Hazards: Solid
Chemical Max Daily Amount(pounds): Not reported
Chemical Avg Daily Amount(pounds): Immediate
Max Daily Range: Not reported

Year: 2014

Corporate Name: Evergreen FS, Inc.

 Latitude:
 40.4544

 Longitude:
 -88.9681

 Fire Dept:
 Not reported

 LEPC:
 McLean

 Owner:
 Kendall Miller

 Owner Phone:
 3096632392

Owner Street: Evergreen FS PO 1367
Owner City/State/ZipCode: Bloomington, IL 61702
Mailing Name: Evergreen FS, Inc.
Mailing Street: PO Box 1367

Mailing City/State/ZipCode: Bloomington, IL 61702

Chemical Name: COUNTER 15G LOCK 'N LOAD/SMARTBOX

CAS Number: N/A
Chemical EHS: No
Chemical Contents: Mixture
Chemical Health Hazards: Solid
Chemical Max Daily Amount(pounds): Not reported
Chemical Avg Daily Amount(pounds): Immediate
Max Daily Range: Not reported

Year: 2014

Corporate Name: Evergreen FS, Inc.

Latitude: 40.4544
Longitude: -88.9681
Fire Dept: Not reported
LEPC: McLean
Owner: Kendall Miller
Owner Phone: 3096632392

Owner Street: Evergreen FS PO 1367
Owner City/State/ZipCode: Bloomington, IL 61702
Mailing Name: Evergreen FS, Inc.
Mailing Street: PO Box 1367

Mailing City/State/ZipCode: Bloomington, IL 61702

Chemical Name: COUNTER 15G LOCK 'N LOAD/SMARTBOX

CAS Number: N/A
Chemical EHS: Yes
Chemical Contents: Mixture
Chemical Health Hazards: Solid
Chemical Max Daily Amount(pounds): Not reported
Chemical Avg Daily Amount(pounds): Immediate
Max Daily Range: Not reported

Year: 2014

Corporate Name: Evergreen FS, Inc.

Latitude: 40.4544 Longitude: -88.9681

Direction Distance

Elevation Site Database(s) EPA ID Number

EVERGREEN FS, INC. - FARMTOWN 150 (Continued)

S110152444

EDR ID Number

Fire Dept: Not reported LEPC: McLean Owner: Kendall Miller Owner Phone: 3096632392

Owner Street: Evergreen FS PO 1367
Owner City/State/ZipCode: Bloomington, IL 61702
Mailing Name: Evergreen FS, Inc.
Mailing Street: PO Box 1367

Mailing City/State/ZipCode: Bloomington, IL 61702 Chemical Name: FS POWER FLUID

CAS Number: N/A
Chemical EHS: No
Chemical Contents: Mixture
Chemical Health Hazards: Liquid
Chemical Max Daily Amount(pounds): Not reported
Chemical Avg Daily Amount(pounds): Delayed
Max Daily Range: Not reported

Year: 2014

Corporate Name: Evergreen FS, Inc.

 Latitude:
 40.4544

 Longitude:
 -88.9681

 Fire Dept:
 Not reported

 LEPC:
 McLean

 Owner:
 Kendall Miller

 Owner Phone:
 3096632392

Owner Street: Evergreen FS PO 1367
Owner City/State/ZipCode: Bloomington, IL 61702
Mailing Name: Evergreen FS, Inc.
Mailing Street: PO Box 1367
Mailing City/State/ZipCode: Bloomington, IL 61702

Chemical Name: ROUNDUP POWER MAX HERBICIDE

CAS Number: N/A
Chemical EHS: No
Chemical Contents: Mixture
Chemical Health Hazards: Liquid
Chemical Max Daily Amount(pounds): Not reported
Chemical Avg Daily Amount(pounds): Immediate
Max Daily Range: Not reported

Year: 2014

Corporate Name: Evergreen FS, Inc.

Latitude: 40.4544
Longitude: -88.9681
Fire Dept: Not reported
LEPC: McLean
Owner: Kendall Miller
Owner Phone: 3096632392

Owner Street: Evergreen FS PO 1367
Owner City/State/ZipCode: Bloomington, IL 61702
Mailing Name: Evergreen FS, Inc.
Mailing Street: PO Box 1367

Mailing City/State/ZipCode: Bloomington, IL 61702
Chemical Name: ROUNDUP POWER MAX HERBICIDE

CAS Number: N/A
Chemical EHS: Yes
Chemical Contents: Mixture

Direction Distance Elevation

evation Site Database(s) EPA ID Number

EVERGREEN FS, INC. - FARMTOWN 150 (Continued)

S110152444

EDR ID Number

Chemical Health Hazards: Liquid
Chemical Max Daily Amount(pounds): Not reported
Chemical Avg Daily Amount(pounds): Immediate
Max Daily Range: Not reported

Year: 2014

Corporate Name: Evergreen FS, Inc.

Latitude: 40.4544
Longitude: -88.9681
Fire Dept: Not reported
LEPC: McLean
Owner: Kendall Miller
Owner Phone: 3096632392

Owner Street: Evergreen FS PO 1367
Owner City/State/ZipCode: Bloomington, IL 61702
Mailing Name: Evergreen FS, Inc.
Mailing Street: PO Box 1367

Mailing City/State/ZipCode: Bloomington, IL 61702 Chemical Name: SURE FLO IV ULS

CAS Number: N/A
Chemical EHS: No
Chemical Contents: Mixture
Chemical Health Hazards: Liquid

Chemical Max Daily Amount(pounds): Not reported

Chemical Avg Daily Amount(pounds): Fire

Max Daily Range: Not reported

Year: 2014

Corporate Name: Evergreen FS, Inc. Latitude: 40.4544

 Latitude:
 40.4544

 Longitude:
 -88.9681

 Fire Dept:
 Not reported

 LEPC:
 McLean

 Owner:
 Kendall Miller

 Owner Phone:
 3096632392

Owner Street: Evergreen FS PO 1367
Owner City/State/ZipCode: Bloomington, IL 61702
Mailing Name: Evergreen FS, Inc.
Mailing Street: PO Box 1367

Mailing City/State/ZipCode: Bloomington, IL 61702
Chemical Name: AZTEC 2.1% GRANULAR

CAS Number: N/A
Chemical EHS: Yes
Chemical Contents: Mixture
Chemical Health Hazards: Solid
Chemical Max Daily Amount(pounds): Not reported
Chemical Avg Daily Amount(pounds): Immediate
Max Daily Range: Not reported

Year: 2014

Corporate Name: Evergreen FS, Inc.

Latitude: 40,4544
Longitude: -88,9681
Fire Dept: Not reported
LEPC: McLean
Owner: Kendall Miller
Owner Phone: 3096632392

Direction Distance Elevation

evation Site Database(s) EPA ID Number

EVERGREEN FS, INC. - FARMTOWN 150 (Continued)

S110152444

EDR ID Number

Owner Street: Evergreen FS PO 1367
Owner City/State/ZipCode: Bloomington, IL 61702
Mailing Name: Evergreen FS, Inc.
Mailing Street: PO Box 1367
Mailing City/State/ZipCode: Bloomington, IL 61702

Mailing City/State/ZipCode: Bloomington, IL 61702 Chemical Name: AZTEC 4.67% GRANULAR

CAS Number: N/A
Chemical EHS: Yes
Chemical Contents: Mixture
Chemical Health Hazards: Solid
Chemical Max Daily Amount(pounds): Not reported
Chemical Avg Daily Amount(pounds): Immediate
Max Daily Range: Not reported

Year: 2014

Corporate Name: Evergreen FS, Inc.

Latitude: 40.4544
Longitude: -88.9681
Fire Dept: Not reported
LEPC: McLean
Owner: Kendall Miller
Owner Phone: 3096632392

Owner Street: Evergreen FS PO 1367
Owner City/State/ZipCode: Bloomington, IL 61702
Mailing Name: Evergreen FS, Inc.
Mailing Street: PO Box 1367

Mailing City/State/ZipCode: Bloomington, IL 61702

Chemical Name: FORCE 3G CAS Number: N/A Chemical EHS: Yes **Chemical Contents:** Mixture Chemical Health Hazards: Solid Chemical Max Daily Amount(pounds): Not reported Chemical Avg Daily Amount(pounds): **Immediate** Max Daily Range: Not reported

Year: 2014

Corporate Name: Evergreen FS, Inc.

Latitude: 40.4544
Longitude: -88.9681
Fire Dept: Not reported
LEPC: McLean
Owner: Kendall Miller
Owner Phone: 3096632392

Owner Street: Evergreen FS PO 1367
Owner City/State/ZipCode: Bloomington, IL 61702
Mailing Name: Evergreen FS, Inc.
Mailing Street: PO Box 1367
Mailing City/State/ZipCode: Bloomington, IL 61702
Chemical Name: HELOSATE PLUS

CAS Number: N/A
Chemical EHS: No
Chemical Contents: Mixture
Chemical Health Hazards: Liquid
Chemical Max Daily Amount(pounds): Not reported
Chemical Avg Daily Amount(pounds): Immediate
Max Daily Range: Not reported

MAP FINDINGS Map ID Direction

Distance

Year:

Elevation Site Database(s) **EPA ID Number**

EVERGREEN FS, INC. - FARMTOWN 150 (Continued)

2014

Corporate Name: Evergreen FS, Inc.

40.4544 Latitude: Longitude: -88.9681 Fire Dept: Not reported LEPC: McLean Kendall Miller Owner: Owner Phone: 3096632392

Owner Street: Evergreen FS PO 1367 Owner City/State/ZipCode: Bloomington, IL 61702 Mailing Name: Evergreen FS, Inc. Mailing Street: PO Box 1367

Mailing City/State/ZipCode: Bloomington, IL 61702

Chemical Name: **KEROSENE** CAS Number: 8008206 Chemical EHS: No **Chemical Contents:** Mixture Chemical Health Hazards: Liquid Chemical Max Daily Amount(pounds): Not reported

Chemical Avg Daily Amount(pounds): Fire

Max Daily Range: Not reported

2014 Year:

Corporate Name: Evergreen FS, Inc.

40.4544 Latitude: -88.9681 Longitude: Fire Dept: Not reported LEPC: McLean Owner: Kendall Miller Owner Phone: 3096632392

Owner Street: Evergreen FS PO 1367 Bloomington, IL 61702 Owner City/State/ZipCode: Mailing Name: Evergreen FS, Inc. Mailing Street: PO Box 1367

Mailing City/State/ZipCode: Bloomington, IL 61702 Chemical Name: NO 2 DIESEL FUEL

CAS Number: N/A Chemical EHS: Yes **Chemical Contents:** Mixture Chemical Health Hazards: Liquid Chemical Max Daily Amount(pounds): Not reported

Chemical Avg Daily Amount(pounds): Fire

Max Daily Range: Not reported

2014 Year:

Evergreen FS, Inc. Corporate Name:

Latitude: 40.4544 -88.9681 Longitude: Fire Dept: Not reported LEPC: McLean Owner: Kendall Miller Owner Phone: 3096632392

Evergreen FS PO 1367 Owner Street: Owner City/State/ZipCode: Bloomington, IL 61702 Mailing Name: Evergreen FS, Inc. Mailing Street: PO Box 1367

Mailing City/State/ZipCode: Bloomington, IL 61702 **EDR ID Number**

S110152444

Direction Distance

Elevation Site Database(s) EPA ID Number

EVERGREEN FS, INC. - FARMTOWN 150 (Continued)

S110152444

EDR ID Number

Chemical Name: PENNCAP-M INSECTICIDE

CAS Number: N/A
Chemical EHS: No
Chemical Contents: Mixture
Chemical Health Hazards: Liquid
Chemical Max Daily Amount(pounds): Not reported
Chemical Avg Daily Amount(pounds): Immediate
Max Daily Range: Not reported

Year: 2014

Corporate Name: Evergreen FS, Inc.

 Latitude:
 40.4544

 Longitude:
 -88.9681

 Fire Dept:
 Not reported

 LEPC:
 McLean

 Owner:
 Kendall Miller

 Owner Phone:
 3096632392

Owner Street: Evergreen FS PO 1367
Owner City/State/ZipCode: Bloomington, IL 61702
Mailing Name: Evergreen FS, Inc.
Mailing Street: PO Box 1367

Mailing City/State/ZipCode: Bloomington, IL 61702

Chemical Name: WINDSHIELD WASHER FLUID

CAS Number: N/A
Chemical EHS: No
Chemical Contents: Mixture
Chemical Health Hazards: Liquid
Chemical Max Daily Amount(pounds): Not reported

Chemical Avg Daily Amount(pounds): Fire

Max Daily Range: Not reported

Year: 2014

Corporate Name: Evergreen FS, Inc.

Latitude: 40.4544
Longitude: -88.9681
Fire Dept: Not reported
LEPC: McLean
Owner: Kendall Miller
Owner Phone: 3096632392

Owner Street: Evergreen FS PO 1367
Owner City/State/ZipCode: Bloomington, IL 61702
Mailing Name: Evergreen FS, Inc.
Mailing Street: PO Box 1367

Mailing City/State/ZipCode: Bloomington, IL 61702 Chemical Name: AMMONIUM SULFATE

CAS Number: 7783202
Chemical EHS: No
Chemical Contents: Pure
Chemical Health Hazards: Mixture
Chemical Max Daily Amount(pounds): Solid
Chemical Avg Daily Amount(pounds): Liquid
Max Daily Range: Not reported

Year: 2014

Corporate Name: Evergreen FS, Inc.

Latitude: 40.4544 Longitude: -88.9681

MAP FINDINGS Map ID

Direction Distance

Elevation Site Database(s) **EPA ID Number**

EVERGREEN FS, INC. - FARMTOWN 150 (Continued)

S110152444

EDR ID Number

Fire Dept: Not reported LEPC: McLean Kendall Miller Owner: Owner Phone: 3096632392

Owner Street: Evergreen FS PO 1367 Owner City/State/ZipCode: Bloomington, IL 61702 Mailing Name: Evergreen FS, Inc. Mailing Street: PO Box 1367

Mailing City/State/ZipCode: Bloomington, IL 61702 Chemical Name: ETHYL ALCOHOL (ETHANOL)

64175 CAS Number: Chemical EHS: No **Chemical Contents:** Mixture Chemical Health Hazards: Liquid Chemical Max Daily Amount(pounds): Not reported Chemical Avg Daily Amount(pounds): Fire

Max Daily Range: Not reported

Year: 2014

Corporate Name: Evergreen FS, Inc.

40.4544 Latitude: Longitude: -88.9681 Fire Dept: Not reported LEPC: McLean Owner: Kendall Miller 3096632392 Owner Phone:

Owner Street: Evergreen FS PO 1367 Owner City/State/ZipCode: Bloomington, IL 61702 Mailing Name: Evergreen FS, Inc. PO Box 1367 Mailing Street:

Mailing City/State/ZipCode: Bloomington, IL 61702 Chemical Name: NO 2 DIESEL FUEL

CAS Number: N/A Chemical EHS: No **Chemical Contents:** Mixture Chemical Health Hazards: Liquid Chemical Max Daily Amount(pounds): Not reported Chemical Avg Daily Amount(pounds): Fire

Not reported Max Daily Range:

Year: 2014

Corporate Name: Evergreen FS, Inc.

Latitude: 40.4544 -88.9681 Longitude: Fire Dept: Not reported LEPC: McLean Owner: Kendall Miller Owner Phone: 3096632392

Owner Street: Evergreen FS PO 1367 Owner City/State/ZipCode: Bloomington, IL 61702 Evergreen FS, Inc. Mailing Name: Mailing Street: PO Box 1367 Mailing City/State/ZipCode: Bloomington, IL 61702 Chemical Name: SURE FLO IV ULS

CAS Number: N/A Chemical EHS: Yes **Chemical Contents:** Mixture Map ID MAP FINDINGS
Direction

Distance Elevation

Site Database(s) EPA ID Number

EVERGREEN FS, INC. - FARMTOWN 150 (Continued)

S110152444

EDR ID Number

Chemical Health Hazards: Liquid
Chemical Max Daily Amount(pounds): Not reported
Chemical Avg Daily Amount(pounds): Fire

Max Daily Range: Not reported

Year: 2014

Corporate Name: Evergreen FS, Inc.

Latitude: 40.4544
Longitude: -88.9681
Fire Dept: Not reported
LEPC: McLean
Owner: Kendall Miller
Owner Phone: 3096632392

Owner Street: Evergreen FS PO 1367
Owner City/State/ZipCode: Bloomington, IL 61702
Mailing Name: Evergreen FS, Inc.
Mailing Street: PO Box 1367

Mailing City/State/ZipCode: Bloomington, IL 61702 Chemical Name: 18-0-6 Fertilizer

CAS Number: N/A
Chemical EHS: Yes
Chemical Contents: Mixture
Chemical Health Hazards: Solid
Chemical Max Daily Amount(pounds): Not reported
Chemical Avg Daily Amount(pounds): Immediate
Max Daily Range: Not reported

Year: 2014

Corporate Name: Evergreen FS, Inc.

Latitude: 40.4544
Longitude: -88.9681
Fire Dept: Not reported
LEPC: McLean
Owner: Kendall Miller
Owner Phone: 3096632392

Owner Street: Evergreen FS PO 1367
Owner City/State/ZipCode: Bloomington, IL 61702
Mailing Name: Evergreen FS, Inc.
Mailing Street: PO Box 1367

Mailing City/State/ZipCode: Bloomington, IL 61702 Chemical Name: GRAMOXONE SL 2.0

CAS Number: N/A
Chemical EHS: Yes
Chemical Contents: Mixture
Chemical Health Hazards: Liquid
Chemical Max Daily Amount(pounds): Not reported
Chemical Avg Daily Amount(pounds): Immediate
Max Daily Range: Not reported

Year: 2014

Corporate Name: Evergreen FS, Inc.

Latitude: 40.4544
Longitude: -88.9681
Fire Dept: Not reported
LEPC: McLean
Owner: Kendall Miller
Owner Phone: 3096632392

MAP FINDINGS Map ID

Direction Distance

Elevation Site Database(s) **EPA ID Number**

EVERGREEN FS, INC. - FARMTOWN 150 (Continued)

S110152444

EDR ID Number

Owner Street: Evergreen FS PO 1367 Owner City/State/ZipCode: Bloomington, IL 61702 Mailing Name: Evergreen FS, Inc. Mailing Street: PO Box 1367 Mailing City/State/ZipCode:

Bloomington, IL 61702 Chemical Name: N-SERVE 24 NITROGEN STABILIZER

CAS Number: N/A Chemical EHS: Yes **Chemical Contents:** Mixture Chemical Health Hazards: Liquid Chemical Max Daily Amount(pounds): Not reported Chemical Avg Daily Amount(pounds): Fire

Max Daily Range: Not reported

Year: 2014

Corporate Name: Evergreen FS, Inc.

Latitude: 40.4544 -88.9681 Longitude: Fire Dept: Not reported LEPC: McLean Owner: Kendall Miller Owner Phone: 3096632392

Owner Street: Evergreen FS PO 1367 Owner City/State/ZipCode: Bloomington, IL 61702 Mailing Name: Evergreen FS, Inc. Mailing Street: PO Box 1367 Mailing City/State/ZipCode: Bloomington, IL 61702

Chemical Name: SURE FLO IV ULS

CAS Number: N/A Chemical EHS: Yes **Chemical Contents:** Mixture Chemical Health Hazards: Liquid Chemical Max Daily Amount(pounds): Not reported Chemical Avg Daily Amount(pounds): Fire

Max Daily Range: Not reported

2014 Year:

Corporate Name: Evergreen FS, Inc.

40.4544 Latitude: -88.9681 Longitude: Fire Dept: Not reported LEPC: McLean Owner: Kendall Miller Owner Phone: 3096632392

Evergreen FS PO 1367 Owner Street: Owner City/State/ZipCode: Bloomington, IL 61702 Mailing Name: Evergreen FS, Inc. Mailing Street: PO Box 1367 Mailing City/State/ZipCode: Bloomington, IL 61702

Chemical Name: UNBRANDED CONVENTIONAL GASOLINE

CAS Number: N/A Chemical EHS: Yes **Chemical Contents:** Mixture Chemical Health Hazards: Liquid Chemical Max Daily Amount(pounds): Not reported

Chemical Avg Daily Amount(pounds): Fire

Max Daily Range: Not reported

Direction Distance

Elevation Site Database(s) EPA ID Number

EVERGREEN FS, INC. - FARMTOWN 150 (Continued)

S110152444

EDR ID Number

Year: 2014

Corporate Name: Evergreen FS, Inc.

Latitude: 40.4544
Longitude: -88.9681
Fire Dept: Not reported
LEPC: McLean
Owner: Kendall Miller
Owner Phone: 3096632392

Owner Street: Evergreen FS PO 1367
Owner City/State/ZipCode: Bloomington, IL 61702
Mailing Name: Evergreen FS, Inc.
Mailing Street: PO Box 1367

Mailing City/State/ZipCode: Bloomington, IL 61702
Chemical Name: AZTEC 4.67% GRANULAR

CAS Number: N/A
Chemical EHS: No
Chemical Contents: Mixture
Chemical Health Hazards: Solid
Chemical Max Daily Amount(pounds): Not reported
Chemical Avg Daily Amount(pounds): Immediate
Max Daily Range: Not reported

Year: 2014

Corporate Name: Evergreen FS, Inc.

Latitude: 40.4544
Longitude: -88.9681
Fire Dept: Not reported
LEPC: McLean
Owner: Kendall Miller
Owner Phone: 3096632392

Owner Street: Evergreen FS PO 1367
Owner City/State/ZipCode: Bloomington, IL 61702
Mailing Name: Evergreen FS, Inc.
Mailing Street: PO Box 1367

Mailing City/State/ZipCode: Bloomington, IL 61702

Chemical Name: FORCE 3G CAS Number: N/A Chemical EHS: No **Chemical Contents:** Mixture Chemical Health Hazards: Solid Chemical Max Daily Amount(pounds): Not reported Chemical Avg Daily Amount(pounds): **Immediate** Max Daily Range: Not reported

Year: 2014

Corporate Name: Evergreen FS, Inc.

Latitude: 40.4544
Longitude: -88.9681
Fire Dept: Not reported
LEPC: McLean
Owner: Kendall Miller
Owner Phone: 3096632392

Owner Street: Evergreen FS PO 1367
Owner City/State/ZipCode: Bloomington, IL 61702
Mailing Name: Evergreen FS, Inc.
Mailing Street: PO Box 1367

Mailing City/State/ZipCode: Bloomington, IL 61702

Map ID MAP FINDINGS
Direction

Distance Elevation Site EDR ID Number

Database(s) EPA ID Number

EVERGREEN FS, INC. - FARMTOWN 150 (Continued)

Chemical Name:

GRAMOXONE SL 2.0

S110152444

CAS Number: N/A
Chemical EHS: No
Chemical Contents: Mixture
Chemical Health Hazards: Liquid
Chemical Max Daily Amount(pounds): Not reported
Chemical Avg Daily Amount(pounds): Immediate
Max Daily Range: Not reported

Year: 2014

Corporate Name: Evergreen FS, Inc.

 Latitude:
 40.4544

 Longitude:
 -88.9681

 Fire Dept:
 Not reported

 LEPC:
 McLean

 Owner:
 Kendall Miller

 Owner Phone:
 3096632392

Owner Street: Evergreen FS PO 1367
Owner City/State/ZipCode: Bloomington, IL 61702
Mailing Name: Evergreen FS, Inc.
Mailing Street: PO Box 1367

Mailing City/State/ZipCode: Bloomington, IL 61702 Chemical Name: HELOSATE PLUS

CAS Number: N/A
Chemical EHS: Yes
Chemical Contents: Mixture
Chemical Health Hazards: Liquid
Chemical Max Daily Amount(pounds): Not reported
Chemical Avg Daily Amount(pounds): Immediate
Max Daily Range: Not reported

Year: 2014

Corporate Name: Evergreen FS, Inc.

 Latitude:
 40.4544

 Longitude:
 -88.9681

 Fire Dept:
 Not reported

 LEPC:
 McLean

 Owner:
 Kendall Miller

 Owner Phone:
 3096632392

Owner Street: Evergreen FS PO 1367
Owner City/State/ZipCode: Bloomington, IL 61702
Mailing Name: Evergreen FS, Inc.
Mailing Street: PO Box 1367

Mailing City/State/ZipCode: Bloomington, IL 61702

Chemical Name: KEROSENE CAS Number: 8008206 Chemical EHS: No **Chemical Contents:** Mixture Chemical Health Hazards: Liquid Chemical Max Daily Amount(pounds): Not reported Chemical Avg Daily Amount(pounds): Fire Max Daily Range: Not reported

Year: 2014

Corporate Name: Evergreen FS, Inc.

Latitude: 40.4544 Longitude: -88.9681

Direction Distance

Elevation Site Database(s) EPA ID Number

EVERGREEN FS, INC. - FARMTOWN 150 (Continued)

S110152444

EDR ID Number

Fire Dept: Not reported LEPC: McLean Owner: Kendall Miller Owner Phone: 3096632392

Owner Street: Evergreen FS PO 1367
Owner City/State/ZipCode: Bloomington, IL 61702
Mailing Name: Evergreen FS, Inc.
Mailing Street: PO Box 1367

Mailing City/State/ZipCode: Bloomington, IL 61702

Chemical Name: N-SERVE 24 NITROGEN STABILIZER

CAS Number: N/A
Chemical EHS: No
Chemical Contents: Mixture
Chemical Health Hazards: Liquid
Chemical Max Daily Amount(pounds): Not reported
Chemical Avg Daily Amount(pounds): Fire

Max Daily Range: Not reported

Year: 2014

Corporate Name: Evergreen FS, Inc.

Latitude: 40.4544
Longitude: -88.9681
Fire Dept: Not reported
LEPC: McLean
Owner: Kendall Miller
Owner Phone: 3096632392

Owner Street: Evergreen FS PO 1367
Owner City/State/ZipCode: Bloomington, IL 61702
Mailing Name: Evergreen FS, Inc.
Mailing Street: PO Box 1367

Mailing City/State/ZipCode: Bloomington, IL 61702
Chemical Name: PENNCAP-M INSECTICIDE

CAS Number: N/A
Chemical EHS: Yes
Chemical Contents: Mixture
Chemical Health Hazards: Liquid
Chemical Max Daily Amount(pounds): Not reported
Chemical Avg Daily Amount(pounds): Immediate
Max Daily Range: Not reported

Year: 2014

Corporate Name: Evergreen FS, Inc.

Latitude: 40.4544
Longitude: -88.9681
Fire Dept: Not reported
LEPC: McLean
Owner: Kendall Miller
Owner Phone: 3096632392

Owner Street: Evergreen FS PO 1367
Owner City/State/ZipCode: Bloomington, IL 61702
Mailing Name: Evergreen FS, Inc.
Mailing Street: PO Box 1367
Mailing City/State/ZipCode: Bloomington, IL 61702
Chemical Name: SURE FLO IV ULS

CAS Number: N/A
Chemical EHS: No
Chemical Contents: Mixture

Direction Distance

Elevation Site Database(s) EPA ID Number

EVERGREEN FS, INC. - FARMTOWN 150 (Continued)

S110152444

EDR ID Number

Chemical Health Hazards: Liquid
Chemical Max Daily Amount(pounds): Not reported
Chemical Avg Daily Amount(pounds): Fire

Max Daily Range: Not reported

Year: 2014

Corporate Name: Evergreen FS, Inc.

 Latitude:
 40.4544

 Longitude:
 -88.9681

 Fire Dept:
 Not reported

 LEPC:
 McLean

 Owner:
 Kendall Miller

 Owner Phone:
 3096632392

Owner Street: Evergreen FS PO 1367
Owner City/State/ZipCode: Bloomington, IL 61702
Mailing Name: Evergreen FS, Inc.
Mailing Street: PO Box 1367

Mailing City/State/ZipCode: Bloomington, IL 61702

Chemical Name: UNBRANDED CONVENTIONAL GASOLINE

CAS Number: N/A
Chemical EHS: No
Chemical Contents: Mixture
Chemical Health Hazards: Liquid

Chemical Max Daily Amount(pounds): Not reported

Chemical Avg Daily Amount(pounds): Fire

Max Daily Range: Not reported

Year: 2014

Corporate Name: Evergreen FS, Inc.

Latitude: 40.4544
Longitude: -88.9681
Fire Dept: Not reported
LEPC: McLean
Owner: Kendall Miller
Owner Phone: 3096632392

Owner Street: Evergreen FS PO 1367
Owner City/State/ZipCode: Bloomington, IL 61702
Mailing Name: Evergreen FS, Inc.
Mailing Street: PO Box 1367

Mailing City/State/ZipCode: Bloomington, IL 61702

Chemical Name: WINDSHIELD WASHER FLUID

CAS Number: N/A
Chemical EHS: Yes
Chemical Contents: Mixture
Chemical Health Hazards: Liquid
Chemical Max Daily Amount(pounds): Not reported

Chemical Avg Daily Amount(pounds): Fire

Max Daily Range: Not reported

Year: 2014

Corporate Name: Evergreen FS, Inc.

Latitude: 40.4544
Longitude: -88.9681
Fire Dept: Not reported
LEPC: McLean
Owner: Kendall Miller
Owner Phone: 3096632392

Direction Distance

Elevation Site Database(s) EPA ID Number

AZTEC 2.1% GRANULAR

EVERGREEN FS, INC. - FARMTOWN 150 (Continued)

Chemical Name:

S110152444

EDR ID Number

Owner Street: Evergreen FS PO 1367
Owner City/State/ZipCode: Bloomington, IL 61702
Mailing Name: Evergreen FS, Inc.
Mailing Street: PO Box 1367
Mailing City/State/ZipCode: Bloomington, IL 61702

CAS Number: N/A
Chemical EHS: No
Chemical Contents: Mixture
Chemical Health Hazards: Solid
Chemical Max Daily Amount(pounds): Not reported
Chemical Avg Daily Amount(pounds): Immediate
Max Daily Range: Not reported

Year: 2014

Corporate Name: Evergreen FS, Inc.

Latitude: 40.4544
Longitude: -88.9681
Fire Dept: Not reported
LEPC: McLean
Owner: Kendall Miller
Owner Phone: 3096632392

Owner Street: Evergreen FS PO 1367
Owner City/State/ZipCode: Bloomington, IL 61702
Mailing Name: Evergreen FS, Inc.
Mailing Street: PO Box 1367
Mailing City/State/ZipCode: Bloomington, IL 61702
Chemical Name: FS POWER FLUID

CAS Number: N/A
Chemical EHS: Yes
Chemical Contents: Mixture
Chemical Health Hazards: Liquid
Chemical Max Daily Amount(pounds): Not reported
Chemical Avg Daily Amount(pounds): Delayed
Max Daily Range: Not reported

Year: 2014

Corporate Name: Evergreen FS, Inc.

Latitude: 40.4544
Longitude: -88.9681
Fire Dept: Not reported
LEPC: McLean
Owner: Kendall Miller
Owner Phone: 3096632392

Owner Street: Evergreen FS PO 1367
Owner City/State/ZipCode: Bloomington, IL 61702
Mailing Name: Evergreen FS, Inc.
Mailing Street: PO Box 1367
Mailing City/State/ZipCode: Bloomington, IL 61702

Chemical Name: INSTINCT NITROGEN STABILIZER

CAS Number: N/A
Chemical EHS: Yes
Chemical Contents: Mixture
Chemical Health Hazards: Liquid
Chemical Max Daily Amount(pounds): Not reported
Chemical Avg Daily Amount(pounds): Immediate
Max Daily Range: Not reported

MAP FINDINGS Map ID

Direction Distance

EDR ID Number Elevation Site Database(s) **EPA ID Number**

EVERGREEN FS, INC. - FARMTOWN 150 (Continued)

S110152444

Year: 2014

Corporate Name: Evergreen FS, Inc.

Latitude: 40.4544 Longitude: -88.9681 Fire Dept: Not reported LEPC: McLean Owner: Kendall Miller Owner Phone: 3096632392

Owner Street: Evergreen FS PO 1367 Owner City/State/ZipCode: Bloomington, IL 61702 Mailing Name: Evergreen FS, Inc. Mailing Street: PO Box 1367

Mailing City/State/ZipCode: Bloomington, IL 61702

Chemical Name: N-SERVE 24 NITROGEN STABILIZER

CAS Number: N/A Chemical EHS: No **Chemical Contents:** Mixture Chemical Health Hazards: Liquid Chemical Max Daily Amount(pounds): Not reported

Chemical Avg Daily Amount(pounds): Fire

Max Daily Range: Not reported

2014 Year:

Corporate Name: Evergreen FS, Inc. 40.4544 Latitude: -88.9681 Longitude: Fire Dept: Not reported LEPC: McLean

Owner: Kendall Miller Owner Phone: 3096632392 Owner Street: Evergreen FS PO 1367

Bloomington, IL 61702 Owner City/State/ZipCode: Mailing Name: Evergreen FS, Inc. Mailing Street: PO Box 1367 Mailing City/State/ZipCode: Bloomington, IL 61702

Chemical Name: N-SERVE 24 NITROGEN STABILIZER

CAS Number: N/A Chemical EHS: Yes **Chemical Contents:** Mixture Chemical Health Hazards: Liquid Chemical Max Daily Amount(pounds): Not reported

Chemical Avg Daily Amount(pounds): Fire

Max Daily Range: Not reported

2014 Year:

Evergreen FS, Inc. Corporate Name:

Latitude: 40.4544 -88.9681 Longitude: Fire Dept: Not reported LEPC: McLean Owner: Kendall Miller Owner Phone: 3096632392

Evergreen FS PO 1367 Owner Street: Owner City/State/ZipCode: Bloomington, IL 61702 Mailing Name: Evergreen FS, Inc. Mailing Street: PO Box 1367

Mailing City/State/ZipCode: Bloomington, IL 61702 Map ID MAP FINDINGS
Direction

Distance

Elevation Site Database(s) EPA ID Number

EVERGREEN FS, INC. - FARMTOWN 150 (Continued)

S110152444

EDR ID Number

FORCE 3G Chemical Name: CAS Number: N/A Chemical EHS: No **Chemical Contents:** Mixture Chemical Health Hazards: Solid Chemical Max Daily Amount(pounds): Not reported Chemical Avg Daily Amount(pounds): **Immediate** Max Daily Range: Not reported

Year: 2014

Corporate Name: Evergreen FS, Inc.

 Latitude:
 40.4544

 Longitude:
 -88.9681

 Fire Dept:
 Not reported

 LEPC:
 McLean

 Owner:
 Kendall Miller

 Owner Phone:
 3096632392

Owner Street: Evergreen FS PO 1367
Owner City/State/ZipCode: Bloomington, IL 61702
Mailing Name: Evergreen FS, Inc.
Mailing Street: PO Box 1367

Mailing City/State/ZipCode: Bloomington, IL 61702

Chemical Name: FORCE 3G CAS Number: N/A Chemical EHS: Yes Chemical Contents: Mixture Chemical Health Hazards: Solid Chemical Max Daily Amount(pounds): Not reported Chemical Avg Daily Amount(pounds): Immediate Max Daily Range: Not reported

Year: 2014

Corporate Name: Evergreen FS, Inc. Latitude: 40.4544
Longitude: -88.9681

Fire Dept: Not reported LEPC: McLean Owner: Kendall Miller Owner Phone: 3096632392

Owner Street: Evergreen FS PO 1367
Owner City/State/ZipCode: Bloomington, IL 61702
Mailing Name: Evergreen FS, Inc.
Mailing Street: PO Box 1367

Mailing City/State/ZipCode: Bloomington, IL 61702 Chemical Name: FS POWER FLUID

CAS Number: N/A
Chemical EHS: No
Chemical Contents: Mixture
Chemical Health Hazards: Liquid
Chemical Max Daily Amount(pounds): Not reported
Chemical Avg Daily Amount(pounds): Delayed
Max Daily Range: Not reported

Year: 2014

Corporate Name: Evergreen FS, Inc.

Latitude: 40.4544 Longitude: -88.9681

Direction Distance

Elevation Site Database(s) EPA ID Number

EVERGREEN FS, INC. - FARMTOWN 150 (Continued)

S110152444

EDR ID Number

Fire Dept: Not reported LEPC: McLean Owner: Kendall Miller Owner Phone: 3096632392

Owner Street: Evergreen FS PO 1367
Owner City/State/ZipCode: Bloomington, IL 61702
Mailing Name: Evergreen FS, Inc.
Mailing Street: PO Box 1367

Mailing City/State/ZipCode: Bloomington, IL 61702 Chemical Name: FS POWER FLUID

CAS Number: N/A
Chemical EHS: Yes
Chemical Contents: Mixture
Chemical Health Hazards: Liquid
Chemical Max Daily Amount(pounds): Not reported
Chemical Avg Daily Amount(pounds): Delayed
Max Daily Range: Not reported

Year: 2014

Corporate Name: Evergreen FS, Inc.

Latitude: 40.4544
Longitude: -88.9681
Fire Dept: Not reported
LEPC: McLean
Owner: Kendall Miller
Owner Phone: 3096632392

Owner Street: Evergreen FS PO 1367
Owner City/State/ZipCode: Bloomington, IL 61702
Mailing Name: Evergreen FS, Inc.
Mailing Street: PO Box 1367

Mailing City/State/ZipCode: Bloomington, IL 61702

Chemical Name: Ice Melt CAS Number: N/A Chemical EHS: No **Chemical Contents:** Mixture Chemical Health Hazards: Solid Chemical Max Daily Amount(pounds): Not reported Chemical Avg Daily Amount(pounds): Immediate Max Daily Range: Not reported

Year: 2014

Corporate Name: Evergreen FS, Inc.

Latitude: 40.4544
Longitude: -88.9681
Fire Dept: Not reported
LEPC: McLean
Owner: Kendall Miller
Owner Phone: 3096632392

Owner Street: Evergreen FS PO 1367
Owner City/State/ZipCode: Bloomington, IL 61702
Mailing Name: Evergreen FS, Inc.
Mailing Street: PO Box 1367
Mailing City/State/ZipCode: Bloomington, IL 61702
Chemical Name: HELOSATE PLUS

Chemical Name: HELOS/
CAS Number: N/A
Chemical EHS: Yes
Chemical Contents: Mixture

Direction Distance

Elevation Site Database(s) EPA ID Number

EVERGREEN FS, INC. - FARMTOWN 150 (Continued)

S110152444

EDR ID Number

Chemical Health Hazards: Liquid
Chemical Max Daily Amount(pounds): Not reported
Chemical Avg Daily Amount(pounds): Immediate
Max Daily Range: Not reported

Year: 2013

Corporate Name: Evergreen FS, Inc.
Latitude: Not reported
Longitude: Not reported

Fire Dept: Bloomington Township Fire Protection District

LEPC: McLean
Owner: Kendall Miller
Owner Phone: 3096632392

Owner Street: Evergreen FS PO 1367
Owner City/State/ZipCode: Bloomington, IL 61702
Mailing Name: Evergreen FS, Inc.
Mailing Street: PO Box 1367

Mailing City/State/ZipCode: Bloomington, IL 61702

Chemical Name: ETHYL ALCOHOL (ETHANOL)

CAS Number: 64175 Chemical EHS: No

Chemical Contents: Mixture, Liquid,

Chemical Health Hazards: Fire, Immediate, Delayed, Chemical Max Daily Amount(pounds): 100,000,000-499,999,999 Chemical Avg Daily Amount(pounds): 10,000,000-49,999,999

Max Daily Range: Not reported

Year: 2013

Corporate Name: Evergreen FS, Inc.
Latitude: Not reported
Longitude: Not reported

Fire Dept: Bloomington Township Fire Protection District

LEPC: McLean
Owner: Kendall Miller
Owner Phone: 3096632392

Owner Street: Evergreen FS PO 1367
Owner City/State/ZipCode: Bloomington, IL 61702
Mailing Name: Evergreen FS, Inc.
Mailing Street: PO Box 1367

Mailing City/State/ZipCode: Bloomington, IL 61702
Chemical Name: PENNCAP-M INSECTICIDE

CAS Number: N/A Chemical EHS: Yes

Chemical Contents: Mixture, Liquid, Chemical Health Hazards: Immediate, Chemical Max Daily Amount(pounds): 100-999
Chemical Avg Daily Amount(pounds): 0-99

Max Daily Range: Not reported

Year: 2013

Corporate Name: Evergreen FS, Inc. Latitude: Not reported Longitude: Not reported

Fire Dept: Bloomington Township Fire Protection District

LEPC: McLean
Owner: Kendall Miller
Owner Phone: 3096632392

Direction Distance

Elevation Site Database(s) EPA ID Number

EVERGREEN FS, INC. - FARMTOWN 150 (Continued)

S110152444

EDR ID Number

Owner Street: Evergreen FS PO 1367
Owner City/State/ZipCode: Bloomington, IL 61702
Mailing Name: Evergreen FS, Inc.
Mailing Street: PO Box 1367
Mailing City/State/ZipCode: Bloomington, IL 61702
Chemical Name: AMMONIUM SULFATE

CAS Number: 7783202 Chemical EHS: No

Chemical Contents: Pure, Mixture, Solid, Liquid,

Chemical Health Hazards: Immediate,
Chemical Max Daily Amount(pounds): 1,000,000-9,999,999
Chemical Avg Daily Amount(pounds): 10,000-99,999
Max Daily Range: Not reported

Year: 2013

Corporate Name: Evergreen FS, Inc.
Latitude: Not reported
Longitude: Not reported

Fire Dept: Bloomington Township Fire Protection District

LEPC: McLean
Owner: Kendall Miller
Owner Phone: 3096632392

Owner Street: Evergreen FS PO 1367
Owner City/State/ZipCode: Bloomington, IL 61702
Mailing Name: Evergreen FS, Inc.
Mailing Street: PO Box 1367
Mailing City/State/ZipCode: Bloomington, IL 61702

Chemical Name: AZTEC 2.1% GRANULAR

CAS Number: N/A Chemical EHS: No

Chemical Contents: Mixture, Solid,
Chemical Health Hazards: Immediate, Delayed,
Chemical Max Daily Amount(pounds): 10,000,000-49,999,999
Chemical Avg Daily Amount(pounds): 10,000-99,999
Max Daily Range: Not reported

Year: 2013

Corporate Name: Evergreen FS, Inc.
Latitude: Not reported
Longitude: Not reported

Fire Dept: Bloomington Township Fire Protection District

 LEPC:
 McLean

 Owner:
 Kendall Miller

 Owner Phone:
 3096632392

 Owner Street:
 Evergreen FS PO 1367

Owner City/State/ZipCode:

Mailing Name:

Mailing Street:

Mailing City/State/ZipCode:

Bloomington, IL 61702

Evergreen FS, Inc.

PO Box 1367

Mailing City/State/ZipCode:

Bloomington, IL 61702

Chemical Name: UNBRANDED CONVENTIONAL GASOLINE

CAS Number: N/A
Chemical EHS: No

Chemical Contents: Mixture, Liquid,

Chemical Health Hazards: Fire, Immediate, Delayed, 500,000,000-999,999,999 Chemical Avg Daily Amount(pounds): 500,000,000-999,999,999

Max Daily Range: Not reported

Direction Distance

Elevation Site Database(s) EPA ID Number

EVERGREEN FS, INC. - FARMTOWN 150 (Continued)

S110152444

EDR ID Number

Year: 2013

Corporate Name: Evergreen FS, Inc.
Latitude: Not reported
Longitude: Not reported

Fire Dept: Bloomington Township Fire Protection District

LEPC: McLean
Owner: Kendall Miller
Owner Phone: 3096632392

Owner Street: Evergreen FS PO 1367
Owner City/State/ZipCode: Bloomington, IL 61702
Mailing Name: Evergreen FS, Inc.
Mailing Street: PO Box 1367
Mailing City/State/ZipCode: Bloomington, IL 61702

Mailing City/State/ZipCode: Bloomington, IL 61702
Chemical Name: AZTEC 4.67% GRANULAR

CAS Number: N/A
Chemical EHS: No

Chemical Contents: Mixture, Solid,
Chemical Health Hazards: Immediate, Delayed,
Chemical Max Daily Amount(pounds): 1,000,000-9,999,999

Chemical Ava Daily Amount(pounds): 1,000,000-9,999,999

Chemical Avg Daily Amount(pounds): 1,000-9,999
Max Daily Range: Not reported

Year: 2013

Corporate Name: Evergreen FS, Inc.
Latitude: Not reported
Longitude: Not reported

Fire Dept: Bloomington Township Fire Protection District

LEPC:McLeanOwner:Kendall MillerOwner Phone:3096632392

Owner Street: Evergreen FS PO 1367
Owner City/State/ZipCode: Bloomington, IL 61702
Mailing Name: Evergreen FS, Inc.
Mailing Street: PO Box 1367
Mailing City/State/ZipCode: Bloomington, IL 61702

Chemical Name: FS POWER FLUID
CAS Number: N/A
Chemical EHS: No

Chemical Contents: Mixture, Liquid, Chemical Health Hazards: Delayed,

Chemical Max Daily Amount(pounds): 10,000,000-49,999,999
Chemical Avg Daily Amount(pounds): 1,000,000-9,999,999

Max Daily Range: Not reported

Year: 2013

Corporate Name: Evergreen FS, Inc.
Latitude: Not reported
Longitude: Not reported

Fire Dept: Bloomington Township Fire Protection District

LEPC:McLeanOwner:Kendall MillerOwner Phone:3096632392

Owner Street: Evergreen FS PO 1367
Owner City/State/ZipCode: Bloomington, IL 61702
Mailing Name: Evergreen FS, Inc.
Mailing Street: PO Box 1367

Mailing City/State/ZipCode: Bloomington, IL 61702

Direction Distance

Elevation Site Database(s) EPA ID Number

EVERGREEN FS, INC. - FARMTOWN 150 (Continued)

S110152444

EDR ID Number

Chemical Name: HELOSATE PLUS

CAS Number: N/A Chemical EHS: No

Chemical Contents: Mixture, Liquid, Chemical Health Hazards: Immediate,

Chemical Max Daily Amount(pounds): 1,000,000-9,999,999
Chemical Avg Daily Amount(pounds): 1,000-9,999
Max Daily Range: 1,000-9,999
Not reported

Year: 2013

Corporate Name: Evergreen FS, Inc.
Latitude: Not reported
Longitude: Not reported

Fire Dept: Bloomington Township Fire Protection District

LEPC:McLeanOwner:Kendall MillerOwner Phone:3096632392

Owner Street: Evergreen FS PO 1367
Owner City/State/ZipCode: Bloomington, IL 61702
Mailing Name: Evergreen FS, Inc.
Mailing Street: PO Box 1367

Mailing City/State/ZipCode: Bloomington, IL 61702

Chemical Name: ROUNDUP POWER MAX HERBICIDE

CAS Number: N/A
Chemical EHS: No

Chemical Contents: Mixture, Liquid,
Chemical Health Hazards: Immediate,
Chemical Max Daily Amount(pounds): 1,000,000-9,999,999
Chemical Avg Daily Amount(pounds): 100,000-999,999

Max Daily Range: Not reported

Year: 2013

Corporate Name: Evergreen FS, Inc.
Latitude: Not reported
Longitude: Not reported

Fire Dept: Bloomington Township Fire Protection District

LEPC: McLean
Owner: Kendall Miller
Owner Phone: 3096632392

Owner Street: Evergreen FS PO 1367
Owner City/State/ZipCode: Bloomington, IL 61702
Mailing Name: Evergreen FS, Inc.
Mailing Street: PO Box 1367

Mailing City/State/ZipCode: Bloomington, IL 61702 Chemical Name: SURE FLO IV ULS

CAS Number: N/A
Chemical EHS: No
Chemical Contents: Mixture, Liquid,

Chemical Health Hazards: Fire, Immediate, Delayed, Chemical Max Daily Amount(pounds): 1,000,000-9,999,999 Chemical Avg Daily Amount(pounds): 1,000,000-9,999,999

Max Daily Range: Not reported

Year: 2013

Corporate Name: Evergreen FS, Inc.
Latitude: Not reported
Longitude: Not reported

Direction Distance

Elevation Site Database(s) EPA ID Number

EVERGREEN FS, INC. - FARMTOWN 150 (Continued)

S110152444

EDR ID Number

Fire Dept: Bloomington Township Fire Protection District

LEPC: McLean
Owner: Kendall Miller
Owner Phone: 3096632392

Owner Street: Evergreen FS PO 1367
Owner City/State/ZipCode: Bloomington, IL 61702
Mailing Name: Evergreen FS, Inc.
Mailing Street: PO Box 1367

Mailing City/State/ZipCode: Bloomington, IL 61702

Chemical Name: COUNTER 15G LOCK 'N LOAD/SMARTBOX

CAS Number: N/A Chemical EHS: Yes

Chemical Contents: Mixture, Solid,
Chemical Health Hazards: Immediate, Delayed,

Chemical Max Daily Amount(pounds): 1,000-9,999
Chemical Avg Daily Amount(pounds): 0-99
Max Daily Range: Not reported

Year: 2013

Corporate Name: Evergreen FS, Inc.
Latitude: Not reported
Longitude: Not reported

Fire Dept: Bloomington Township Fire Protection District

LEPC: McLean
Owner: Kendall Miller
Owner Phone: 3096632392

Owner Street: Evergreen FS PO 1367
Owner City/State/ZipCode: Bloomington, IL 61702
Mailing Name: Evergreen FS, Inc.
Mailing Street: PO Box 1367

Mailing City/State/ZipCode: Bloomington, IL 61702

Chemical Name: METHYLESTER SOYBEAN OIL

CAS Number: 67784809
Chemical EHS: No
Chemical Contents: Pure, Liquid,
Chemical Health Hazards: Immediate, Delayed,
Chemical Max Daily Amount(pounds): 500,000,000-999,999,999
Chemical Avg Daily Amount(pounds): 1,000,000-9,999,999

Max Daily Range: Not reported

Year: 2013

Corporate Name: Evergreen FS, Inc.
Latitude: Not reported
Longitude: Not reported

Fire Dept: Bloomington Township Fire Protection District

LEPC: McLean
Owner: Kendall Miller
Owner Phone: 3096632392

Owner Street: Evergreen FS PO 1367
Owner City/State/ZipCode: Bloomington, IL 61702
Mailing Name: Evergreen FS, Inc.
Mailing Street: PO Box 1367
Mailing City/State/ZipCode: Bloomington, IL 61702

Chemical Name: RADAR LV
CAS Number: N/A
Chemical EHS: No

Chemical Contents: Mixture, Liquid,

Direction Distance

Elevation Site Database(s) EPA ID Number

EVERGREEN FS, INC. - FARMTOWN 150 (Continued)

S110152444

EDR ID Number

Chemical Health Hazards: Fire, Immediate, Delayed,
Chemical Max Daily Amount(pounds): 1,000,000-9,999,999
Chemical Avg Daily Amount(pounds): 100,000-999,999
Max Daily Range: Not reported

Year: 2013

Corporate Name: Evergreen FS, Inc.
Latitude: Not reported
Longitude: Not reported

Fire Dept: Bloomington Township Fire Protection District

LEPC:McLeanOwner:Kendall MillerOwner Phone:3096632392

Owner Street: Evergreen FS PO 1367
Owner City/State/ZipCode: Bloomington, IL 61702
Mailing Name: Evergreen FS, Inc.
Mailing Street: PO Box 1367

Mailing City/State/ZipCode: Bloomington, IL 61702 Chemical Name: GRAMOXONE SL 2.0

CAS Number: N/A Chemical EHS: Yes

Chemical Contents: Mixture, Liquid, Chemical Health Hazards: Immediate, Delayed,

Chemical Max Daily Amount(pounds): 1,000-9,999
Chemical Avg Daily Amount(pounds): 100-999
Max Daily Range: Not reported

Year: 2013

Corporate Name: Evergreen FS, Inc.
Latitude: Not reported
Longitude: Not reported

Fire Dept: Bloomington Township Fire Protection District

NO 2 DIESEL FUEL

LEPC: McLean
Owner: Kendall Miller
Owner Phone: 3096632392

Owner Street: Evergreen FS PO 1367
Owner City/State/ZipCode: Bloomington, IL 61702
Mailing Name: Evergreen FS, Inc.
Mailing Street: PO Box 1367
Mailing City/State/ZipCode: Bloomington, IL 61702

CAS Number: N/A Chemical EHS: No

Chemical Name:

Chemical Contents: Mixture, Liquid,

Chemical Health Hazards: Fire, Pressure, Immediate,

Chemical Max Daily Amount(pounds): Not reported Chemical Avg Daily Amount(pounds): >= 1 billion Not reported

Year: 2013

Corporate Name: Evergreen FS, Inc. Latitude: Not reported Longitude: Not reported

Fire Dept: Bloomington Township Fire Protection District

LEPC: McLean
Owner: Kendall Miller
Owner Phone: 3096632392

Direction Distance

Elevation Site Database(s) EPA ID Number

EVERGREEN FS, INC. - FARMTOWN 150 (Continued)

S110152444

EDR ID Number

Owner Street: Evergreen FS PO 1367
Owner City/State/ZipCode: Bloomington, IL 61702
Mailing Name: Evergreen FS, Inc.
Mailing Street: PO Box 1367
Mailing City/State/ZipCode: Bloomington, IL 61702

Chemical Name: FORCE 3G CAS Number: N/A Chemical EHS: No

Chemical Contents: Mixture, Solid,
Chemical Health Hazards: Immediate, Delayed,
Chemical Max Daily Amount(pounds): 500,000,000-999,999,999

Chemical Avg Daily Amount(pounds): 10,000-99,999
Max Daily Range: Not reported

Year: 2013

Corporate Name: Evergreen FS, Inc.
Latitude: Not reported
Longitude: Not reported

Fire Dept: Bloomington Township Fire Protection District

LEPC: McLean
Owner: Kendall Miller
Owner Phone: 3096632392

Owner Street: Evergreen FS PO 1367
Owner City/State/ZipCode: Bloomington, IL 61702
Mailing Name: Evergreen FS, Inc.
Mailing Street: PO Box 1367

Mailing City/State/ZipCode: Bloomington, IL 61702

Chemical Name: INSTINCT NITROGEN STABILIZER

CAS Number: N/A Chemical EHS: No

Chemical Contents: Mixture, Liquid,
Chemical Health Hazards: Immediate, Delayed,
Chemical Max Daily Amount(pounds): 1,000,000-9,999,999

Chemical Avg Daily Amount(pounds): 100-999
Max Daily Range: Not reported

Year: 2013

Corporate Name: Evergreen FS, Inc.
Latitude: Not reported
Longitude: Not reported

Fire Dept: Bloomington Township Fire Protection District

LEPC: McLean
Owner: Kendall Miller
Owner Phone: 3096632392

Owner Street: Evergreen FS PO 1367
Owner City/State/ZipCode: Bloomington, IL 61702
Mailing Name: Evergreen FS, Inc.
Mailing Street: PO Box 1367
Mailing City/State/ZipCode: Bloomington, IL 61702

Chemical Name: N-SERVE 24 NITROGEN STABILIZER

CAS Number: N/A
Chemical EHS: No

Chemical Contents: Mixture, Liquid,
Chemical Health Hazards: Fire, Immediate, Delayed,
Chemical Max Daily Amount(pounds): 50,000,000-99,999,999

Chemical Avg Daily Amount(pounds): 1,000-9,999
Max Daily Range: Not reported

Direction Distance

Elevation Site Database(s) EPA ID Number

EVERGREEN FS, INC. - FARMTOWN 150 (Continued)

S110152444

EDR ID Number

Year: 2013

Corporate Name: Evergreen FS, Inc.
Latitude: Not reported
Longitude: Not reported

Fire Dept: Bloomington Township Fire Protection District

LEPC: McLean
Owner: Kendall Miller
Owner Phone: 3096632392

Owner Street: Evergreen FS PO 1367
Owner City/State/ZipCode: Bloomington, IL 61702
Mailing Name: Evergreen FS, Inc.
Mailing Street: PO Box 1367

Mailing City/State/ZipCode: Bloomington, IL 61702

Chemical Name: KEROSENE
CAS Number: 8008206
Chemical EHS: No

Chemical Contents: Mixture, Liquid,

Chemical Health Hazards: Fire, Immediate, Delayed, Chemical Max Daily Amount(pounds): 500,000,000-999,999,999 Chemical Avg Daily Amount(pounds): 500,000,000-999,999,999

Max Daily Range: Not reported

Year: 2011

Corporate Name: Evergreen FS, Inc. Latitude: Not reported Longitude: Not reported Fire Dept: Not reported LEPC: Not reported Owner: Not reported Owner Phone: Not reported Owner Street: Not reported Owner City/State/ZipCode: Not reported Mailing Name: Not reported Mailing Street: Not reported Mailing City/State/ZipCode: Not reported Chemical Name: Not reported CAS Number: Not reported Chemical EHS: Not reported **Chemical Contents:** Not reported Chemical Health Hazards: Not reported Chemical Max Daily Amount(pounds): Not reported

Not reported

Not reported

Year: 2011

Chemical Avg Daily Amount(pounds):

Max Daily Range:

Corporate Name: Evergreen FS, Inc. Latitude: Not reported Longitude: Not reported Fire Dept: Not reported LEPC: Not reported Owner: Not reported Owner Phone: Not reported Owner Street: Not reported Owner City/State/ZipCode: Not reported Mailing Name: Not reported Mailing Street: Not reported Mailing City/State/ZipCode: Not reported

MAP FINDINGS Map ID

Direction Distance

EDR ID Number Elevation Site Database(s) **EPA ID Number**

EVERGREEN FS, INC. - FARMTOWN 150 (Continued)

S110152444

1,2,4-TRIMETHYLBENZENE Chemical Name:

CAS Number: 95636 Chemical EHS: Not reported **Chemical Contents:** Not reported Chemical Health Hazards: Not reported Not reported Chemical Max Daily Amount(pounds): Chemical Avg Daily Amount(pounds): Not reported Max Daily Range: Not reported

Year: 2011

Corporate Name: Evergreen FS, Inc. Not reported Latitude: Longitude: Not reported Fire Dept: Not reported LEPC: Not reported Owner: Not reported Owner Phone: Not reported Owner Street: Not reported Owner City/State/ZipCode: Not reported Mailing Name: Not reported Mailing Street: Not reported Mailing City/State/ZipCode: Not reported

Chemical Name: 2.4-D 2-ETHYLHEXL ESTER

CAS Number: 1928434 Chemical EHS: Not reported Chemical Contents: Not reported Chemical Health Hazards: Not reported Chemical Max Daily Amount(pounds): Not reported Chemical Avg Daily Amount(pounds): Not reported Max Daily Range: Not reported

Year: 2011

Corporate Name: Evergreen FS, Inc. Latitude: Not reported Not reported Longitude: Fire Dept: Not reported LEPC: Not reported Owner: Not reported Owner Phone: Not reported Owner Street: Not reported Owner City/State/ZipCode: Not reported Mailing Name: Not reported Mailing Street: Not reported Mailing City/State/ZipCode: Not reported

Chemical Name: 2-4-D ESTERS-LV 400

CAS Number: 25168-26-7 Chemical EHS: Not reported **Chemical Contents:** Not reported Chemical Health Hazards: Not reported Chemical Max Daily Amount(pounds): Not reported Chemical Avg Daily Amount(pounds): Not reported Max Daily Range: Not reported

Year: 2011

Corporate Name: Evergreen FS, Inc. Latitude: Not reported Longitude: Not reported

MAP FINDINGS Map ID

Direction Distance

EDR ID Number Elevation Site Database(s) **EPA ID Number**

EVERGREEN FS, INC. - FARMTOWN 150 (Continued)

S110152444

Fire Dept: Not reported LEPC: Not reported Not reported Owner: Owner Phone: Not reported Owner Street: Not reported Owner City/State/ZipCode: Not reported Mailing Name: Not reported Mailing Street: Not reported Mailing City/State/ZipCode: Not reported Chemical Name: BAY FOE 5043 142459583 CAS Number: Chemical EHS: Not reported **Chemical Contents:** Not reported Chemical Health Hazards: Not reported Chemical Max Daily Amount(pounds): Not reported Chemical Avg Daily Amount(pounds): Not reported Max Daily Range: Not reported

Year: 2011

Corporate Name: Evergreen FS, Inc. Latitude: Not reported Longitude: Not reported Fire Dept: Not reported LEPC: Not reported Owner: Not reported Owner Phone: Not reported Owner Street: Not reported Owner City/State/ZipCode: Not reported Mailing Name: Not reported Mailing Street: Not reported Mailing City/State/ZipCode: Not reported

Chemical Name: CARBOFURAN (FURADAN INSECTICIDE)

CAS Number: 1563-66-2 Chemical EHS: Not reported Not reported **Chemical Contents:** Chemical Health Hazards: Not reported Chemical Max Daily Amount(pounds): Not reported Chemical Avg Daily Amount(pounds): Not reported Max Daily Range: Not reported

Year: 2011

Corporate Name: Evergreen FS, Inc. Latitude: Not reported Longitude: Not reported Fire Dept: Not reported LEPC: Not reported Owner: Not reported Owner Phone: Not reported Owner Street: Not reported Owner City/State/ZipCode: Not reported Mailing Name: Not reported Mailing Street: Not reported Mailing City/State/ZipCode: Not reported Chemical Name: **CARBOFURAN** CAS Number: 1563662 Chemical EHS: Not reported **Chemical Contents:** Not reported

Direction Distance

Elevation Site Database(s) EPA ID Number

EVERGREEN FS, INC. - FARMTOWN 150 (Continued)

S110152444

EDR ID Number

Chemical Health Hazards: Not reported Chemical Max Daily Amount(pounds): Not reported Chemical Avg Daily Amount(pounds): Not reported Max Daily Range: Not reported

Year: 2011

Corporate Name: Evergreen FS, Inc. Latitude: Not reported Longitude: Not reported Fire Dept: Not reported LEPC: Not reported Not reported Owner: Owner Phone: Not reported Owner Street: Not reported Owner City/State/ZipCode: Not reported Mailing Name: Not reported Mailing Street: Not reported Mailing City/State/ZipCode: Not reported Chemical Name: **CARBOFURAN** CAS Number: 1563662 Chemical EHS: Not reported **Chemical Contents:** Not reported Chemical Health Hazards: Not reported Chemical Max Daily Amount(pounds): Not reported Not reported Chemical Avg Daily Amount(pounds): Max Daily Range: Not reported

Year: 2011

Corporate Name: Evergreen FS, Inc. Latitude: Not reported Not reported Longitude: Fire Dept: Not reported LEPC: Not reported Owner: Not reported Not reported Owner Phone: Not reported Owner Street: Owner City/State/ZipCode: Not reported Mailing Name: Not reported Mailing Street: Not reported Mailing City/State/ZipCode: Not reported

Chemical Name: DIETHYLENE GLYCOL

CAS Number: 111466
Chemical EHS: Not reported
Chemical Contents: Not reported
Chemical Health Hazards: Not reported
Chemical Max Daily Amount(pounds): Not reported
Chemical Avg Daily Amount(pounds): Not reported
Max Daily Range: Not reported

Year: 2011

Corporate Name: Evergreen FS, Inc.
Latitude: Not reported
Longitude: Not reported
Fire Dept: Not reported
LEPC: Not reported
Owner: Not reported
Owner: Not reported
Owner Phone: Not reported

Direction Distance Elevation

stance EDR ID Number evation Site Database(s) EPA ID Number

EVERGREEN FS, INC. - FARMTOWN 150 (Continued)

S110152444

Owner Street: Not reported
Owner City/State/ZipCode: Not reported
Mailing Name: Not reported
Mailing Street: Not reported
Mailing City/State/ZipCode: Not reported

Chemical Name: ETHYLENE GLYCOL

CAS Number: 107211
Chemical EHS: Not reported
Chemical Contents: Not reported
Chemical Health Hazards: Not reported
Chemical Max Daily Amount(pounds): Not reported
Chemical Avg Daily Amount(pounds): Not reported
Max Daily Range: Not reported

Year: 2011

Corporate Name: Evergreen FS, Inc. Latitude: Not reported Longitude: Not reported Fire Dept: Not reported LEPC: Not reported Not reported Owner: Owner Phone: Not reported Not reported Owner Street: Owner City/State/ZipCode: Not reported Mailing Name: Not reported Mailing Street: Not reported Mailing City/State/ZipCode: Not reported

Chemical Name: HYDROSULFURIZED KEROSINE

CAS Number: 64742810
Chemical EHS: Not reported
Chemical Contents: Not reported
Chemical Health Hazards: Not reported
Chemical Max Daily Amount(pounds): Not reported
Chemical Avg Daily Amount(pounds): Not reported
Max Daily Range: Not reported

Year: 2011

Corporate Name: Evergreen FS, Inc. Latitude: Not reported Longitude: Not reported Fire Dept: Not reported LEPC: Not reported Owner: Not reported Owner Phone: Not reported Owner Street: Not reported Owner City/State/ZipCode: Not reported Mailing Name: Not reported Mailing Street: Not reported Mailing City/State/ZipCode: Not reported Chemical Name: Kerosene - Fuel Oil CAS Number: 8008-20-6 Chemical EHS: Not reported **Chemical Contents:** Not reported

Chemical EHS:
Not reported
Chemical Contents:
Not reported
Chemical Health Hazards:
Chemical Max Daily Amount(pounds):
Chemical Avg Daily Amount(pounds):
Not reported

Direction Distance Elevation

vation Site Database(s) EPA ID Number

EVERGREEN FS, INC. - FARMTOWN 150 (Continued)

S110152444

EDR ID Number

Year: 2011

Evergreen FS, Inc. Corporate Name: Not reported Latitude: Longitude: Not reported Fire Dept: Not reported LEPC: Not reported Owner: Not reported Owner Phone: Not reported Owner Street: Not reported Owner City/State/ZipCode: Not reported Mailing Name: Not reported Mailing Street: Not reported Mailing City/State/ZipCode: Not reported

Chemical Name: MAGNESIUM CHLORIDE

CAS Number: 7786303
Chemical EHS: Not reported
Chemical Contents: Not reported
Chemical Health Hazards: Not reported
Chemical Max Daily Amount(pounds): Not reported
Chemical Avg Daily Amount(pounds): Not reported
Max Daily Range: Not reported

Year: 2011

Corporate Name: Evergreen FS, Inc. Latitude: Not reported Longitude: Not reported Fire Dept: Not reported LEPC: Not reported Owner: Not reported Owner Phone: Not reported Owner Street: Not reported Owner City/State/ZipCode: Not reported Mailing Name: Not reported Mailing Street: Not reported Mailing City/State/ZipCode: Not reported

Chemical Name: PETROLEUM DISTILATES

CAS Number: 64742650
Chemical EHS: Not reported
Chemical Contents: Not reported
Chemical Health Hazards: Not reported
Chemical Max Daily Amount(pounds): Not reported
Chemical Avg Daily Amount(pounds): Not reported
Max Daily Range: Not reported

Year: 2011

Corporate Name: Evergreen FS, Inc. Latitude: Not reported Longitude: Not reported Fire Dept: Not reported LEPC: Not reported Owner: Not reported Owner Phone: Not reported Owner Street: Not reported Owner City/State/ZipCode: Not reported Mailing Name: Not reported Mailing Street: Not reported Mailing City/State/ZipCode: Not reported

Distance Elevation Site

Site Database(s) EPA ID Number

EVERGREEN FS, INC. - FARMTOWN 150 (Continued)

S110152444

EDR ID Number

Chemical Name: Petroleum Distillate - Diesel Fuel

CAS Number: 68476-34-6
Chemical EHS: Not reported
Chemical Contents: Not reported
Chemical Health Hazards: Not reported
Chemical Max Daily Amount(pounds): Not reported
Chemical Avg Daily Amount(pounds): Not reported
Max Daily Range: Not reported

Year: 2011

Corporate Name: Evergreen FS, Inc. Not reported Latitude: Longitude: Not reported Fire Dept: Not reported LEPC: Not reported Owner: Not reported Owner Phone: Not reported Owner Street: Not reported Owner City/State/ZipCode: Not reported Mailing Name: Not reported Mailing Street: Not reported Mailing City/State/ZipCode: Not reported

Chemical Name: PETROLEUM LUBE OIL

CAS Number: 64742-65-0
Chemical EHS: Not reported
Chemical Contents: Not reported
Chemical Health Hazards: Not reported
Chemical Max Daily Amount(pounds): Not reported
Chemical Avg Daily Amount(pounds): Not reported
Max Daily Range: Not reported

Year: 2011

Corporate Name: Evergreen FS, Inc. Latitude: Not reported Not reported Longitude: Fire Dept: Not reported LEPC: Not reported Owner: Not reported Owner Phone: Not reported Owner Street: Not reported Owner City/State/ZipCode: Not reported Mailing Name: Not reported Mailing Street: Not reported Mailing City/State/ZipCode: Not reported

Chemical Name: Potassium Salt Glyphosate

CAS Number: 70901-12-1
Chemical EHS: Not reported
Chemical Contents: Not reported
Chemical Health Hazards: Not reported
Chemical Max Daily Amount(pounds): Not reported
Chemical Avg Daily Amount(pounds): Not reported
Max Daily Range: Not reported

Year: 2011

Corporate Name: Evergreen FS, Inc.
Latitude: Not reported
Longitude: Not reported

Direction Distance Elevation

ion Site Database(s) EPA ID Number

EVERGREEN FS, INC. - FARMTOWN 150 (Continued)

S110152444

EDR ID Number

Fire Dept: Not reported LEPC: Not reported Not reported Owner: Owner Phone: Not reported Owner Street: Not reported Owner City/State/ZipCode: Not reported Mailing Name: Not reported Mailing Street: Not reported Mailing City/State/ZipCode: Not reported Chemical Name: **PROPANE** 74-98-6 CAS Number: Not reported Chemical EHS: **Chemical Contents:** Not reported Chemical Health Hazards: Not reported Chemical Max Daily Amount(pounds): Not reported Chemical Avg Daily Amount(pounds): Not reported Max Daily Range: Not reported

Year: 2011

Corporate Name: Evergreen FS, Inc. Latitude: Not reported Longitude: Not reported Fire Dept: Not reported LEPC: Not reported Owner: Not reported Owner Phone: Not reported Owner Street: Not reported Owner City/State/ZipCode: Not reported Mailing Name: Not reported Mailing Street: Not reported Mailing City/State/ZipCode: Not reported

Chemical Name: TOLUENE (GASOLINE)

CAS Number: 1080-88-3
Chemical EHS: Not reported
Chemical Contents: Not reported
Chemical Health Hazards: Not reported
Chemical Max Daily Amount(pounds): Not reported
Chemical Avg Daily Amount(pounds): Not reported
Max Daily Range: Not reported

Year: 2011

Corporate Name: Evergreen FS, Inc. Latitude: Not reported Longitude: Not reported Fire Dept: Not reported LEPC: Not reported Owner: Not reported Owner Phone: Not reported Owner Street: Not reported Owner City/State/ZipCode: Not reported Mailing Name: Not reported Mailing Street: Not reported Mailing City/State/ZipCode: Not reported Chemical Name: **TOLUENE** CAS Number: 108883 Chemical EHS: Not reported **Chemical Contents:** Not reported

Direction Distance Elevation

n Site Database(s) EPA ID Number

EVERGREEN FS, INC. - FARMTOWN 150 (Continued)

S110152444

EDR ID Number

Chemical Health Hazards: Not reported Chemical Max Daily Amount(pounds): Not reported Chemical Avg Daily Amount(pounds): Not reported Max Daily Range: Not reported

Year: 2011

Corporate Name: Evergreen FS, Inc. Latitude: Not reported Longitude: Not reported Fire Dept: Not reported LEPC: Not reported Not reported Owner: Owner Phone: Not reported Owner Street: Not reported Owner City/State/ZipCode: Not reported Mailing Name: Not reported Mailing Street: Not reported Mailing City/State/ZipCode: Not reported Chemical Name: Xylene - Gasoline 1330-20-7 CAS Number: Chemical EHS: Not reported **Chemical Contents:** Not reported Chemical Health Hazards: Not reported Chemical Max Daily Amount(pounds): Not reported Not reported Chemical Avg Daily Amount(pounds): Max Daily Range: Not reported

Year: 2011

Corporate Name: Evergreen FS, Inc. Latitude: Not reported Not reported Longitude: Fire Dept: Not reported LEPC: Not reported Owner: Not reported Not reported Owner Phone: Not reported Owner Street: Owner City/State/ZipCode: Not reported Mailing Name: Not reported Mailing Street: Not reported Mailing City/State/ZipCode: Not reported ZINC PHOSPHIDE Chemical Name:

CAS Number: 1314-84-7
Chemical EHS: Not reported
Chemical Contents: Not reported
Chemical Health Hazards: Not reported
Chemical Max Daily Amount(pounds): Not reported
Chemical Avg Daily Amount(pounds): Not reported
Max Daily Range: Not reported

Year: 2011

Corporate Name: Evergreen FS, Inc.
Latitude: Not reported
Longitude: Not reported
Fire Dept: Not reported
LEPC: Not reported
Owner: Not reported
Owner Phone: Not reported

Direction Distance Elevation

tion Site Database(s) EPA ID Number

EVERGREEN FS, INC. - FARMTOWN 150 (Continued)

S110152444

EDR ID Number

Owner Street: Not reported
Owner City/State/ZipCode: Not reported
Mailing Name: Not reported
Mailing Street: Not reported
Mailing City/State/ZipCode: Not reported

Chemical Name: AMMONIUM SULFATE

CAS Number: 7783202
Chemical EHS: Not reported
Chemical Contents: Not reported
Chemical Health Hazards: Not reported
Chemical Max Daily Amount(pounds): Not reported
Chemical Avg Daily Amount(pounds): Not reported
Max Daily Range: Not reported

Year: 2011

Corporate Name: Evergreen FS, Inc. Latitude: Not reported Longitude: Not reported Fire Dept: Not reported LEPC: Not reported Not reported Owner: Owner Phone: Not reported Not reported Owner Street: Owner City/State/ZipCode: Not reported Mailing Name: Not reported Mailing Street: Not reported Mailing City/State/ZipCode: Not reported

Chemical Name: ETHYLENE GLYCOL

CAS Number: 107211
Chemical EHS: Not reported
Chemical Contents: Not reported
Chemical Health Hazards: Not reported
Chemical Max Daily Amount(pounds): Not reported
Chemical Avg Daily Amount(pounds): Not reported
Max Daily Range: Not reported

Year: 2011

Corporate Name: Evergreen FS, Inc. Latitude: Not reported Longitude: Not reported Fire Dept: Not reported LEPC: Not reported Owner: Not reported Owner Phone: Not reported Not reported Owner Street: Owner City/State/ZipCode: Not reported Mailing Name: Not reported Mailing Street: Not reported Mailing City/State/ZipCode: Not reported

Chemical Name: HEAVY AROMATIC NAPHTHA

CAS Number: 64742945
Chemical EHS: Not reported
Chemical Contents: Not reported
Chemical Health Hazards: Not reported
Chemical Max Daily Amount(pounds): Not reported
Chemical Avg Daily Amount(pounds): Not reported
Max Daily Range: Not reported

MAP FINDINGS Map ID

Direction Distance

EDR ID Number Elevation Site Database(s) **EPA ID Number**

EVERGREEN FS, INC. - FARMTOWN 150 (Continued)

S110152444

Year: 2011

Corporate Name: Evergreen FS, Inc. Not reported Latitude: Longitude: Not reported Fire Dept: Not reported LEPC: Not reported Owner: Not reported Owner Phone: Not reported Owner Street: Not reported Owner City/State/ZipCode: Not reported Mailing Name: Not reported Mailing Street: Not reported Mailing City/State/ZipCode: Not reported

Chemical Name: LIGHT AROMATIC SOLVENT NAPHTHA

CAS Number: 64742956 Chemical EHS: Not reported **Chemical Contents:** Not reported Chemical Health Hazards: Not reported Chemical Max Daily Amount(pounds): Not reported Chemical Avg Daily Amount(pounds): Not reported Max Daily Range: Not reported

2011 Year:

Corporate Name: Evergreen FS, Inc. Latitude: Not reported Longitude: Not reported Fire Dept: Not reported LEPC: Not reported Owner: Not reported Owner Phone: Not reported Owner Street: Not reported Owner City/State/ZipCode: Not reported Mailing Name: Not reported Mailing Street: Not reported Mailing City/State/ZipCode: Not reported

Chemical Name: NITRAPYRIN (2-CHLORO-6-(TRICHLOROMETHYL)PYRID

CAS Number: 1929824 Chemical EHS: Not reported **Chemical Contents:** Not reported Chemical Health Hazards: Not reported Chemical Max Daily Amount(pounds): Not reported Chemical Avg Daily Amount(pounds): Not reported Max Daily Range: Not reported

2011 Year:

Corporate Name: Evergreen FS, Inc. Latitude: Not reported Longitude: Not reported Fire Dept: Not reported LEPC: Not reported Owner: Not reported Owner Phone: Not reported Owner Street: Not reported Owner City/State/ZipCode: Not reported Mailing Name: Not reported Mailing Street: Not reported Mailing City/State/ZipCode: Not reported

MAP FINDINGS Map ID Direction

Distance

Elevation Site Database(s) **EPA ID Number**

EVERGREEN FS, INC. - FARMTOWN 150 (Continued)

S110152444

EDR ID Number

PARAQUAT DICHLORIDE Chemical Name:

CAS Number: 1910425 Chemical EHS: Not reported **Chemical Contents:** Not reported Chemical Health Hazards: Not reported Not reported Chemical Max Daily Amount(pounds): Chemical Avg Daily Amount(pounds): Not reported Max Daily Range: Not reported

Year: 2011

Corporate Name: Evergreen FS, Inc. Not reported Latitude: Longitude: Not reported Fire Dept: Not reported LEPC: Not reported Owner: Not reported Owner Phone: Not reported Owner Street: Not reported Owner City/State/ZipCode: Not reported Mailing Name: Not reported Mailing Street: Not reported Mailing City/State/ZipCode: Not reported

Chemical Name: PETROLEUM LUBE OIL

CAS Number: 64742650 Chemical EHS: Not reported Chemical Contents: Not reported Chemical Health Hazards: Not reported Chemical Max Daily Amount(pounds): Not reported Chemical Avg Daily Amount(pounds): Not reported Max Daily Range: Not reported

Year: 2011

Corporate Name: Evergreen FS, Inc. Latitude: Not reported Not reported Longitude: Fire Dept: Not reported LEPC: Not reported Owner: Not reported Owner Phone: Not reported Owner Street: Not reported Owner City/State/ZipCode: Not reported Mailing Name: Not reported Mailing Street: Not reported

Mailing City/State/ZipCode: Chemical Name: SATURATED HYDROCARBONS

Not reported

CAS Number: 86290815 Chemical EHS: Not reported **Chemical Contents:** Not reported Chemical Health Hazards: Not reported Chemical Max Daily Amount(pounds): Not reported Chemical Avg Daily Amount(pounds): Not reported Max Daily Range: Not reported

Year: 2011

Corporate Name: Evergreen FS, Inc. Latitude: Not reported Longitude: Not reported

Distance Elevation Site

on Site Database(s) EPA ID Number

EVERGREEN FS, INC. - FARMTOWN 150 (Continued)

S110152444

EDR ID Number

Fire Dept: Not reported LEPC: Not reported Not reported Owner: Owner Phone: Not reported Owner Street: Not reported Owner City/State/ZipCode: Not reported Mailing Name: Not reported Mailing Street: Not reported Mailing City/State/ZipCode: Not reported

Chemical Name: AMMONIUM SULFATE

CAS Number: 7783-20-2
Chemical EHS: Not reported
Chemical Contents: Not reported
Chemical Health Hazards: Not reported
Chemical Max Daily Amount(pounds): Not reported
Chemical Avg Daily Amount(pounds): Not reported
Max Daily Range: Not reported

Year: 2011

Corporate Name: Evergreen FS, Inc. Latitude: Not reported Longitude: Not reported Fire Dept: Not reported LEPC: Not reported Owner: Not reported Owner Phone: Not reported Owner Street: Not reported Owner City/State/ZipCode: Not reported Mailing Name: Not reported Mailing Street: Not reported Mailing City/State/ZipCode: Not reported

Chemical Name: AMMONIUM SULFATE

CAS Number: 7783202
Chemical EHS: Not reported
Chemical Contents: Not reported
Chemical Health Hazards: Not reported
Chemical Max Daily Amount(pounds): Not reported
Chemical Avg Daily Amount(pounds): Not reported
Max Daily Range: Not reported

Year: 2011

Corporate Name: Evergreen FS, Inc. Latitude: Not reported Longitude: Not reported Fire Dept: Not reported LEPC: Not reported Owner: Not reported Owner Phone: Not reported Owner Street: Not reported Owner City/State/ZipCode: Not reported Mailing Name: Not reported Mailing Street: Not reported Mailing City/State/ZipCode: Not reported

Chemical Name: AROMATIC HYDROCARBON OIL

CAS Number: 64742047
Chemical EHS: Not reported
Chemical Contents: Not reported

Distance Elevation

ation Site Database(s) EPA ID Number

EVERGREEN FS, INC. - FARMTOWN 150 (Continued)

S110152444

EDR ID Number

Chemical Health Hazards: Not reported Chemical Max Daily Amount(pounds): Not reported Chemical Avg Daily Amount(pounds): Not reported Not reported Not reported

Year: 2011

Corporate Name: Evergreen FS, Inc. Latitude: Not reported Longitude: Not reported Fire Dept: Not reported LEPC: Not reported Not reported Owner: Owner Phone: Not reported Owner Street: Not reported Owner City/State/ZipCode: Not reported Mailing Name: Not reported Mailing Street: Not reported Mailing City/State/ZipCode: Not reported Chemical Name: **ATRAZINE** 1912249 CAS Number: Chemical EHS: Not reported **Chemical Contents:** Not reported Chemical Health Hazards: Not reported Chemical Max Daily Amount(pounds): Not reported Not reported Chemical Avg Daily Amount(pounds): Max Daily Range: Not reported

Year: 2011

Corporate Name: Evergreen FS, Inc. Latitude: Not reported Not reported Longitude: Fire Dept: Not reported LEPC: Not reported Owner: Not reported Not reported Owner Phone: Not reported Owner Street: Owner City/State/ZipCode: Not reported Mailing Name: Not reported Mailing Street: Not reported Mailing City/State/ZipCode: Not reported

Chemical Name: CALCIUM CHLORIDE

CAS Number: 10043524
Chemical EHS: Not reported
Chemical Contents: Not reported
Chemical Health Hazards: Not reported
Chemical Max Daily Amount(pounds): Not reported
Chemical Avg Daily Amount(pounds): Not reported
Max Daily Range: Not reported

Year: 2011

Corporate Name: Evergreen FS, Inc.
Latitude: Not reported
Longitude: Not reported
Fire Dept: Not reported
LEPC: Not reported
Owner: Not reported
Owner Phone: Not reported

Direction Distance Elevation

tance EDR ID Number vation Site Database(s) EPA ID Number

EVERGREEN FS, INC. - FARMTOWN 150 (Continued)

S110152444

Owner Street: Not reported Owner City/State/ZipCode: Not reported Not reported Mailing Name: Mailing Street: Not reported Mailing City/State/ZipCode: Not reported Chemical Name: Ethyl - Ethanol CAS Number: 64-17-5 Chemical EHS: Not reported **Chemical Contents:** Not reported Chemical Health Hazards: Not reported Chemical Max Daily Amount(pounds): Not reported Chemical Avg Daily Amount(pounds): Not reported Max Daily Range: Not reported

Year: 2011

Corporate Name: Evergreen FS, Inc. Latitude: Not reported Longitude: Not reported Fire Dept: Not reported LEPC: Not reported Not reported Owner: Owner Phone: Not reported Not reported Owner Street: Owner City/State/ZipCode: Not reported Mailing Name: Not reported Mailing Street: Not reported Mailing City/State/ZipCode: Not reported Chemical Name: **ETHYL - ETHANOL**

CAS Number: 64175
Chemical EHS: Not reported
Chemical Contents: Not reported
Chemical Health Hazards: Not reported
Chemical Max Daily Amount(pounds): Not reported
Chemical Avg Daily Amount(pounds): Not reported
Max Daily Range: Not reported

Year: 2011

Corporate Name: Evergreen FS, Inc. Latitude: Not reported Longitude: Not reported Fire Dept: Not reported LEPC: Not reported Owner: Not reported Owner Phone: Not reported Owner Street: Not reported Owner City/State/ZipCode: Not reported Mailing Name: Not reported Mailing Street: Not reported Mailing City/State/ZipCode: Not reported Chemical Name: **GASOLINE** CAS Number: 8006619 Chemical EHS: Not reported **Chemical Contents:** Not reported Chemical Health Hazards: Not reported Chemical Max Daily Amount(pounds): Not reported Chemical Avg Daily Amount(pounds): Not reported Max Daily Range: Not reported

MAP FINDINGS Map ID

Direction Distance

EDR ID Number Elevation Site Database(s) **EPA ID Number**

EVERGREEN FS, INC. - FARMTOWN 150 (Continued)

S110152444

Year: 2011

Corporate Name: Evergreen FS, Inc. Not reported Latitude: Longitude: Not reported Fire Dept: Not reported LEPC: Not reported Owner: Not reported Owner Phone: Not reported Owner Street: Not reported Owner City/State/ZipCode: Not reported Mailing Name: Not reported Mailing Street: Not reported Mailing City/State/ZipCode: Not reported

Chemical Name: ISOPROPYLAMINE SALT OF GLYPHOSATE

CAS Number: 38641940 Chemical EHS: Not reported **Chemical Contents:** Not reported Chemical Health Hazards: Not reported Chemical Max Daily Amount(pounds): Not reported Chemical Avg Daily Amount(pounds): Not reported Max Daily Range: Not reported

2011 Year:

Corporate Name: Evergreen FS, Inc. Latitude: Not reported Longitude: Not reported Fire Dept: Not reported LEPC: Not reported Owner: Not reported Owner Phone: Not reported Owner Street: Not reported Owner City/State/ZipCode: Not reported Mailing Name: Not reported Mailing Street: Not reported Mailing City/State/ZipCode: Not reported

Chemical Name: METHYL PARATHION

CAS Number: 298000 Chemical EHS: Not reported **Chemical Contents:** Not reported Chemical Health Hazards: Not reported Chemical Max Daily Amount(pounds): Not reported Chemical Avg Daily Amount(pounds): Not reported Max Daily Range: Not reported

2011 Year:

Corporate Name: Evergreen FS, Inc. Latitude: Not reported Longitude: Not reported Fire Dept: Not reported LEPC: Not reported Owner: Not reported Owner Phone: Not reported Owner Street: Not reported Owner City/State/ZipCode: Not reported Mailing Name: Not reported Mailing Street: Not reported Mailing City/State/ZipCode: Not reported

Distance Elevation

ion Site Database(s) EPA ID Number

EVERGREEN FS, INC. - FARMTOWN 150 (Continued)

S110152444

EDR ID Number

Chemical Name: METHYL PARATHION

CAS Number: 298000
Chemical EHS: Not reported
Chemical Contents: Not reported
Chemical Health Hazards: Not reported
Chemical Max Daily Amount(pounds): Not reported
Chemical Avg Daily Amount(pounds): Not reported
Max Daily Range: Not reported

Year: 2011

Corporate Name: Evergreen FS, Inc. Not reported Latitude: Longitude: Not reported Fire Dept: Not reported LEPC: Not reported Owner: Not reported Owner Phone: Not reported Owner Street: Not reported Owner City/State/ZipCode: Not reported Mailing Name: Not reported Mailing Street: Not reported Mailing City/State/ZipCode: Not reported

Chemical Name: Methylene - Unleaded

CAS Number: 1634-04-4
Chemical EHS: Not reported
Chemical Contents: Not reported
Chemical Health Hazards: Not reported
Chemical Max Daily Amount(pounds): Not reported
Chemical Avg Daily Amount(pounds): Not reported
Max Daily Range: Not reported

Year: 2011

Corporate Name: Evergreen FS, Inc. Latitude: Not reported Not reported Longitude: Fire Dept: Not reported LEPC: Not reported Owner: Not reported Owner Phone: Not reported Owner Street: Not reported Owner City/State/ZipCode: Not reported Mailing Name: Not reported Mailing Street: Not reported Mailing City/State/ZipCode: Not reported Chemical Name: MINERAL SPIRITS

CAS Number: 64742478
Chemical EHS: Not reported
Chemical Contents: Not reported
Chemical Health Hazards: Not reported
Chemical Max Daily Amount(pounds): Not reported
Chemical Avg Daily Amount(pounds): Not reported
Max Daily Range: Not reported

Year: 2011

Corporate Name: Evergreen FS, Inc.
Latitude: Not reported
Longitude: Not reported

MAP FINDINGS Map ID

Direction Distance

EDR ID Number Elevation Site Database(s) **EPA ID Number**

EVERGREEN FS, INC. - FARMTOWN 150 (Continued)

S110152444

Fire Dept: Not reported LEPC: Not reported Not reported Owner: Owner Phone: Not reported Owner Street: Not reported Owner City/State/ZipCode: Not reported Mailing Name: Not reported Mailing Street: Not reported Mailing City/State/ZipCode: Not reported

Chemical Name: PETROLEUM DISTILLITE-DIESEL FUEL-FUEL OIL

CAS Number: 68476-34-6 Chemical EHS: Not reported **Chemical Contents:** Not reported Chemical Health Hazards: Not reported Chemical Max Daily Amount(pounds): Not reported Chemical Avg Daily Amount(pounds): Not reported Max Daily Range: Not reported

Year: 2011

Corporate Name: Evergreen FS, Inc. Latitude: Not reported Longitude: Not reported Fire Dept: Not reported LEPC: Not reported Owner: Not reported Owner Phone: Not reported Owner Street: Not reported Owner City/State/ZipCode: Not reported Mailing Name: Not reported Mailing Street: Not reported Not reported Mailing City/State/ZipCode: Chemical Name: PHOSPHORIC ACID

CAS Number: 7664382 Chemical EHS: Not reported **Chemical Contents:** Not reported Chemical Health Hazards: Not reported Chemical Max Daily Amount(pounds): Not reported Chemical Avg Daily Amount(pounds): Not reported Max Daily Range: Not reported

Year: 2011

Corporate Name: Evergreen FS, Inc. Latitude: Not reported Longitude: Not reported Fire Dept: Not reported LEPC: Not reported Owner: Not reported Owner Phone: Not reported Owner Street: Not reported Owner City/State/ZipCode: Not reported Mailing Name: Not reported Mailing Street: Not reported Mailing City/State/ZipCode: Not reported

Chemical Name: SATURATED HYDROCAARBONS

CAS Number: 86290815 Chemical EHS: Not reported **Chemical Contents:** Not reported

Direction Distance Elevation

vation Site Database(s) EPA ID Number

EVERGREEN FS, INC. - FARMTOWN 150 (Continued)

S110152444

EDR ID Number

Chemical Health Hazards: Not reported Chemical Max Daily Amount(pounds): Not reported Chemical Avg Daily Amount(pounds): Not reported Max Daily Range: Not reported

Year: 2011

Corporate Name: Evergreen FS, Inc. Latitude: Not reported Longitude: Not reported Fire Dept: Not reported LEPC: Not reported Not reported Owner: Owner Phone: Not reported Owner Street: Not reported Owner City/State/ZipCode: Not reported Mailing Name: Not reported Mailing Street: Not reported Mailing City/State/ZipCode: Not reported

Chemical Name: SATURATED HYDROCARBONS

CAS Number: 86290815
Chemical EHS: Not reported
Chemical Contents: Not reported
Chemical Health Hazards: Not reported
Chemical Max Daily Amount(pounds): Not reported
Chemical Avg Daily Amount(pounds): Not reported
Max Daily Range: Not reported

Year: 2011

Corporate Name: Evergreen FS, Inc. Latitude: Not reported Not reported Longitude: Fire Dept: Not reported LEPC: Not reported Owner: Not reported Not reported Owner Phone: Not reported Owner Street: Owner City/State/ZipCode: Not reported Mailing Name: Not reported Mailing Street: Not reported Mailing City/State/ZipCode: Not reported Chemical Name: Not reported CAS Number: Not reported Chemical EHS: Not reported **Chemical Contents:** Not reported Chemical Health Hazards: Not reported Chemical Max Daily Amount(pounds): Not reported Chemical Avg Daily Amount(pounds): Not reported Max Daily Range: Not reported

Year: 2011

Corporate Name: Evergreen FS, Inc.
Latitude: Not reported
Longitude: Not reported
Fire Dept: Not reported
LEPC: Not reported
Owner: Not reported
Owner: Not reported
Not reported
Not reported

Direction Distance

Elevation Site Database(s) EPA ID Number

EVERGREEN FS, INC. - FARMTOWN 150 (Continued)

S110152444

EDR ID Number

Owner Street:

Owner City/State/ZipCode:

Mailing Name:

Mailing Street:

Mailing City/State/ZipCode:

Not reported

Not reported

Not reported

Not reported

Not reported

Not reported

Chemical Name: 1,2,4-TRIMETHYLBENZENE

CAS Number: 95636
Chemical EHS: Not reported
Chemical Contents: Not reported
Chemical Health Hazards: Not reported
Chemical Max Daily Amount(pounds): Not reported
Chemical Avg Daily Amount(pounds): Not reported
Max Daily Range: Not reported

Year: 2011

Corporate Name: Evergreen FS, Inc. Latitude: Not reported Longitude: Not reported Fire Dept: Not reported LEPC: Not reported Not reported Owner: Owner Phone: Not reported Not reported Owner Street: Owner City/State/ZipCode: Not reported Mailing Name: Not reported Mailing Street: Not reported Mailing City/State/ZipCode: Not reported

Chemical Name: 1-AMINOMETHANAMIDE DIHYROGEN

CAS Number: 21351393
Chemical EHS: Not reported
Chemical Contents: Not reported
Chemical Health Hazards: Not reported
Chemical Max Daily Amount(pounds): Not reported
Chemical Avg Daily Amount(pounds): Not reported
Max Daily Range: Not reported

Year: 2011

Corporate Name: Evergreen FS, Inc. Latitude: Not reported Longitude: Not reported Fire Dept: Not reported LEPC: Not reported Owner: Not reported Owner Phone: Not reported Owner Street: Not reported Owner City/State/ZipCode: Not reported Mailing Name: Not reported Mailing Street: Not reported Mailing City/State/ZipCode: Not reported Chemical Name: 2,4-D Esters CAS Number: 25168-26-7 Chemical EHS: Not reported **Chemical Contents:** Not reported Chemical Health Hazards: Not reported Chemical Max Daily Amount(pounds): Not reported Chemical Avg Daily Amount(pounds): Not reported Max Daily Range: Not reported

Direction Distance Elevation

tion Site Database(s) EPA ID Number

Not reported

EVERGREEN FS, INC. - FARMTOWN 150 (Continued)

S110152444

EDR ID Number

Year: 2011 Evergreen FS, Inc. Corporate Name: Not reported Latitude: Longitude: Not reported Fire Dept: Not reported LEPC: Not reported Owner: Not reported Owner Phone: Not reported Owner Street: Not reported Owner City/State/ZipCode: Not reported Mailing Name: Not reported Mailing Street: Not reported Mailing City/State/ZipCode: Not reported Chemical Name: Atrazine CAS Number: 1912-24-9 Chemical EHS: Not reported **Chemical Contents:** Not reported Chemical Health Hazards: Not reported Chemical Max Daily Amount(pounds): Not reported Chemical Avg Daily Amount(pounds): Not reported

Year: 2011

Max Daily Range:

Corporate Name: Evergreen FS, Inc. Latitude: Not reported Longitude: Not reported Fire Dept: Not reported LEPC: Not reported Owner: Not reported Owner Phone: Not reported Owner Street: Not reported Owner City/State/ZipCode: Not reported Mailing Name: Not reported Mailing Street: Not reported Mailing City/State/ZipCode: Not reported

Chemical Name: Chlorpyrifos - Lorsban

CAS Number: 2921-88-2
Chemical EHS: Not reported
Chemical Contents: Not reported
Chemical Health Hazards: Not reported
Chemical Max Daily Amount(pounds): Not reported
Chemical Avg Daily Amount(pounds): Not reported
Max Daily Range: Not reported

Year: 2011

Corporate Name: Evergreen FS, Inc. Latitude: Not reported Longitude: Not reported Fire Dept: Not reported LEPC: Not reported Owner: Not reported Owner Phone: Not reported Owner Street: Not reported Owner City/State/ZipCode: Not reported Mailing Name: Not reported Mailing Street: Not reported Mailing City/State/ZipCode: Not reported

Distance Elevation

on Site Database(s) EPA ID Number

EVERGREEN FS, INC. - FARMTOWN 150 (Continued)

S110152444

EDR ID Number

CHLORPYRIFOS Chemical Name: 2921-88-2 CAS Number: Chemical EHS: Not reported **Chemical Contents:** Not reported Chemical Health Hazards: Not reported Not reported Chemical Max Daily Amount(pounds): Chemical Avg Daily Amount(pounds): Not reported Max Daily Range: Not reported

Year: 2011

Corporate Name: Evergreen FS, Inc. Not reported Latitude: Longitude: Not reported Fire Dept: Not reported LEPC: Not reported Owner: Not reported Owner Phone: Not reported Owner Street: Not reported Owner City/State/ZipCode: Not reported Mailing Name: Not reported Mailing Street: Not reported Mailing City/State/ZipCode: Not reported

Chemical Name: FIPRONIL-REGENT
CAS Number: 120068-37-3
Chemical EHS: Not reported
Chemical Contents: Not reported
Chemical Health Hazards: Not reported
Chemical Max Paily Amount (pounds): Not reported

Chemical Health Hazards: Not reported Chemical Max Daily Amount(pounds): Chemical Avg Daily Amount(pounds): Not reported Max Daily Range: Not reported Not reported

Year: 2011

Corporate Name: Evergreen FS, Inc. Latitude: Not reported Not reported Longitude: Fire Dept: Not reported LEPC: Not reported Owner: Not reported Owner Phone: Not reported Owner Street: Not reported Owner City/State/ZipCode: Not reported Mailing Name: Not reported Mailing Street: Not reported Mailing City/State/ZipCode: Not reported Chemical Name: KEROSENE CAS Number: 8008206 Chemical EHS: Not reported **Chemical Contents:** Not reported Chemical Health Hazards: Not reported Chemical Max Daily Amount(pounds): Not reported Chemical Avg Daily Amount(pounds): Not reported Max Daily Range: Not reported

Year: 2011

Corporate Name: Evergreen FS, Inc.
Latitude: Not reported
Longitude: Not reported

MAP FINDINGS Map ID

Direction Distance

EDR ID Number Elevation Site Database(s) **EPA ID Number**

EVERGREEN FS, INC. - FARMTOWN 150 (Continued)

S110152444

Fire Dept: Not reported LEPC: Not reported Not reported Owner: Owner Phone: Not reported Owner Street: Not reported Owner City/State/ZipCode: Not reported Mailing Name: Not reported Mailing Street: Not reported Mailing City/State/ZipCode: Not reported

Chemical Name: LIGHT AROMATIC SOLVENT NAPHTHA (N-SERVE 24 E)

CAS Number: 64742-95-6 Chemical EHS: Not reported **Chemical Contents:** Not reported Chemical Health Hazards: Not reported Chemical Max Daily Amount(pounds): Not reported Chemical Avg Daily Amount(pounds): Not reported Max Daily Range: Not reported

Year: 2011

Corporate Name: Evergreen FS, Inc. Latitude: Not reported Longitude: Not reported Fire Dept: Not reported LEPC: Not reported Owner: Not reported Owner Phone: Not reported Owner Street: Not reported Owner City/State/ZipCode: Not reported Mailing Name: Not reported Mailing Street: Not reported Mailing City/State/ZipCode: Not reported

Chemical Name: Light Aromatic Solvent Naptha

CAS Number: 64742-95-6 Chemical EHS: Not reported Not reported **Chemical Contents:** Chemical Health Hazards: Not reported Chemical Max Daily Amount(pounds): Not reported Chemical Avg Daily Amount(pounds): Not reported Max Daily Range: Not reported

Year: 2011

Corporate Name: Evergreen FS, Inc. Latitude: Not reported Longitude: Not reported Fire Dept: Not reported LEPC: Not reported Owner: Not reported Owner Phone: Not reported Owner Street: Not reported Owner City/State/ZipCode: Not reported Mailing Name: Not reported Mailing Street: Not reported Mailing City/State/ZipCode: Not reported

Chemical Name: Methylene - Unleaded

1634-04-4 CAS Number: Chemical EHS: Not reported **Chemical Contents:** Not reported

Direction Distance Elevation

vation Site Database(s) EPA ID Number

EVERGREEN FS, INC. - FARMTOWN 150 (Continued)

S110152444

EDR ID Number

Chemical Health Hazards: Not reported Chemical Max Daily Amount(pounds): Not reported Chemical Avg Daily Amount(pounds): Not reported Max Daily Range: Not reported

Year: 2011

Corporate Name: Evergreen FS, Inc. Latitude: Not reported Longitude: Not reported Fire Dept: Not reported LEPC: Not reported Not reported Owner: Owner Phone: Not reported Owner Street: Not reported Owner City/State/ZipCode: Not reported Mailing Name: Not reported Mailing Street: Not reported Mailing City/State/ZipCode: Not reported

Chemical Name: METHYLESTER SOYBEAN OIL

CAS Number: 67784809
Chemical EHS: Not reported
Chemical Contents: Not reported
Chemical Health Hazards: Not reported
Chemical Max Daily Amount(pounds): Not reported
Chemical Avg Daily Amount(pounds): Not reported
Max Daily Range: Not reported

Year: 2011

Corporate Name: Evergreen FS, Inc. Latitude: Not reported Not reported Longitude: Fire Dept: Not reported LEPC: Not reported Owner: Not reported Not reported Owner Phone: Not reported Owner Street: Owner City/State/ZipCode: Not reported Mailing Name: Not reported Mailing Street: Not reported Mailing City/State/ZipCode: Not reported Chemical Name: **PARAQUAT** CAS Number: 1910-42-5 Chemical EHS: Not reported **Chemical Contents:** Not reported Chemical Health Hazards: Not reported Chemical Max Daily Amount(pounds): Not reported Chemical Avg Daily Amount(pounds): Not reported Max Daily Range: Not reported

Year: 2011

Corporate Name: Evergreen FS, Inc.
Latitude: Not reported
Longitude: Not reported
Fire Dept: Not reported
LEPC: Not reported
Owner: Not reported
Owner: Not reported
Not reported
Not reported

Direction Distance Elevation

ion Site Database(s) EPA ID Number

EVERGREEN FS, INC. - FARMTOWN 150 (Continued)

S110152444

EDR ID Number

Owner Street: Not reported Owner City/State/ZipCode: Not reported Mailing Name: Not reported Mailing Street: Not reported Mailing City/State/ZipCode: Not reported **PROPANE** Chemical Name: CAS Number: 74986 Chemical EHS: Not reported **Chemical Contents:** Not reported Chemical Health Hazards: Not reported Chemical Max Daily Amount(pounds): Not reported Chemical Avg Daily Amount(pounds): Not reported Max Daily Range: Not reported

Year: 2011

Corporate Name: Evergreen FS, Inc. Latitude: Not reported Longitude: Not reported Fire Dept: Not reported LEPC: Not reported Owner: Not reported Owner Phone: Not reported Owner Street: Not reported Owner City/State/ZipCode: Not reported Mailing Name: Not reported Mailing Street: Not reported Mailing City/State/ZipCode: Not reported

Chemical Name: SODIUM CHLORIDE

CAS Number: 7647145
Chemical EHS: Not reported
Chemical Contents: Not reported
Chemical Health Hazards: Not reported
Chemical Max Daily Amount(pounds): Not reported
Chemical Avg Daily Amount(pounds): Not reported
Max Daily Range: Not reported

Year: 2011

Corporate Name: Evergreen FS, Inc. Latitude: Not reported Longitude: Not reported Fire Dept: Not reported LEPC: Not reported Owner: Not reported Owner Phone: Not reported Not reported Owner Street: Owner City/State/ZipCode: Not reported Mailing Name: Not reported Mailing Street: Not reported Mailing City/State/ZipCode: Not reported

Chemical Name: SOLVENT REFINED HEAVY PARAFFINIC DISTILLATE

CAS Number: 64741884
Chemical EHS: Not reported
Chemical Contents: Not reported
Chemical Health Hazards: Not reported
Chemical Max Daily Amount(pounds): Not reported
Chemical Avg Daily Amount(pounds): Not reported
Max Daily Range: Not reported

MAP FINDINGS Map ID

Direction Distance

EDR ID Number Elevation Site Database(s) **EPA ID Number**

EVERGREEN FS, INC. - FARMTOWN 150 (Continued)

S110152444

Year: 2011

Corporate Name: Evergreen FS, Inc. Not reported Latitude: Longitude: Not reported Fire Dept: Not reported LEPC: Not reported Owner: Not reported Owner Phone: Not reported Owner Street: Not reported Owner City/State/ZipCode: Not reported Mailing Name: Not reported Mailing Street: Not reported Mailing City/State/ZipCode: Not reported

Chemical Name: **TOULENE - GASOLINE**

CAS Number: 108883 Chemical EHS: Not reported **Chemical Contents:** Not reported Chemical Health Hazards: Not reported Chemical Max Daily Amount(pounds): Not reported Chemical Avg Daily Amount(pounds): Not reported Max Daily Range: Not reported

2011 Year:

Corporate Name: Evergreen FS, Inc. Latitude: Not reported Longitude: Not reported Fire Dept: Not reported LEPC: Not reported Owner: Not reported Owner Phone: Not reported Owner Street: Not reported Owner City/State/ZipCode: Not reported Mailing Name: Not reported Mailing Street: Not reported Mailing City/State/ZipCode: Not reported

Chemical Name: SOLVENT REFINED HEAVY PARAFFINIC DISTILLATE

CAS Number: 64741884 Chemical EHS: Not reported **Chemical Contents:** Not reported Chemical Health Hazards: Not reported Chemical Max Daily Amount(pounds): Not reported Chemical Avg Daily Amount(pounds): Not reported Max Daily Range: Not reported

2011 Year:

Corporate Name: Evergreen FS, Inc. Latitude: Not reported Longitude: Not reported Fire Dept: Not reported LEPC: Not reported Owner: Not reported Owner Phone: Not reported Owner Street: Not reported Owner City/State/ZipCode: Not reported Mailing Name: Not reported Mailing Street: Not reported Mailing City/State/ZipCode: Not reported

Distance

Elevation Site Database(s) EPA ID Number

EVERGREEN FS, INC. - FARMTOWN 150 (Continued)

S110152444

EDR ID Number

Chemical Name: **SULFUR** 7704349 CAS Number: Chemical EHS: Not reported **Chemical Contents:** Not reported Chemical Health Hazards: Not reported Not reported Chemical Max Daily Amount(pounds): Chemical Avg Daily Amount(pounds): Not reported Max Daily Range: Not reported

Year: 2011

Corporate Name: Evergreen FS, Inc. Not reported Latitude: Longitude: Not reported Fire Dept: Not reported LEPC: Not reported Owner: Not reported Owner Phone: Not reported Owner Street: Not reported Owner City/State/ZipCode: Not reported Mailing Name: Not reported Mailing Street: Not reported Mailing City/State/ZipCode: Not reported

Chemical Name: TERBUFOS (COUNTER)

CAS Number: 13071-79-9
Chemical EHS: Not reported
Chemical Contents: Not reported
Chemical Health Hazards: Not reported
Chemical Max Daily Amount(pounds): Not reported
Chemical Avg Daily Amount(pounds): Not reported
Max Daily Range: Not reported

Year: 2011

Corporate Name: Evergreen FS, Inc. Latitude: Not reported Not reported Longitude: Fire Dept: Not reported LEPC: Not reported Owner: Not reported Owner Phone: Not reported Owner Street: Not reported Owner City/State/ZipCode: Not reported Mailing Name: Not reported Mailing Street: Not reported Mailing City/State/ZipCode: Not reported Chemical Name: Terbufos - Counter CAS Number: 13071-79-9 Chemical EHS: Not reported **Chemical Contents:** Not reported Chemical Health Hazards: Not reported Chemical Max Daily Amount(pounds): Not reported Chemical Avg Daily Amount(pounds): Not reported

Year: 2011

Max Daily Range:

Corporate Name: Evergreen FS, Inc.
Latitude: Not reported
Longitude: Not reported

Not reported

Direction Distance Elevation

tion Site Database(s) EPA ID Number

EVERGREEN FS, INC. - FARMTOWN 150 (Continued)

S110152444

EDR ID Number

Fire Dept: Not reported LEPC: Not reported Not reported Owner: Owner Phone: Not reported Owner Street: Not reported Owner City/State/ZipCode: Not reported Mailing Name: Not reported Mailing Street: Not reported Mailing City/State/ZipCode: Not reported Chemical Name: **XYLENE** 1330207 CAS Number: Chemical EHS: Not reported **Chemical Contents:** Not reported Chemical Health Hazards: Not reported Chemical Max Daily Amount(pounds): Not reported Chemical Avg Daily Amount(pounds): Not reported Max Daily Range: Not reported

Year: 2011

Corporate Name: Evergreen FS, Inc. Latitude: Not reported Longitude: Not reported Fire Dept: Not reported LEPC: Not reported Owner: Not reported Owner Phone: Not reported Owner Street: Not reported Owner City/State/ZipCode: Not reported Mailing Name: Not reported Mailing Street: Not reported Mailing City/State/ZipCode: Not reported Chemical Name: 2.4-D ESTERS CAS Number: 25168267 Chemical EHS: Not reported **Chemical Contents:** Not reported Chemical Health Hazards: Not reported Not reported Chemical Max Daily Amount(pounds): Chemical Avg Daily Amount(pounds): Not reported Max Daily Range: Not reported

Year: 2011

Corporate Name: Evergreen FS, Inc. Latitude: Not reported Longitude: Not reported Fire Dept: Not reported LEPC: Not reported Owner: Not reported Owner Phone: Not reported Owner Street: Not reported Owner City/State/ZipCode: Not reported Mailing Name: Not reported Mailing Street: Not reported Mailing City/State/ZipCode: Not reported

Chemical Name: AROMATIC HYDROCARBON OIL - UNLEADED

CAS Number: 64742047
Chemical EHS: Not reported
Chemical Contents: Not reported

Direction Distance Elevation

nce EDR ID Number tition Site Database(s) EPA ID Number

EVERGREEN FS, INC. - FARMTOWN 150 (Continued)

S110152444

Chemical Health Hazards: Not reported Chemical Max Daily Amount(pounds): Not reported Chemical Avg Daily Amount(pounds): Not reported Max Daily Range: Not reported

Year: 2011

Corporate Name: Evergreen FS, Inc. Latitude: Not reported Longitude: Not reported Fire Dept: Not reported LEPC: Not reported Not reported Owner: Owner Phone: Not reported Owner Street: Not reported Owner City/State/ZipCode: Not reported Mailing Name: Not reported Mailing Street: Not reported Mailing City/State/ZipCode: Not reported

Chemical Name: AROMATIC HYDROCARBON OIL

CAS Number: 64742047
Chemical EHS: Not reported
Chemical Contents: Not reported
Chemical Health Hazards: Not reported
Chemical Max Daily Amount(pounds): Not reported
Chemical Avg Daily Amount(pounds): Not reported
Max Daily Range: Not reported

Year: 2011

Corporate Name: Evergreen FS, Inc. Latitude: Not reported Not reported Longitude: Fire Dept: Not reported LEPC: Not reported Owner: Not reported Not reported Owner Phone: Not reported Owner Street: Owner City/State/ZipCode: Not reported Mailing Name: Not reported Mailing Street: Not reported Mailing City/State/ZipCode: Not reported Chemical Name: Kerosene - Fuel Oil CAS Number: 8008-20-6

CAS Number: 6008-20-6
Chemical EHS: Not reported
Chemical Contents: Not reported
Chemical Health Hazards: Not reported
Chemical Max Daily Amount(pounds): Not reported
Chemical Avg Daily Amount(pounds): Not reported
Max Daily Range: Not reported

Year: 2011

Corporate Name: Evergreen FS, Inc.
Latitude: Not reported
Longitude: Not reported
Fire Dept: Not reported
LEPC: Not reported
Owner: Not reported
Owner: Not reported
Not reported
Not reported

Distance Elevation

ion Site Database(s) EPA ID Number

EVERGREEN FS, INC. - FARMTOWN 150 (Continued)

S110152444

EDR ID Number

Owner Street:

Owner City/State/ZipCode:

Mailing Name:

Mailing Street:

Mailing City/State/ZipCode:

Not reported

Not reported

Not reported

Not reported

Not reported

Not reported

Chemical Name: KEROSENE - FUEL OIL

CAS Number: 8008206
Chemical EHS: Not reported
Chemical Contents: Not reported
Chemical Health Hazards: Not reported
Chemical Max Daily Amount(pounds): Not reported
Chemical Avg Daily Amount(pounds): Not reported
Max Daily Range: Not reported

Year: 2011

Corporate Name: Evergreen FS, Inc. Latitude: Not reported Longitude: Not reported Fire Dept: Not reported LEPC: Not reported Not reported Owner: Owner Phone: Not reported Not reported Owner Street: Owner City/State/ZipCode: Not reported Mailing Name: Not reported Mailing Street: Not reported Mailing City/State/ZipCode: Not reported

Chemical Name: KEROSENE-FUEL OIL

CAS Number: 8008-20-6
Chemical EHS: Not reported
Chemical Contents: Not reported
Chemical Health Hazards: Not reported
Chemical Max Daily Amount(pounds): Not reported
Chemical Avg Daily Amount(pounds): Not reported
Max Daily Range: Not reported
Not reported

Year: 2011

Corporate Name: Evergreen FS, Inc. Latitude: Not reported Longitude: Not reported Fire Dept: Not reported LEPC: Not reported Owner: Not reported Owner Phone: Not reported Owner Street: Not reported Owner City/State/ZipCode: Not reported Mailing Name: Not reported Mailing Street: Not reported Mailing City/State/ZipCode: Not reported

Chemical Name: METHYL PARATHION

CAS Number: 298000
Chemical EHS: Not reported
Chemical Contents: Not reported
Chemical Health Hazards: Not reported
Chemical Max Daily Amount(pounds): Not reported
Max Daily Range: Not reported
Not reported
Not reported

Distance Elevation

vation Site Database(s) EPA ID Number

EVERGREEN FS, INC. - FARMTOWN 150 (Continued)

S110152444

EDR ID Number

Year: 2011

Corporate Name: Evergreen FS, Inc. Not reported Latitude: Longitude: Not reported Fire Dept: Not reported LEPC: Not reported Owner: Not reported Owner Phone: Not reported Owner Street: Not reported Owner City/State/ZipCode: Not reported Mailing Name: Not reported Mailing Street: Not reported Mailing City/State/ZipCode: Not reported

Chemical Name: METHYLESTER SOYBEAN OIL

CAS Number: 67784809
Chemical EHS: Not reported
Chemical Contents: Not reported
Chemical Health Hazards: Not reported
Chemical Max Daily Amount(pounds): Not reported
Chemical Avg Daily Amount(pounds): Not reported
Max Daily Range: Not reported

Year: 2011

Corporate Name: Evergreen FS, Inc. Latitude: Not reported Longitude: Not reported Fire Dept: Not reported LEPC: Not reported Owner: Not reported Owner Phone: Not reported Owner Street: Not reported Owner City/State/ZipCode: Not reported Mailing Name: Not reported Mailing Street: Not reported Mailing City/State/ZipCode: Not reported

Chemical Name: PETROLEUM DISTILLATE

CAS Number: 68476346
Chemical EHS: Not reported
Chemical Contents: Not reported
Chemical Health Hazards: Not reported
Chemical Max Daily Amount(pounds): Not reported
Chemical Avg Daily Amount(pounds): Not reported
Max Daily Range: Not reported
Not reported

Year: 2011

Corporate Name: Evergreen FS, Inc. Latitude: Not reported Longitude: Not reported Fire Dept: Not reported LEPC: Not reported Owner: Not reported Owner Phone: Not reported Owner Street: Not reported Owner City/State/ZipCode: Not reported Mailing Name: Not reported Mailing Street: Not reported Mailing City/State/ZipCode: Not reported

Distance

Elevation Site Database(s) EPA ID Number

EVERGREEN FS, INC. - FARMTOWN 150 (Continued)

S110152444

EDR ID Number

Chemical Name: PETROLEUM HYDROCARBON

CAS Number: 64741895
Chemical EHS: Not reported
Chemical Contents: Not reported
Chemical Health Hazards: Not reported
Chemical Max Daily Amount(pounds): Not reported
Chemical Avg Daily Amount(pounds): Not reported
Max Daily Range: Not reported

Year: 2011

Evergreen FS, Inc. Corporate Name: Latitude: Not reported Not reported Longitude: Fire Dept: Not reported LEPC: Not reported Owner: Not reported Owner Phone: Not reported Owner Street: Not reported Owner City/State/ZipCode: Not reported Not reported Mailing Name: Mailing Street: Not reported Mailing City/State/ZipCode: Not reported

Chemical Name: SOLVENT REFINED HYDROTREATED RESIDUAL OIL

CAS Number: 64742570
Chemical EHS: Not reported
Chemical Contents: Not reported
Chemical Health Hazards: Not reported
Chemical Max Daily Amount(pounds): Not reported
Chemical Avg Daily Amount(pounds): Not reported
Max Daily Range: Not reported

Year: 2011

Corporate Name: Evergreen FS, Inc. Latitude: Not reported Not reported Longitude: Fire Dept: Not reported LEPC: Not reported Owner: Not reported Owner Phone: Not reported Owner Street: Not reported Owner City/State/ZipCode: Not reported Mailing Name: Not reported Mailing Street: Not reported Mailing City/State/ZipCode: Not reported Chemical Name: **TERBUFOS** CAS Number: 13071799 Chemical EHS: Not reported **Chemical Contents:** Not reported Chemical Health Hazards: Not reported Chemical Max Daily Amount(pounds): Not reported Chemical Avg Daily Amount(pounds): Not reported Max Daily Range: Not reported

Year: 2011

Corporate Name: Evergreen FS, Inc.
Latitude: Not reported
Longitude: Not reported

MAP FINDINGS Map ID

Direction Distance

EDR ID Number Elevation Site Database(s) **EPA ID Number**

EVERGREEN FS, INC. - FARMTOWN 150 (Continued)

S110152444

Fire Dept: Not reported LEPC: Not reported Not reported Owner: Owner Phone: Not reported Owner Street: Not reported Owner City/State/ZipCode: Not reported Mailing Name: Not reported Mailing Street: Not reported Mailing City/State/ZipCode: Not reported Chemical Name: **TOLUENE** 108883 CAS Number: Not reported Chemical EHS: **Chemical Contents:** Not reported Chemical Health Hazards: Not reported Chemical Max Daily Amount(pounds): Not reported Chemical Avg Daily Amount(pounds): Not reported Max Daily Range: Not reported

Year: 2011

Corporate Name: Evergreen FS, Inc. Latitude: Not reported Longitude: Not reported Fire Dept: Not reported LEPC: Not reported Owner: Not reported Owner Phone: Not reported Owner Street: Not reported Owner City/State/ZipCode: Not reported Mailing Name: Not reported Mailing Street: Not reported Mailing City/State/ZipCode: Not reported

Chemical Name: ATRAZINE (6-CHLORO-N-ETHYL-N-(1-METHYLETHYL)

CAS Number: 1912249 Chemical EHS: Not reported Not reported **Chemical Contents:** Chemical Health Hazards: Not reported Chemical Max Daily Amount(pounds): Not reported Chemical Avg Daily Amount(pounds): Not reported Max Daily Range: Not reported

Year: 2011

Corporate Name: Evergreen FS, Inc. Latitude: Not reported Longitude: Not reported Fire Dept: Not reported LEPC: Not reported Owner: Not reported Owner Phone: Not reported Owner Street: Not reported Owner City/State/ZipCode: Not reported Mailing Name: Not reported Mailing Street: Not reported Mailing City/State/ZipCode: Not reported Chemical Name: **ATRAZINE** 1912-24-9 CAS Number: Chemical EHS: Not reported **Chemical Contents:** Not reported

Distance

Elevation Site Database(s) EPA ID Number

EVERGREEN FS, INC. - FARMTOWN 150 (Continued)

S110152444

EDR ID Number

Chemical Health Hazards: Not reported Chemical Max Daily Amount(pounds): Not reported Chemical Avg Daily Amount(pounds): Not reported Max Daily Range: Not reported

Year: 2011

Corporate Name: Evergreen FS, Inc. Latitude: Not reported Longitude: Not reported Fire Dept: Not reported LEPC: Not reported Not reported Owner: Owner Phone: Not reported Owner Street: Not reported Owner City/State/ZipCode: Not reported Mailing Name: Not reported Mailing Street: Not reported Mailing City/State/ZipCode: Not reported

Chemical Name: CALCIUM CHLORIDE

CAS Number: 10043524
Chemical EHS: Not reported
Chemical Contents: Not reported
Chemical Health Hazards: Not reported
Chemical Max Daily Amount(pounds): Not reported
Chemical Avg Daily Amount(pounds): Not reported
Max Daily Range: Not reported

Year: 2011

Corporate Name: Evergreen FS, Inc. Latitude: Not reported Not reported Longitude: Fire Dept: Not reported LEPC: Not reported Owner: Not reported Not reported Owner Phone: Not reported Owner Street: Owner City/State/ZipCode: Not reported Mailing Name: Not reported Mailing Street: Not reported Mailing City/State/ZipCode: Not reported Chemical Name: **DIMETHOATE** CAS Number: 60-51-5 Chemical EHS: Not reported **Chemical Contents:** Not reported Not reported Chemical Health Hazards: Chemical Max Daily Amount(pounds): Not reported Chemical Avg Daily Amount(pounds): Not reported

Year: 2011

Max Daily Range:

Corporate Name: Evergreen FS, Inc.
Latitude: Not reported
Longitude: Not reported
Fire Dept: Not reported
LEPC: Not reported
Owner: Not reported
Owner: Not reported
Not reported
Not reported
Not reported

Not reported

Direction Distance Elevation

vation Site Database(s) EPA ID Number

EVERGREEN FS, INC. - FARMTOWN 150 (Continued)

S110152444

EDR ID Number

Owner Street:

Owner City/State/ZipCode:

Mailing Name:

Mailing Street:

Mailing City/State/ZipCode:

Mailing City/State/ZipCode:

Chemical Name:

Not reported

Not reported

Not reported

ETHYL - ETHANOL

CAS Number: 64175
Chemical EHS: Not reported
Chemical Contents: Not reported
Chemical Health Hazards: Not reported
Chemical Max Daily Amount(pounds): Not reported
Chemical Avg Daily Amount(pounds): Not reported
Max Daily Range: Not reported

Year: 2011

Corporate Name: Evergreen FS, Inc. Latitude: Not reported Longitude: Not reported Fire Dept: Not reported LEPC: Not reported Not reported Owner: Owner Phone: Not reported Not reported Owner Street: Owner City/State/ZipCode: Not reported Mailing Name: Not reported Mailing Street: Not reported Mailing City/State/ZipCode: Not reported

Chemical Name: ETHYL ALCOHOL (ETHANOL)

CAS Number: 64-17-5
Chemical EHS: Not reported
Chemical Contents: Not reported
Chemical Health Hazards: Not reported
Chemical Max Daily Amount(pounds): Not reported
Chemical Avg Daily Amount(pounds): Not reported
Max Daily Range: Not reported

Year: 2011

Corporate Name: Evergreen FS, Inc. Latitude: Not reported Longitude: Not reported Fire Dept: Not reported LEPC: Not reported Owner: Not reported Owner Phone: Not reported Owner Street: Not reported Owner City/State/ZipCode: Not reported Mailing Name: Not reported Mailing Street: Not reported Mailing City/State/ZipCode: Not reported

Chemical Name: FUEL OIL, NUMBER 2

CAS Number: 68476302
Chemical EHS: Not reported
Chemical Contents: Not reported
Chemical Health Hazards: Not reported
Chemical Max Daily Amount(pounds): Not reported
Chemical Avg Daily Amount(pounds): Not reported
Max Daily Range: Not reported

Distance Elevation

Site Database(s) EPA ID Number

EVERGREEN FS, INC. - FARMTOWN 150 (Continued)

S110152444

EDR ID Number

Year: 2011 Evergreen FS, Inc. Corporate Name: Not reported Latitude: Longitude: Not reported Fire Dept: Not reported LEPC: Not reported Owner: Not reported Owner Phone: Not reported Owner Street: Not reported Owner City/State/ZipCode: Not reported Mailing Name: Not reported Mailing Street: Not reported Mailing City/State/ZipCode: Not reported Chemical Name: **KEROSENE** CAS Number: 8008206 Chemical EHS: Not reported **Chemical Contents:** Not reported Chemical Health Hazards: Not reported Chemical Max Daily Amount(pounds): Not reported Chemical Avg Daily Amount(pounds): Not reported Max Daily Range: Not reported

Year: 2011

Corporate Name: Evergreen FS, Inc. Latitude: Not reported Longitude: Not reported Fire Dept: Not reported LEPC: Not reported Owner: Not reported Owner Phone: Not reported Owner Street: Not reported Owner City/State/ZipCode: Not reported Mailing Name: Not reported Mailing Street: Not reported Mailing City/State/ZipCode: Not reported Chemical Name: Lube Oil CAS Number: 64742-65-0 Chemical EHS: Not reported **Chemical Contents:** Not reported Chemical Health Hazards: Not reported Chemical Max Daily Amount(pounds): Not reported Chemical Avg Daily Amount(pounds): Not reported Max Daily Range: Not reported

Year: 2011

Corporate Name: Evergreen FS, Inc. Latitude: Not reported Longitude: Not reported Fire Dept: Not reported LEPC: Not reported Owner: Not reported Owner Phone: Not reported Owner Street: Not reported Owner City/State/ZipCode: Not reported Mailing Name: Not reported Mailing Street: Not reported Mailing City/State/ZipCode: Not reported

Distance

Elevation Site Database(s) EPA ID Number

EVERGREEN FS, INC. - FARMTOWN 150 (Continued)

S110152444

EDR ID Number

Chemical Name: PETROLEUM DISTILLATE - DIESEL FUEL

CAS Number: 68476346
Chemical EHS: Not reported
Chemical Contents: Not reported
Chemical Health Hazards: Not reported
Chemical Max Daily Amount(pounds): Not reported
Chemical Avg Daily Amount(pounds): Not reported
Max Daily Range: Not reported

Year: 2011

Corporate Name: Evergreen FS, Inc. Not reported Latitude: Longitude: Not reported Fire Dept: Not reported LEPC: Not reported Owner: Not reported Owner Phone: Not reported Owner Street: Not reported Owner City/State/ZipCode: Not reported Mailing Name: Not reported Mailing Street: Not reported Mailing City/State/ZipCode: Not reported

Chemical Name: PETROLEUM HYDROCARBON

CAS Number: 64741895
Chemical EHS: Not reported
Chemical Contents: Not reported
Chemical Health Hazards: Not reported
Chemical Max Daily Amount(pounds): Not reported
Chemical Avg Daily Amount(pounds): Not reported
Max Daily Range: Not reported

Year: 2011

Corporate Name: Evergreen FS, Inc. Latitude: Not reported Not reported Longitude: Fire Dept: Not reported LEPC: Not reported Owner: Not reported Owner Phone: Not reported Owner Street: Not reported Owner City/State/ZipCode: Not reported Mailing Name: Not reported Mailing Street: Not reported Mailing City/State/ZipCode: Not reported

Chemical Name: PETROLEUM HYDROCARBON

CAS Number: 64741895
Chemical EHS: Not reported
Chemical Contents: Not reported
Chemical Health Hazards: Not reported
Chemical Max Daily Amount(pounds): Not reported
Chemical Avg Daily Amount(pounds): Not reported
Max Daily Range: Not reported

Year: 2011

Corporate Name: Evergreen FS, Inc.
Latitude: Not reported
Longitude: Not reported

MAP FINDINGS Map ID

Direction Distance

EDR ID Number Elevation Site Database(s) **EPA ID Number**

EVERGREEN FS, INC. - FARMTOWN 150 (Continued)

S110152444

Fire Dept: Not reported LEPC: Not reported Not reported Owner: Owner Phone: Not reported Owner Street: Not reported Owner City/State/ZipCode: Not reported Mailing Name: Not reported Mailing Street: Not reported Mailing City/State/ZipCode: Not reported

Chemical Name: SOLVENT HEAVY PARAFFINIC DISTILLATE

CAS Number: 64741-88-4 Chemical EHS: Not reported **Chemical Contents:** Not reported Chemical Health Hazards: Not reported Chemical Max Daily Amount(pounds): Not reported Chemical Avg Daily Amount(pounds): Not reported Max Daily Range: Not reported

Year: 2011

Corporate Name: Evergreen FS, Inc. Latitude: Not reported Longitude: Not reported Fire Dept: Not reported LEPC: Not reported Owner: Not reported Owner Phone: Not reported Owner Street: Not reported Owner City/State/ZipCode: Not reported Mailing Name: Not reported Mailing Street: Not reported Mailing City/State/ZipCode: Not reported Chemical Name: **UREA** CAS Number: 57136 Chemical EHS: Not reported Not reported **Chemical Contents:** Chemical Health Hazards: Not reported Not reported Chemical Max Daily Amount(pounds): Chemical Avg Daily Amount(pounds): Not reported Max Daily Range: Not reported

Year: 2011

Corporate Name: Evergreen FS, Inc. Latitude: Not reported Longitude: Not reported Fire Dept: Not reported LEPC: Not reported Owner: Not reported Owner Phone: Not reported Owner Street: Not reported Owner City/State/ZipCode: Not reported Mailing Name: Not reported Mailing Street: Not reported Mailing City/State/ZipCode: Not reported

Chemical Name: Aromatic Hydrocarbon Oil - Unleaded

CAS Number: 64742-04-7 Chemical EHS: Not reported **Chemical Contents:** Not reported

MAP FINDINGS Map ID

Direction Distance

EDR ID Number Elevation Site Database(s) **EPA ID Number**

EVERGREEN FS, INC. - FARMTOWN 150 (Continued)

S110152444

Chemical Health Hazards: Not reported Chemical Max Daily Amount(pounds): Not reported Chemical Avg Daily Amount(pounds): Not reported Max Daily Range: Not reported

2011 Year:

Corporate Name: Evergreen FS, Inc. Latitude: Not reported Longitude: Not reported Fire Dept: Not reported LEPC: Not reported Not reported Owner: Owner Phone: Not reported Owner Street: Not reported Owner City/State/ZipCode: Not reported Mailing Name: Not reported Mailing Street: Not reported Mailing City/State/ZipCode: Not reported

Chemical Name: AROMATIC HYDROCARBON OIL-FS UNLEADED

CAS Number: 64742-04-7 Chemical EHS: Not reported **Chemical Contents:** Not reported Chemical Health Hazards: Not reported Chemical Max Daily Amount(pounds): Not reported Chemical Avg Daily Amount(pounds): Not reported Max Daily Range: Not reported

Year: 2011

Corporate Name: Evergreen FS, Inc. Latitude: Not reported Not reported Longitude: Fire Dept: Not reported LEPC: Not reported Owner: Not reported Not reported Owner Phone: Not reported Owner Street: Owner City/State/ZipCode: Not reported Mailing Name: Not reported Mailing Street: Not reported Mailing City/State/ZipCode: Not reported

Chemical Name: ETHYL ALCOHOL (ETHANOL)

CAS Number: 64175 Chemical EHS: Not reported **Chemical Contents:** Not reported Not reported Chemical Health Hazards: Chemical Max Daily Amount(pounds): Not reported Chemical Avg Daily Amount(pounds): Not reported Max Daily Range: Not reported

2011 Year:

Evergreen FS, Inc. Corporate Name: Latitude: Not reported Longitude: Not reported Fire Dept: Not reported LEPC: Not reported Owner: Not reported Owner Phone: Not reported

Direction Distance Elevation

tance EDR ID Number vation Site Database(s) EPA ID Number

EVERGREEN FS, INC. - FARMTOWN 150 (Continued)

S110152444

Owner Street:

Owner City/State/ZipCode:

Mailing Name:

Mailing Street:

Mailing City/State/ZipCode:

Not reported

Chemical Name: FUEL OIL NUMBER 2

CAS Number: 68476302
Chemical EHS: Not reported
Chemical Contents: Not reported
Chemical Health Hazards: Not reported
Chemical Max Daily Amount(pounds): Not reported
Chemical Avg Daily Amount(pounds): Not reported
Max Daily Range: Not reported

Year: 2011

Corporate Name: Evergreen FS, Inc. Latitude: Not reported Longitude: Not reported Fire Dept: Not reported LEPC: Not reported Not reported Owner: Owner Phone: Not reported Not reported Owner Street: Owner City/State/ZipCode: Not reported Mailing Name: Not reported Mailing Street: Not reported Mailing City/State/ZipCode: Not reported

Chemical Name: HYDROSULFURIZED KEROSINE

CAS Number: 64742810
Chemical EHS: Not reported
Chemical Contents: Not reported
Chemical Health Hazards: Not reported
Chemical Max Daily Amount(pounds): Not reported
Chemical Avg Daily Amount(pounds): Not reported
Max Daily Range: Not reported

Year: 2011

Corporate Name: Evergreen FS, Inc. Latitude: Not reported Longitude: Not reported Fire Dept: Not reported LEPC: Not reported Owner: Not reported Owner Phone: Not reported Owner Street: Not reported Owner City/State/ZipCode: Not reported Mailing Name: Not reported Mailing Street: Not reported Mailing City/State/ZipCode: Not reported Chemical Name: **NUTRALENE** CAS Number: 9011056 Chemical EHS: Not reported **Chemical Contents:** Not reported Chemical Health Hazards: Not reported Chemical Max Daily Amount(pounds): Not reported Chemical Avg Daily Amount(pounds): Not reported Max Daily Range: Not reported

Distance

Elevation Site Database(s) EPA ID Number

EVERGREEN FS, INC. - FARMTOWN 150 (Continued)

S110152444

EDR ID Number

Year: 2011

Corporate Name: Evergreen FS, Inc. Not reported Latitude: Longitude: Not reported Fire Dept: Not reported LEPC: Not reported Owner: Not reported Owner Phone: Not reported Owner Street: Not reported Owner City/State/ZipCode: Not reported Mailing Name: Not reported Mailing Street: Not reported Mailing City/State/ZipCode: Not reported

Chemical Name: PARAQUAT DICHLORIDE

CAS Number: 1910425
Chemical EHS: Not reported
Chemical Contents: Not reported
Chemical Health Hazards: Not reported
Chemical Max Daily Amount(pounds): Not reported
Chemical Avg Daily Amount(pounds): Not reported
Max Daily Range: Not reported

Year: 2011

Corporate Name: Evergreen FS, Inc. Latitude: Not reported Longitude: Not reported Fire Dept: Not reported LEPC: Not reported Owner: Not reported Owner Phone: Not reported Owner Street: Not reported Owner City/State/ZipCode: Not reported Mailing Name: Not reported Mailing Street: Not reported Mailing City/State/ZipCode: Not reported

Chemical Name: PARAQUAT DICHLORIDE

CAS Number: 1910425
Chemical EHS: Not reported
Chemical Contents: Not reported
Chemical Health Hazards: Not reported
Chemical Max Daily Amount(pounds): Not reported
Chemical Avg Daily Amount(pounds): Not reported
Max Daily Range: Not reported
Not reported

Year: 2011

Corporate Name: Evergreen FS, Inc. Latitude: Not reported Longitude: Not reported Fire Dept: Not reported LEPC: Not reported Owner: Not reported Owner Phone: Not reported Owner Street: Not reported Owner City/State/ZipCode: Not reported Mailing Name: Not reported Mailing Street: Not reported Mailing City/State/ZipCode: Not reported

Direction Distance Elevation

ion Site Database(s) EPA ID Number

EVERGREEN FS, INC. - FARMTOWN 150 (Continued)

S110152444

EDR ID Number

PETROLEUM OIL Chemical Name: CAS Number: 64742547 Chemical EHS: Not reported **Chemical Contents:** Not reported Chemical Health Hazards: Not reported Not reported Chemical Max Daily Amount(pounds): Chemical Avg Daily Amount(pounds): Not reported Max Daily Range: Not reported

Year: 2011

Corporate Name: Evergreen FS, Inc. Not reported Latitude: Longitude: Not reported Fire Dept: Not reported LEPC: Not reported Owner: Not reported Owner Phone: Not reported Owner Street: Not reported Owner City/State/ZipCode: Not reported Mailing Name: Not reported Mailing Street: Not reported Mailing City/State/ZipCode: Not reported

Chemical Name: POTASSIUM SALT GLYPHOSATE

CAS Number: 70901121
Chemical EHS: Not reported
Chemical Contents: Not reported
Chemical Health Hazards: Not reported
Chemical Max Daily Amount(pounds): Not reported
Chemical Avg Daily Amount(pounds): Not reported
Max Daily Range: Not reported

Year: 2011

Corporate Name: Evergreen FS, Inc. Latitude: Not reported Not reported Longitude: Fire Dept: Not reported LEPC: Not reported Owner: Not reported Owner Phone: Not reported Owner Street: Not reported Owner City/State/ZipCode: Not reported Mailing Name: Not reported Mailing Street: Not reported Mailing City/State/ZipCode: Not reported

Chemical Name: SODIUM CHLORIDE

CAS Number: 7647145
Chemical EHS: Not reported
Chemical Contents: Not reported
Chemical Health Hazards: Not reported
Chemical Max Daily Amount(pounds): Not reported
Chemical Avg Daily Amount(pounds): Not reported
Max Daily Range: Not reported

Year: 2011

Corporate Name: Evergreen FS, Inc.
Latitude: Not reported
Longitude: Not reported

Direction Distance Elevation

on Site Database(s) EPA ID Number

EVERGREEN FS, INC. - FARMTOWN 150 (Continued)

S110152444

EDR ID Number

Fire Dept: Not reported LEPC: Not reported Not reported Owner: Owner Phone: Not reported Owner Street: Not reported Owner City/State/ZipCode: Not reported Mailing Name: Not reported Mailing Street: Not reported Mailing City/State/ZipCode: Not reported Chemical Name: **TERBUFOS** CAS Number: 13071799 Chemical EHS: Not reported **Chemical Contents:** Not reported Chemical Health Hazards: Not reported Chemical Max Daily Amount(pounds): Not reported Chemical Avg Daily Amount(pounds): Not reported Max Daily Range: Not reported

Year: 2011

Corporate Name: Evergreen FS, Inc. Latitude: Not reported Longitude: Not reported Fire Dept: Not reported LEPC: Not reported Owner: Not reported Owner Phone: Not reported Owner Street: Not reported Owner City/State/ZipCode: Not reported Mailing Name: Not reported Mailing Street: Not reported Mailing City/State/ZipCode: Not reported Chemical Name: **TERBUFOS** CAS Number: 13071799 Chemical EHS: Not reported **Chemical Contents:** Not reported Chemical Health Hazards: Not reported Chemical Max Daily Amount(pounds): Not reported Chemical Avg Daily Amount(pounds): Not reported Max Daily Range: Not reported

Year: 2011

Corporate Name: Evergreen FS, Inc. Latitude: Not reported Longitude: Not reported Fire Dept: Not reported LEPC: Not reported Owner: Not reported Owner Phone: Not reported Owner Street: Not reported Owner City/State/ZipCode: Not reported Mailing Name: Not reported Mailing Street: Not reported Mailing City/State/ZipCode: Not reported Chemical Name: Toulene - Gasoline 108-88-3 CAS Number: Chemical EHS: Not reported **Chemical Contents:** Not reported

Direction Distance Elevation

n Site Database(s) EPA ID Number

EVERGREEN FS, INC. - FARMTOWN 150 (Continued)

S110152444

EDR ID Number

Chemical Health Hazards: Not reported Chemical Max Daily Amount(pounds): Not reported Chemical Avg Daily Amount(pounds): Not reported Max Daily Range: Not reported

Year: 2011

Corporate Name: Evergreen FS, Inc. Latitude: Not reported Longitude: Not reported Fire Dept: Not reported LEPC: Not reported Not reported Owner: Owner Phone: Not reported Owner Street: Not reported Owner City/State/ZipCode: Not reported Mailing Name: Not reported Mailing Street: Not reported Mailing City/State/ZipCode: Not reported

Chemical Name: XYLENE (GASOLINE)

CAS Number: 1330-20-7
Chemical EHS: Not reported
Chemical Contents: Not reported
Chemical Health Hazards: Not reported
Chemical Max Daily Amount(pounds): Not reported
Chemical Avg Daily Amount(pounds): Not reported
Max Daily Range: Not reported

Year: 2011

Corporate Name: Evergreen FS, Inc. Latitude: Not reported Not reported Longitude: Fire Dept: Not reported LEPC: Not reported Owner: Not reported Not reported Owner Phone: Not reported Owner Street: Owner City/State/ZipCode: Not reported Mailing Name: Not reported Mailing Street: Not reported Mailing City/State/ZipCode: Not reported

Chemical Name: XYLENE - GASOLINE

CAS Number: 1330207
Chemical EHS: Not reported
Chemical Contents: Not reported
Chemical Health Hazards: Not reported
Chemical Max Daily Amount(pounds): Not reported
Chemical Avg Daily Amount(pounds): Not reported
Max Daily Range: Not reported

Year: 2011

Corporate Name: Evergreen FS, Inc.
Latitude: Not reported
Longitude: Not reported
Fire Dept: Not reported
LEPC: Not reported
Owner: Not reported
Owner: Not reported
Not reported
Not reported

Direction Distance Elevation

nce EDR ID Number tion Site Database(s) EPA ID Number

EVERGREEN FS, INC. - FARMTOWN 150 (Continued)

S110152444

Owner Street: Not reported Owner City/State/ZipCode: Not reported Mailing Name: Not reported Mailing Street: Not reported Mailing City/State/ZipCode: Not reported Chemical Name: **XYLENE** CAS Number: 1330207 Chemical EHS: Not reported **Chemical Contents:** Not reported Chemical Health Hazards: Not reported Chemical Max Daily Amount(pounds): Not reported Chemical Avg Daily Amount(pounds): Not reported Max Daily Range: Not reported

Year: 2011

Corporate Name: Evergreen FS, Inc. Latitude: Not reported Longitude: Not reported Fire Dept: Not reported LEPC: Not reported Not reported Owner: Owner Phone: Not reported Not reported Owner Street: Owner City/State/ZipCode: Not reported Mailing Name: Not reported Mailing Street: Not reported Mailing City/State/ZipCode: Not reported

Chemical Name: AMMONIUM SULFATE

CAS Number: 7783202
Chemical EHS: Not reported
Chemical Contents: Not reported
Chemical Health Hazards: Not reported
Chemical Max Daily Amount(pounds): Not reported
Chemical Avg Daily Amount(pounds): Not reported
Max Daily Range: Not reported

Year: 2011

Corporate Name: Evergreen FS, Inc. Latitude: Not reported Longitude: Not reported Fire Dept: Not reported LEPC: Not reported Owner: Not reported Owner Phone: Not reported Not reported Owner Street: Owner City/State/ZipCode: Not reported Mailing Name: Not reported Mailing Street: Not reported Mailing City/State/ZipCode: Not reported

Chemical Name: Carbofuran - Furadan Insecticide

CAS Number: 1563-66-2
Chemical EHS: Not reported
Chemical Contents: Not reported
Chemical Health Hazards: Not reported
Chemical Max Daily Amount(pounds): Not reported
Chemical Avg Daily Amount(pounds): Not reported
Max Daily Range: Not reported

Direction Distance Elevation

ration Site Database(s) EPA ID Number

EVERGREEN FS, INC. - FARMTOWN 150 (Continued)

S110152444

EDR ID Number

Year: 2011

Corporate Name: Evergreen FS, Inc. Latitude: Not reported Longitude: Not reported Fire Dept: Not reported LEPC: Not reported Owner: Not reported Owner Phone: Not reported Owner Street: Not reported Owner City/State/ZipCode: Not reported Mailing Name: Not reported Mailing Street: Not reported Mailing City/State/ZipCode: Not reported

Chemical Name: CHLOROTHALONIL

CAS Number: 1897456
Chemical EHS: Not reported
Chemical Contents: Not reported
Chemical Health Hazards: Not reported
Chemical Max Daily Amount(pounds): Not reported
Chemical Avg Daily Amount(pounds): Not reported
Max Daily Range: Not reported

Year: 2011

Corporate Name: Evergreen FS, Inc. Latitude: Not reported Longitude: Not reported Fire Dept: Not reported LEPC: Not reported Owner: Not reported Owner Phone: Not reported Owner Street: Not reported Owner City/State/ZipCode: Not reported Mailing Name: Not reported Mailing Street: Not reported Mailing City/State/ZipCode: Not reported Chemical Name: ETHYL BENZENE

CAS Number: 100414
Chemical EHS: Not reported
Chemical Contents: Not reported
Chemical Health Hazards: Not reported
Chemical Max Daily Amount(pounds): Not reported
Chemical Avg Daily Amount(pounds): Not reported
Max Daily Range: Not reported

Year: 2011

Corporate Name: Evergreen FS, Inc. Latitude: Not reported Longitude: Not reported Fire Dept: Not reported LEPC: Not reported Owner: Not reported Owner Phone: Not reported Owner Street: Not reported Owner City/State/ZipCode: Not reported Mailing Name: Not reported Mailing Street: Not reported Mailing City/State/ZipCode: Not reported

Direction Distance Elevation

n Site Database(s) EPA ID Number

EVERGREEN FS, INC. - FARMTOWN 150 (Continued)

S110152444

EDR ID Number

Chemical Name: FUEL OIL, NUMBER 2

CAS Number: 68476302
Chemical EHS: Not reported
Chemical Contents: Not reported
Chemical Health Hazards: Not reported
Chemical Max Daily Amount(pounds): Not reported
Chemical Avg Daily Amount(pounds): Not reported
Max Daily Range: Not reported

Year: 2011

Corporate Name: Evergreen FS, Inc. Not reported Latitude: Longitude: Not reported Fire Dept: Not reported LEPC: Not reported Owner: Not reported Owner Phone: Not reported Owner Street: Not reported Owner City/State/ZipCode: Not reported Mailing Name: Not reported Mailing Street: Not reported Mailing City/State/ZipCode: Not reported Chemical Name: Glyphosate 1071-83-6 CAS Number: Not reported Chemical EHS: Chemical Contents: Not reported Chemical Health Hazards: Not reported Chemical Max Daily Amount(pounds): Not reported Chemical Avg Daily Amount(pounds): Not reported Max Daily Range: Not reported

Year: 2011

Corporate Name: Evergreen FS, Inc. Latitude: Not reported Not reported Longitude: Fire Dept: Not reported LEPC: Not reported Owner: Not reported Owner Phone: Not reported Owner Street: Not reported Owner City/State/ZipCode: Not reported Mailing Name: Not reported Mailing Street: Not reported Mailing City/State/ZipCode: Not reported

Chemical Name: HEAVY AROMATIC NAPHTHA

CAS Number: 64742945
Chemical EHS: Not reported
Chemical Contents: Not reported
Chemical Health Hazards: Not reported
Chemical Max Daily Amount(pounds): Not reported
Chemical Avg Daily Amount(pounds): Not reported
Max Daily Range: Not reported

Year: 2011

Corporate Name: Evergreen FS, Inc.
Latitude: Not reported
Longitude: Not reported

Distance

Elevation Site Database(s) EPA ID Number

EVERGREEN FS, INC. - FARMTOWN 150 (Continued)

S110152444

EDR ID Number

Fire Dept: Not reported LEPC: Not reported Not reported Owner: Owner Phone: Not reported Owner Street: Not reported Owner City/State/ZipCode: Not reported Mailing Name: Not reported Mailing Street: Not reported Mailing City/State/ZipCode: Not reported

Chemical Name: LIGHT AROMATIC SOLVENT NAPHTHA

CAS Number: 64742956
Chemical EHS: Not reported
Chemical Contents: Not reported
Chemical Health Hazards: Not reported
Chemical Max Daily Amount(pounds): Not reported
Chemical Avg Daily Amount(pounds): Not reported
Max Daily Range: Not reported

Year: 2011

Corporate Name: Evergreen FS, Inc. Latitude: Not reported Longitude: Not reported Fire Dept: Not reported LEPC: Not reported Owner: Not reported Owner Phone: Not reported Owner Street: Not reported Owner City/State/ZipCode: Not reported Mailing Name: Not reported Mailing Street: Not reported Mailing City/State/ZipCode: Not reported

Chemical Name: METHYLENE (UNLEADED)

CAS Number: 1634-04-4
Chemical EHS: Not reported
Chemical Contents: Not reported
Chemical Health Hazards: Not reported
Chemical Max Daily Amount(pounds): Not reported
Chemical Avg Daily Amount(pounds): Not reported
Max Daily Range: Not reported

Year: 2011

Corporate Name: Evergreen FS, Inc. Latitude: Not reported Longitude: Not reported Fire Dept: Not reported LEPC: Not reported Owner: Not reported Owner Phone: Not reported Owner Street: Not reported Owner City/State/ZipCode: Not reported Mailing Name: Not reported Mailing Street: Not reported Mailing City/State/ZipCode: Not reported Chemical Name: **OCTYLNITRATE** CAS Number: 27247967 Chemical EHS: Not reported **Chemical Contents:** Not reported

Distance Elevation

vation Site Database(s) EPA ID Number

EVERGREEN FS, INC. - FARMTOWN 150 (Continued)

S110152444

EDR ID Number

Chemical Health Hazards: Not reported Chemical Max Daily Amount(pounds): Not reported Chemical Avg Daily Amount(pounds): Not reported Max Daily Range: Not reported

Year: 2011

Corporate Name: Evergreen FS, Inc. Latitude: Not reported Longitude: Not reported Fire Dept: Not reported LEPC: Not reported Not reported Owner: Owner Phone: Not reported Owner Street: Not reported Owner City/State/ZipCode: Not reported Mailing Name: Not reported Mailing Street: Not reported Mailing City/State/ZipCode: Not reported

Chemical Name: POTASSIUM CHLORIDE

CAS Number: 7447407
Chemical EHS: Not reported
Chemical Contents: Not reported
Chemical Health Hazards: Not reported
Chemical Max Daily Amount(pounds): Not reported
Chemical Avg Daily Amount(pounds): Not reported
Max Daily Range: Not reported

Year: 2011

Corporate Name: Evergreen FS, Inc. Latitude: Not reported Not reported Longitude: Fire Dept: Not reported LEPC: Not reported Owner: Not reported Not reported Owner Phone: Not reported Owner Street: Owner City/State/ZipCode: Not reported Mailing Name: Not reported Mailing Street: Not reported Mailing City/State/ZipCode: Not reported Chemical Name: **PROPANE** CAS Number: 74986 Chemical EHS: Not reported **Chemical Contents:** Not reported Not reported Chemical Health Hazards: Chemical Max Daily Amount(pounds): Not reported Chemical Avg Daily Amount(pounds): Not reported Max Daily Range: Not reported

Year: 2010

 Corporate Name:
 Evergreen FS, Inc.

 Latitude:
 40.454369999999898

 Longitude:
 -88.968130000000002

Fire Dept: Not reported LEPC: Not reported Owner: Not reported Owner Phone: Not reported

Direction Distance

Elevation Site Database(s) EPA ID Number

EVERGREEN FS, INC. - FARMTOWN 150 (Continued)

S110152444

EDR ID Number

Owner Street:

Owner City/State/ZipCode:

Mailing Name:

Mailing Street:

Mailing City/State/ZipCode:

Not reported

Not reported

Not reported

Not reported

Not reported

Not reported

Chemical Name: NITRAPYRIN (2-CHLORO-6-(TRICHLOROMETHYL)PYRID

CAS Number: 1929824
Chemical EHS: Not reported
Chemical Contents: Not reported
Chemical Health Hazards: Not reported
Chemical Max Daily Amount(pounds): Not reported
Chemical Avg Daily Amount(pounds): Not reported
Max Daily Range: 10,000-99,9999

Year: 2010

 Corporate Name:
 Evergreen FS, Inc.

 Latitude:
 40.454369999999898

 Longitude:
 -88.968130000000002

Fire Dept: Not reported LEPC: Not reported Not reported Owner: Owner Phone: Not reported Not reported Owner Street: Owner City/State/ZipCode: Not reported Mailing Name: Not reported Mailing Street: Not reported Mailing City/State/ZipCode: Not reported Chemical Name: **PROPANE** 74986 CAS Number: Chemical EHS: Not reported **Chemical Contents:** Not reported Chemical Health Hazards: Not reported Chemical Max Daily Amount(pounds): Not reported Chemical Avg Daily Amount(pounds): Not reported 10,000-99,9999 Max Daily Range:

Year: 2010

 Corporate Name:
 Evergreen FS, Inc.

 Latitude:
 40.454369999999898

 Longitude:
 -88.968130000000002

Fire Dept: Not reported LEPC: Not reported Owner: Not reported Owner Phone: Not reported Owner Street: Not reported Owner City/State/ZipCode: Not reported Mailing Name: Not reported Mailing Street: Not reported Mailing City/State/ZipCode: Not reported

Chemical Name: PETROLEUM HYDROCARBON

CAS Number: 64741895
Chemical EHS: Not reported
Chemical Contents: Not reported
Chemical Health Hazards: Not reported
Chemical Max Daily Amount(pounds): Not reported
Chemical Avg Daily Amount(pounds): Not reported
Max Daily Range: 10,000-99,9999

MAP FINDINGS Map ID

Direction Distance

EDR ID Number Elevation Site Database(s) **EPA ID Number**

EVERGREEN FS, INC. - FARMTOWN 150 (Continued)

S110152444

Year: 2010

Corporate Name: Evergreen FS, Inc. 40.454369999999898 Latitude: Longitude: -88.968130000000002

Fire Dept: Not reported LEPC: Not reported Owner: Not reported Owner Phone: Not reported Owner Street: Not reported Owner City/State/ZipCode: Not reported Mailing Name: Not reported Mailing Street: Not reported Mailing City/State/ZipCode: Not reported

Chemical Name: SOLVENT REFINED HEAVY PARAFFINIC DISTILLATE

CAS Number: 64741884 Chemical EHS: Not reported **Chemical Contents:** Not reported Chemical Health Hazards: Not reported Chemical Max Daily Amount(pounds): Not reported Chemical Avg Daily Amount(pounds): Not reported Max Daily Range: 10,000-99,9999

2010 Year:

Corporate Name: Evergreen FS, Inc. 40.454369999999898 Latitude: Longitude: -88.968130000000002

Fire Dept: Not reported LEPC: Not reported Owner: Not reported Owner Phone: Not reported Owner Street: Not reported Owner City/State/ZipCode: Not reported Mailing Name: Not reported Mailing Street: Not reported Mailing City/State/ZipCode: Not reported Chemical Name: NUTRALENE CAS Number: 9011056 Chemical EHS: Not reported **Chemical Contents:** Not reported Chemical Health Hazards: Not reported Chemical Max Daily Amount(pounds): Not reported Chemical Avg Daily Amount(pounds): Not reported Max Daily Range: 10,000-99,9999

2010 Year:

Corporate Name: Evergreen FS, Inc. Latitude: 40.454369999999898 Longitude: -88.968130000000002

Fire Dept: Not reported LEPC: Not reported Owner: Not reported Owner Phone: Not reported Owner Street: Not reported Owner City/State/ZipCode: Not reported Mailing Name: Not reported Mailing Street: Not reported Mailing City/State/ZipCode: Not reported

MAP FINDINGS Map ID

Direction Distance

EDR ID Number Elevation Site Database(s) **EPA ID Number**

EVERGREEN FS, INC. - FARMTOWN 150 (Continued)

S110152444

Chemical Name: 2,4-D 2-ETHYLHEXL ESTER

CAS Number: 1928434 Chemical EHS: Not reported **Chemical Contents:** Not reported Chemical Health Hazards: Not reported Chemical Max Daily Amount(pounds): Not reported Chemical Avg Daily Amount(pounds): Not reported Max Daily Range: 10,000-99,9999

Year: 2010

Corporate Name: Evergreen FS, Inc. 40.454369999999898 Latitude: -88.968130000000002 Longitude:

Fire Dept: Not reported LEPC: Not reported Owner: Not reported Owner Phone: Not reported Owner Street: Not reported Owner City/State/ZipCode: Not reported Not reported Mailing Name: Mailing Street: Not reported Mailing City/State/ZipCode: Not reported

Chemical Name: 1.2.4-TRIMETHYLBENZENE

CAS Number: 95636 Chemical EHS: Not reported **Chemical Contents:** Not reported Chemical Health Hazards: Not reported Chemical Max Daily Amount(pounds): Not reported Chemical Avg Daily Amount(pounds): Not reported Max Daily Range: 10,000-99,9999

Year: 2010

Corporate Name: Evergreen FS, Inc. Latitude: 40.454369999999898 -88.968130000000002 Longitude:

Fire Dept: Not reported LEPC: Not reported Owner: Not reported Not reported Owner Phone: Owner Street: Not reported Owner City/State/ZipCode: Not reported Mailing Name: Not reported Mailing Street: Not reported Mailing City/State/ZipCode: Not reported

Chemical Name: AMMONIUM SULFATE

CAS Number: 7783202 Chemical EHS: Not reported **Chemical Contents:** Not reported Chemical Health Hazards: Not reported Chemical Max Daily Amount(pounds): Not reported Chemical Avg Daily Amount(pounds): Not reported Max Daily Range: 10,000-99,9999

Year: 2010

Corporate Name: Evergreen FS, Inc. Latitude: 40.454369999999898 Longitude: -88.968130000000002

Direction Distance Elevation

evation Site Database(s) EPA ID Number

EVERGREEN FS, INC. - FARMTOWN 150 (Continued)

S110152444

EDR ID Number

Fire Dept: Not reported LEPC: Not reported Not reported Owner: Owner Phone: Not reported Owner Street: Not reported Owner City/State/ZipCode: Not reported Mailing Name: Not reported Mailing Street: Not reported Mailing City/State/ZipCode: Not reported

Chemical Name: LIGHT AROMATIC SOLVENT NAPHTHA

CAS Number: 64742956
Chemical EHS: Not reported
Chemical Contents: Not reported
Chemical Health Hazards: Not reported
Chemical Max Daily Amount(pounds): Not reported
Chemical Avg Daily Amount(pounds): Not reported
Max Daily Range: 10,000-99,9999

Year: 2010

 Corporate Name:
 Evergreen FS, Inc.

 Latitude:
 40.454369999999898

 Longitude:
 -88.968130000000002

Fire Dept: Not reported LEPC: Not reported Owner: Not reported Owner Phone: Not reported Owner Street: Not reported Owner City/State/ZipCode: Not reported Mailing Name: Not reported Mailing Street: Not reported Mailing City/State/ZipCode: Not reported

Chemical Name: POTASSIUM CHLORIDE

CAS Number: 7447407
Chemical EHS: Not reported
Chemical Contents: Not reported
Chemical Health Hazards: Not reported
Chemical Max Daily Amount(pounds): Not reported
Chemical Avg Daily Amount(pounds): Not reported
Max Daily Range: 10,000-99,9999

Year: 2010

 Corporate Name:
 Evergreen FS, Inc.

 Latitude:
 40.454369999999898

 Longitude:
 -88.968130000000002

Fire Dept: Not reported LEPC: Not reported Owner: Not reported Owner Phone: Not reported Owner Street: Not reported Owner City/State/ZipCode: Not reported Mailing Name: Not reported Mailing Street: Not reported Mailing City/State/ZipCode: Not reported

Chemical Name: SODIUM CHLORIDE

CAS Number: 7647145
Chemical EHS: Not reported
Chemical Contents: Not reported

Distance Elevation Site

Site Database(s) EPA ID Number

EVERGREEN FS, INC. - FARMTOWN 150 (Continued)

S110152444

EDR ID Number

Chemical Health Hazards: Not reported Chemical Max Daily Amount(pounds): Not reported Chemical Avg Daily Amount(pounds): Not reported Max Daily Range: 10,000-99,9999

Year: 2010

 Corporate Name:
 Evergreen FS, Inc.

 Latitude:
 40.454369999999898

 Longitude:
 -88.968130000000002

Fire Dept: Not reported LEPC: Not reported Not reported Owner: Owner Phone: Not reported Owner Street: Not reported Owner City/State/ZipCode: Not reported Mailing Name: Not reported Mailing Street: Not reported Mailing City/State/ZipCode: Not reported Chemical Name: **UREA** CAS Number: 57136 Chemical EHS: Not reported **Chemical Contents:** Not reported Chemical Health Hazards: Not reported Chemical Max Daily Amount(pounds): Not reported Chemical Avg Daily Amount(pounds): Not reported 100,000-999,999 Max Daily Range:

Year: 2010

 Corporate Name:
 Evergreen FS, Inc.

 Latitude:
 40.454369999999898

 Longitude:
 -88.968130000000002

Fire Dept: Not reported LEPC: Not reported Owner: Not reported Owner Phone: Not reported Not reported Owner Street: Owner City/State/ZipCode: Not reported Mailing Name: Not reported Mailing Street: Not reported Mailing City/State/ZipCode: Not reported Chemical Name: **TERBUFOS** CAS Number: 13071799 Chemical EHS: Not reported **Chemical Contents:** Not reported Chemical Health Hazards: Not reported Chemical Max Daily Amount(pounds): Not reported Chemical Avg Daily Amount(pounds): Not reported Max Daily Range: 100-999

Year: 2010

 Corporate Name:
 Evergreen FS, Inc.

 Latitude:
 40.454369999999988

 Longitude:
 -88.968130000000002

Fire Dept: Not reported LEPC: Not reported Owner: Not reported Owner: Not reported Owner Phone: Not reported

Direction Distance

Elevation Site Database(s) EPA ID Number

EVERGREEN FS, INC. - FARMTOWN 150 (Continued)

S110152444

EDR ID Number

Owner Street:

Owner City/State/ZipCode:

Mailing Name:

Mailing Street:

Mailing City/State/ZipCode:

Not reported

Not reported

Not reported

Not reported

Not reported

Not reported

Chemical Name: 1-AMINOMETHANAMIDE DIHYROGEN

CAS Number: 21351393
Chemical EHS: Not reported
Chemical Contents: Not reported
Chemical Health Hazards: Not reported
Chemical Max Daily Amount(pounds): Not reported
Chemical Avg Daily Amount(pounds): Not reported
Max Daily Range: 10,000-99,9999

Year: 2010

 Corporate Name:
 Evergreen FS, Inc.

 Latitude:
 40.454369999999898

 Longitude:
 -88.968130000000002

Fire Dept: Not reported LEPC: Not reported Not reported Owner: Owner Phone: Not reported Not reported Owner Street: Owner City/State/ZipCode: Not reported Mailing Name: Not reported Mailing Street: Not reported Mailing City/State/ZipCode: Not reported Chemical Name: **CARBOFURAN** 1563662 CAS Number: Chemical EHS: Not reported Not reported **Chemical Contents:** Chemical Health Hazards: Not reported Chemical Max Daily Amount(pounds): Not reported Chemical Avg Daily Amount(pounds): Not reported 100-999 Max Daily Range:

Year: 2010

 Corporate Name:
 Evergreen FS, Inc.

 Latitude:
 40.454369999999898

 Longitude:
 -88.968130000000002

Fire Dept: Not reported LEPC: Not reported Owner: Not reported Owner Phone: Not reported Owner Street: Not reported Owner City/State/ZipCode: Not reported Mailing Name: Not reported Mailing Street: Not reported Mailing City/State/ZipCode: Not reported

Chemical Name: ETHYLENE GLYCOL

CAS Number: 107211
Chemical EHS: Not reported
Chemical Contents: Not reported
Chemical Health Hazards: Not reported
Chemical Max Daily Amount(pounds): Not reported
Chemical Avg Daily Amount(pounds): Not reported
Max Daily Range: 10,000-99,9999

Distance Elevation Site

Year:

on Site Database(s) EPA ID Number

EVERGREEN FS, INC. - FARMTOWN 150 (Continued)

2010

 Corporate Name:
 Evergreen FS, Inc.

 Latitude:
 40.454369999999898

 Longitude:
 -88.968130000000002

Fire Dept: Not reported LEPC: Not reported Owner: Not reported Owner Phone: Not reported Owner Street: Not reported Owner City/State/ZipCode: Not reported Mailing Name: Not reported Not reported Mailing Street: Mailing City/State/ZipCode: Not reported Chemical Name: **SULFUR** 7704349 CAS Number: Chemical EHS: Not reported **Chemical Contents:** Not reported Chemical Health Hazards: Not reported Chemical Max Daily Amount(pounds): Not reported Chemical Avg Daily Amount(pounds): Not reported Max Daily Range: 10,000-99,9999

Year: 2010

 Corporate Name:
 Evergreen FS, Inc.

 Latitude:
 40.454369999999988

 Longitude:
 -88.968130000000002

Fire Dept: Not reported LEPC: Not reported Owner: Not reported Owner Phone: Not reported Owner Street: Not reported Owner City/State/ZipCode: Not reported Mailing Name: Not reported Mailing Street: Not reported Mailing City/State/ZipCode: Not reported

Chemical Name: PARAQUAT DICHLORIDE

CAS Number: 1910425
Chemical EHS: Not reported
Chemical Contents: Not reported
Chemical Health Hazards: Not reported
Chemical Max Daily Amount(pounds): Not reported
Chemical Avg Daily Amount(pounds): Not reported
Max Daily Range: 0-99

Year: 2009

 Corporate Name:
 Evergreen FS, Inc.

 Latitude:
 40.454369999999898

 Longitude:
 -88.968130000000002

Fire Dept: Not reported LEPC: Not reported Owner: Not reported Owner Phone: Not reported Owner Street: Not reported Owner City/State/ZipCode: Not reported Mailing Name: Not reported Mailing Street: Not reported Mailing City/State/ZipCode: Not reported

S110152444

EDR ID Number

Distance

Elevation Site Database(s) EPA ID Number

EVERGREEN FS, INC. - FARMTOWN 150 (Continued)

S110152444

EDR ID Number

Chemical Name: SATURATED HYDROCARBONS

CAS Number: 86290815
Chemical EHS: Not reported
Chemical Contents: Not reported
Chemical Health Hazards: Not reported
Chemical Max Daily Amount(pounds): Not reported
Chemical Avg Daily Amount(pounds): Not reported
Max Daily Range: 100,000 - 999,999

Year: 2009

 Corporate Name:
 Evergreen FS, Inc.

 Latitude:
 40.454369999999898

 Longitude:
 -88.968130000000002

Fire Dept: Not reported LEPC: Not reported Owner: Not reported Owner Phone: Not reported Owner Street: Not reported Owner City/State/ZipCode: Not reported Mailing Name: Not reported Mailing Street: Not reported Mailing City/State/ZipCode: Not reported Chemical Name: **KEROSENE** CAS Number: 8008206 Chemical EHS: Not reported Chemical Contents: Not reported Chemical Health Hazards: Not reported Chemical Max Daily Amount(pounds): Not reported Chemical Avg Daily Amount(pounds): Not reported Max Daily Range: 100,000 - 999,999

Year: 2009

 Corporate Name:
 Evergreen FS, Inc.

 Latitude:
 40.454369999999898

 Longitude:
 -88.968130000000002

Fire Dept: Not reported LEPC: Not reported Owner: Not reported Owner Phone: Not reported Owner Street: Not reported Owner City/State/ZipCode: Not reported Mailing Name: Not reported Mailing Street: Not reported Mailing City/State/ZipCode: Not reported Chemical Name: **GASOLINE** CAS Number: 8006619 Chemical EHS: Not reported **Chemical Contents:** Not reported Chemical Health Hazards: Not reported Chemical Max Daily Amount(pounds): Not reported Chemical Avg Daily Amount(pounds): Not reported Max Daily Range: 100,000 - 999,999

Year: 2009

 Corporate Name:
 Evergreen FS, Inc.

 Latitude:
 40.454369999999898

 Longitude:
 -88.968130000000002

Direction Distance

Elevation Site Database(s) EPA ID Number

EVERGREEN FS, INC. - FARMTOWN 150 (Continued)

S110152444

EDR ID Number

Fire Dept: Not reported LEPC: Not reported Not reported Owner: Owner Phone: Not reported Owner Street: Not reported Owner City/State/ZipCode: Not reported Mailing Name: Not reported Mailing Street: Not reported Mailing City/State/ZipCode: Not reported Chemical Name: ETHYLENE GLYCOL

CAS Number: 107211
Chemical EHS: Not reported
Chemical Contents: Not reported
Chemical Health Hazards: Not reported
Chemical Max Daily Amount(pounds): Not reported
Chemical Avg Daily Amount(pounds): Not reported
Max Daily Range: 10,000 - 99,999

Year: 2009

 Corporate Name:
 Evergreen FS, Inc.

 Latitude:
 40.454369999999898

 Longitude:
 -88.968130000000002

Fire Dept: Not reported LEPC: Not reported Owner: Not reported Owner Phone: Not reported Owner Street: Not reported Owner City/State/ZipCode: Not reported Not reported Mailing Name: Mailing Street: Not reported Mailing City/State/ZipCode: Not reported

Chemical Name: SOLVENT REFINED HEAVY PARAFFINIC DISTILLATE

CAS Number: 64741884
Chemical EHS: Not reported
Chemical Contents: Not reported
Chemical Health Hazards: Not reported
Chemical Max Daily Amount(pounds): Not reported
Chemical Avg Daily Amount(pounds): Not reported
Max Daily Range: 10,000 - 99,999

Year: 2009

 Corporate Name:
 Evergreen FS, Inc.

 Latitude:
 40.454369999999898

 Longitude:
 -88.968130000000002

Fire Dept: Not reported LEPC: Not reported Owner: Not reported Owner Phone: Not reported Owner Street: Not reported Owner City/State/ZipCode: Not reported Mailing Name: Not reported Mailing Street: Not reported Mailing City/State/ZipCode: Not reported

Chemical Name: CALCIUM CHLORIDE

CAS Number: 10043524
Chemical EHS: Not reported
Chemical Contents: Not reported

Direction Distance Elevation

ation Site Database(s) EPA ID Number

EVERGREEN FS, INC. - FARMTOWN 150 (Continued)

S110152444

EDR ID Number

Chemical Health Hazards: Not reported
Chemical Max Daily Amount(pounds): Not reported
Chemical Avg Daily Amount(pounds): Not reported
Max Daily Range: 10,000 - 99,999

Year: 2009

 Corporate Name:
 Evergreen FS, Inc.

 Latitude:
 40.454369999999898

 Longitude:
 -88.968130000000002

Fire Dept: Not reported LEPC: Not reported Not reported Owner: Owner Phone: Not reported Owner Street: Not reported Owner City/State/ZipCode: Not reported Mailing Name: Not reported Mailing Street: Not reported Mailing City/State/ZipCode: Not reported

Chemical Name: ISOPROPYLAMINE SALT OF GLYPHOSATE

CAS Number: 38641940
Chemical EHS: Not reported
Chemical Contents: Not reported
Chemical Health Hazards: Not reported
Chemical Max Daily Amount(pounds): Not reported
Chemical Avg Daily Amount(pounds): Not reported
Max Daily Range: 10,000 - 99,999

Year: 2009

 Corporate Name:
 Evergreen FS, Inc.

 Latitude:
 40.454369999999898

 Longitude:
 -88.968130000000002

Fire Dept: Not reported LEPC: Not reported Owner: Not reported Not reported Owner Phone: Not reported Owner Street: Owner City/State/ZipCode: Not reported Mailing Name: Not reported Mailing Street: Not reported Mailing City/State/ZipCode: Not reported

Chemical Name: PETROLEUM DISTILATES

CAS Number: 64742650
Chemical EHS: Not reported
Chemical Contents: Not reported
Chemical Health Hazards: Not reported
Chemical Max Daily Amount(pounds): Not reported
Chemical Avg Daily Amount(pounds): Not reported

Max Daily Range: 1,000,000 - 9,999,999

Year: 2009

 Corporate Name:
 Evergreen FS, Inc.

 Latitude:
 40.454369999999898

 Longitude:
 -88.968130000000002

Fire Dept: Not reported LEPC: Not reported Owner: Not reported Owner Phone: Not reported

Direction Distance Elevation

vation Site Database(s) EPA ID Number

EVERGREEN FS, INC. - FARMTOWN 150 (Continued)

S110152444

EDR ID Number

Owner Street:

Owner City/State/ZipCode:

Mailing Name:

Mailing Street:

Mailing City/State/ZipCode:

Not reported

Not reported

Not reported

Not reported

Not reported

Not reported

Chemical Name: HYDROSULFURIZED KEROSINE

CAS Number: 64742810
Chemical EHS: Not reported
Chemical Contents: Not reported
Chemical Health Hazards: Not reported
Chemical Max Daily Amount(pounds): Not reported
Chemical Avg Daily Amount(pounds): Not reported
Max Daily Range: 100,000 - 999,999

Year: 2009

 Corporate Name:
 Evergreen FS, Inc.

 Latitude:
 40.454369999999988

 Longitude:
 -88.968130000000002

Fire Dept: Not reported LEPC: Not reported Not reported Owner: Owner Phone: Not reported Not reported Owner Street: Owner City/State/ZipCode: Not reported Mailing Name: Not reported Mailing Street: Not reported Mailing City/State/ZipCode: Not reported

Chemical Name: FUEL OIL, NUMBER 2

CAS Number: 68476302
Chemical EHS: Not reported
Chemical Contents: Not reported
Chemical Health Hazards: Not reported
Chemical Max Daily Amount(pounds): Not reported
Chemical Avg Daily Amount(pounds): Not reported

Max Daily Range: 1,000,000 - 9,999,999

Year: 2009

 Corporate Name:
 Evergreen FS, Inc.

 Latitude:
 40.454369999999898

 Longitude:
 -88.968130000000002

Fire Dept: Not reported LEPC: Not reported Owner: Not reported Owner Phone: Not reported Not reported Owner Street: Owner City/State/ZipCode: Not reported Mailing Name: Not reported Mailing Street: Not reported Mailing City/State/ZipCode: Not reported

Chemical Name: PARAQUAT DICHLORIDE

CAS Number: 1910425
Chemical EHS: Not reported
Chemical Contents: Not reported
Chemical Health Hazards: Not reported
Chemical Max Daily Amount(pounds): Not reported
Chemical Avg Daily Amount(pounds): Not reported
Max Daily Range: 100 - 999

MAP FINDINGS Map ID Direction

Distance

EDR ID Number Elevation Site Database(s) **EPA ID Number**

EVERGREEN FS, INC. - FARMTOWN 150 (Continued)

S110152444

Year: 2009

Corporate Name: Evergreen FS, Inc. 40.454369999999898 Latitude: Longitude: -88.968130000000002

Fire Dept: Not reported LEPC: Not reported Owner: Not reported Owner Phone: Not reported Owner Street: Not reported Owner City/State/ZipCode: Not reported Mailing Name: Not reported Mailing Street: Not reported Mailing City/State/ZipCode: Not reported Chemical Name: **TOLUENE** CAS Number: 108883 Chemical EHS: Not reported **Chemical Contents:** Not reported Chemical Health Hazards: Not reported Chemical Max Daily Amount(pounds): Not reported Chemical Avg Daily Amount(pounds): Not reported Max Daily Range: 10,000 - 99,999

2009 Year:

Corporate Name: Evergreen FS, Inc. 40.454369999999898 Latitude: Longitude: -88.968130000000002

Fire Dept: Not reported LEPC: Not reported Owner: Not reported Owner Phone: Not reported Owner Street: Not reported Owner City/State/ZipCode: Not reported Mailing Name: Not reported Mailing Street: Not reported Mailing City/State/ZipCode: Not reported

Chemical Name: AROMATIC HYDROCARBON OIL

CAS Number: 64742047 Chemical EHS: Not reported **Chemical Contents:** Not reported Chemical Health Hazards: Not reported Chemical Max Daily Amount(pounds): Not reported Chemical Avg Daily Amount(pounds): Not reported Max Daily Range: 10,000 - 99,999

2009 Year:

Corporate Name: Evergreen FS, Inc. Latitude: 40.454369999999898 Longitude: -88.968130000000002

Fire Dept: Not reported LEPC: Not reported Owner: Not reported Owner Phone: Not reported Owner Street: Not reported Owner City/State/ZipCode: Not reported Mailing Name: Not reported Mailing Street: Not reported Mailing City/State/ZipCode: Not reported

Distance Elevation

Database(s) EPA ID Number

EVERGREEN FS, INC. - FARMTOWN 150 (Continued)

S110152444

EDR ID Number

Chemical Name: **XYLENE** 1330207 CAS Number: Chemical EHS: Not reported **Chemical Contents:** Not reported Chemical Health Hazards: Not reported Not reported Chemical Max Daily Amount(pounds): Chemical Avg Daily Amount(pounds): Not reported 10,000 - 99,999 Max Daily Range:

Year: 2009

 Corporate Name:
 Evergreen FS, Inc.

 Latitude:
 40.454369999999898

 Longitude:
 -88.968130000000002

Fire Dept: Not reported LEPC: Not reported Owner: Not reported Owner Phone: Not reported Owner Street: Not reported Owner City/State/ZipCode: Not reported Mailing Name: Not reported Mailing Street: Not reported Mailing City/State/ZipCode: Not reported Chemical Name: **TERBUFOS** CAS Number: 13071799 Chemical EHS: Not reported Chemical Contents: Not reported Chemical Health Hazards: Not reported Chemical Max Daily Amount(pounds): Not reported Chemical Avg Daily Amount(pounds): Not reported Max Daily Range: 100 - 999

Year: 2009

 Corporate Name:
 Evergreen FS, Inc.

 Latitude:
 40.454369999999898

 Longitude:
 -88.968130000000002

Fire Dept: Not reported LEPC: Not reported Owner: Not reported Owner Phone: Not reported Owner Street: Not reported Owner City/State/ZipCode: Not reported Mailing Name: Not reported Mailing Street: Not reported Mailing City/State/ZipCode: Not reported

Chemical Name: SODIUM CHLORIDE

CAS Number: 7647145
Chemical EHS: Not reported
Chemical Contents: Not reported
Chemical Health Hazards: Not reported
Chemical Max Daily Amount(pounds): Not reported
Chemical Avg Daily Amount(pounds): Not reported
Max Daily Range: 10,000 - 99,999

Year: 2009

 Corporate Name:
 Evergreen FS, Inc.

 Latitude:
 40.454369999999898

 Longitude:
 -88.968130000000002

MAP FINDINGS Map ID

Direction Distance

EDR ID Number Elevation Site Database(s) **EPA ID Number**

EVERGREEN FS, INC. - FARMTOWN 150 (Continued)

S110152444

Fire Dept: Not reported LEPC: Not reported Not reported Owner: Owner Phone: Not reported Owner Street: Not reported Owner City/State/ZipCode: Not reported Mailing Name: Not reported Mailing Street: Not reported Mailing City/State/ZipCode: Not reported Chemical Name: **PROPANE** 74986 CAS Number: Chemical EHS: Not reported **Chemical Contents:** Not reported Chemical Health Hazards: Not reported Chemical Max Daily Amount(pounds): Not reported Chemical Avg Daily Amount(pounds): Not reported 10,000 - 99,999 Max Daily Range:

Year: 2009

Corporate Name: Evergreen FS, Inc. 40.454369999999898 Latitude: -88.968130000000002 Longitude:

Fire Dept: Not reported LEPC: Not reported Owner: Not reported Owner Phone: Not reported Owner Street: Not reported Owner City/State/ZipCode: Not reported Mailing Name: Not reported Mailing Street: Not reported Mailing City/State/ZipCode: Not reported

Chemical Name: METHYLESTER SOYBEAN OIL

CAS Number: 67784809 Chemical EHS: Not reported **Chemical Contents:** Not reported Chemical Health Hazards: Not reported Chemical Max Daily Amount(pounds): Not reported Chemical Avg Daily Amount(pounds): Not reported Max Daily Range: 10,000 - 99,999

Year: 2009

Corporate Name: Evergreen FS, Inc. Latitude: 40.454369999999898 -88.968130000000002 Longitude:

Fire Dept: Not reported LEPC: Not reported Owner: Not reported Owner Phone: Not reported Owner Street: Not reported Owner City/State/ZipCode: Not reported Mailing Name: Not reported Mailing Street: Not reported Mailing City/State/ZipCode: Not reported

Chemical Name: PETROLEUM HYDROCARBON

CAS Number: 64741895 Chemical EHS: Not reported **Chemical Contents:** Not reported

Distance Elevation

ion Site Database(s) EPA ID Number

EVERGREEN FS, INC. - FARMTOWN 150 (Continued)

S110152444

EDR ID Number

Chemical Health Hazards: Not reported Chemical Max Daily Amount(pounds): Not reported Chemical Avg Daily Amount(pounds): Not reported

Max Daily Range: 1,000,000 - 9,999,999

Year: 2009

 Corporate Name:
 Evergreen FS, Inc.

 Latitude:
 40.454369999999898

 Longitude:
 -88.968130000000002

Fire Dept: Not reported LEPC: Not reported Not reported Owner: Owner Phone: Not reported Owner Street: Not reported Owner City/State/ZipCode: Not reported Mailing Name: Not reported Mailing Street: Not reported Mailing City/State/ZipCode: Not reported

Chemical Name: ETHYL ALCOHOL (ETHANOL)

CAS Number: 64175
Chemical EHS: Not reported
Chemical Contents: Not reported
Chemical Health Hazards: Not reported
Chemical Max Daily Amount(pounds): Not reported
Chemical Avg Daily Amount(pounds): Not reported
Max Daily Range: 10,000 - 99,999

Year: 2009

 Corporate Name:
 Evergreen FS, Inc.

 Latitude:
 40.454369999999898

 Longitude:
 -88.968130000000002

Fire Dept: Not reported LEPC: Not reported Owner: Not reported Not reported Owner Phone: Not reported Owner Street: Owner City/State/ZipCode: Not reported Mailing Name: Not reported Mailing Street: Not reported Mailing City/State/ZipCode: Not reported

Chemical Name: METHYL PARATHION

CAS Number: 298000
Chemical EHS: Not reported
Chemical Contents: Not reported
Chemical Health Hazards: Not reported
Chemical Max Daily Amount(pounds): Not reported
Chemical Avg Daily Amount(pounds): Not reported
Max Daily Range: 100 - 999

Year: 2009

 Corporate Name:
 Evergreen FS, Inc.

 Latitude:
 40.454369999999898

 Longitude:
 -88.968130000000002

Fire Dept: Not reported LEPC: Not reported Owner: Not reported Owner Phone: Not reported

Distance Elevation

tion Site Database(s) EPA ID Number

EVERGREEN FS, INC. - FARMTOWN 150 (Continued)

S110152444

EDR ID Number

Owner Street: Not reported Owner City/State/ZipCode: Not reported Mailing Name: Not reported Mailing Street: Not reported Mailing City/State/ZipCode: Not reported PETROLEUM OIL Chemical Name: CAS Number: 64742547 Chemical EHS: Not reported **Chemical Contents:** Not reported Chemical Health Hazards: Not reported Chemical Max Daily Amount(pounds): Not reported Chemical Avg Daily Amount(pounds): Not reported Max Daily Range: 10,000 - 99,999

Year: 2009

 Corporate Name:
 Evergreen FS, Inc.

 Latitude:
 40.454369999999988

 Longitude:
 -88.968130000000002

Fire Dept: Not reported LEPC: Not reported Not reported Owner: Owner Phone: Not reported Not reported Owner Street: Owner City/State/ZipCode: Not reported Mailing Name: Not reported Mailing Street: Not reported Mailing City/State/ZipCode: Not reported

Chemical Name: AMMONIUM SULFATE

CAS Number: 7783202
Chemical EHS: Not reported
Chemical Contents: Not reported
Chemical Health Hazards: Not reported
Chemical Max Daily Amount(pounds): Not reported
Chemical Avg Daily Amount(pounds): Not reported
Max Daily Range: 10,000 - 99,999

Year: 2009

 Corporate Name:
 Evergreen FS, Inc.

 Latitude:
 40.454369999999898

 Longitude:
 -88.968130000000002

Fire Dept: Not reported LEPC: Not reported Owner: Not reported Owner Phone: Not reported Not reported Owner Street: Owner City/State/ZipCode: Not reported Mailing Name: Not reported Mailing Street: Not reported Mailing City/State/ZipCode: Not reported

Chemical Name: MAGNESIUM CHLORIDE

CAS Number: 7786303
Chemical EHS: Not reported
Chemical Contents: Not reported
Chemical Health Hazards: Not reported
Chemical Max Daily Amount(pounds): Not reported
Chemical Avg Daily Amount(pounds): Not reported
Max Daily Range: 10,000 - 99,999

MAP FINDINGS Map ID

Direction Distance

EDR ID Number Elevation Site Database(s) **EPA ID Number**

EVERGREEN FS, INC. - FARMTOWN 150 (Continued)

S110152444

Year: 2009

Corporate Name: Evergreen FS, Inc. 40.454369999999898 Latitude: Longitude: -88.968130000000002

Fire Dept: Not reported LEPC: Not reported Owner: Not reported Owner Phone: Not reported Owner Street: Not reported Owner City/State/ZipCode: Not reported Mailing Name: Not reported Mailing Street: Not reported Mailing City/State/ZipCode: Not reported

Chemical Name: PETROLEUM LUBE OIL

CAS Number: 64742650 Chemical EHS: Not reported **Chemical Contents:** Not reported Chemical Health Hazards: Not reported Chemical Max Daily Amount(pounds): Not reported Chemical Avg Daily Amount(pounds): Not reported Max Daily Range: 10,000 - 99,999

2009 Year:

Corporate Name: Evergreen FS, Inc. 40.454369999999898 Latitude: Longitude: -88.968130000000002

Fire Dept: Not reported LEPC: Not reported Owner: Not reported Owner Phone: Not reported Owner Street: Not reported Owner City/State/ZipCode: Not reported Mailing Name: Not reported Mailing Street: Not reported Mailing City/State/ZipCode: Not reported

Chemical Name: 1,2,4-TRIMETHYLBENZENE

CAS Number: 95636 Chemical EHS: Not reported **Chemical Contents:** Not reported Not reported Chemical Health Hazards: Chemical Max Daily Amount(pounds): Not reported Chemical Avg Daily Amount(pounds): Not reported Max Daily Range: 10,000 - 99,999

2009 Year:

Corporate Name: Evergreen FS, Inc. Latitude: 40.454369999999898 -88.968130000000002 Longitude:

Fire Dept: Not reported LEPC: Not reported Owner: Not reported Owner Phone: Not reported Owner Street: Not reported Owner City/State/ZipCode: Not reported Mailing Name: Not reported Mailing Street: Not reported Mailing City/State/ZipCode: Not reported

Distance Elevation

n Site Database(s) EPA ID Number

EVERGREEN FS, INC. - FARMTOWN 150 (Continued)

S110152444

EDR ID Number

ETHYL BENZENE Chemical Name: CAS Number: 100414 Chemical EHS: Not reported **Chemical Contents:** Not reported Chemical Health Hazards: Not reported Chemical Max Daily Amount(pounds): Not reported Chemical Avg Daily Amount(pounds): Not reported 10,000 - 99,999 Max Daily Range:

Year: 2009

 Corporate Name:
 Evergreen FS, Inc.

 Latitude:
 40.454369999999898

 Longitude:
 -88.968130000000002

Fire Dept: Not reported LEPC: Not reported Owner: Not reported Owner Phone: Not reported Owner Street: Not reported Owner City/State/ZipCode: Not reported Not reported Mailing Name: Mailing Street: Not reported Mailing City/State/ZipCode: Not reported

Chemical Name: PHOSPHORIC ACID

CAS Number: 7664382
Chemical EHS: Not reported
Chemical Contents: Not reported
Chemical Health Hazards: Not reported
Chemical Max Daily Amount(pounds): Not reported
Chemical Avg Daily Amount(pounds): Not reported
Max Daily Range: 10,000 - 99,999

Year: 2009

 Corporate Name:
 Evergreen FS, Inc.

 Latitude:
 40.454369999999898

 Longitude:
 -88.968130000000002

Fire Dept: Not reported LEPC: Not reported Owner: Not reported Owner Phone: Not reported Owner Street: Not reported Owner City/State/ZipCode: Not reported Mailing Name: Not reported Mailing Street: Not reported Mailing City/State/ZipCode: Not reported Chemical Name: **CARBOFURAN** CAS Number: 1563662 Chemical EHS: Not reported **Chemical Contents:** Not reported Chemical Health Hazards: Not reported Chemical Max Daily Amount(pounds): Not reported Chemical Avg Daily Amount(pounds): Not reported

Year: 2009

Max Daily Range:

 Corporate Name:
 Evergreen FS, Inc.

 Latitude:
 40.454369999999898

 Longitude:
 -88.968130000000002

100 - 999

Direction Distance

Elevation Site Database(s) EPA ID Number

EVERGREEN FS, INC. - FARMTOWN 150 (Continued)

S110152444

EDR ID Number

Fire Dept: Not reported LEPC: Not reported Not reported Owner: Owner Phone: Not reported Owner Street: Not reported Owner City/State/ZipCode: Not reported Mailing Name: Not reported Mailing Street: Not reported Mailing City/State/ZipCode: Not reported

Chemical Name: NITRAPYRIN (2-CHLORO-6-(TRICHLOROMETHYL)PYRID

CAS Number: 1929824
Chemical EHS: Not reported
Chemical Contents: Not reported
Chemical Health Hazards: Not reported
Chemical Max Daily Amount(pounds): Not reported
Chemical Avg Daily Amount(pounds): Not reported
Max Daily Range: 10,000 - 99,999

Year: 2008

 Corporate Name:
 Evergreen FS, Inc.

 Latitude:
 40.454369999999898

 Longitude:
 -88.968130000000002

Fire Dept: Not reported LEPC: Not reported Owner: Not reported Owner Phone: Not reported Owner Street: Not reported Owner City/State/ZipCode: Not reported Not reported Mailing Name: Mailing Street: Not reported Mailing City/State/ZipCode: Not reported

Chemical Name: ATRAZINE (6-CHLORO-N-ETHYL-N-(1-METHYLETHYL)

CAS Number: 1912249
Chemical EHS: Not reported
Chemical Contents: Not reported
Chemical Health Hazards: Not reported
Chemical Max Daily Amount(pounds): Not reported
Chemical Avg Daily Amount(pounds): Not reported
Max Daily Range: Not reported
10,000 - 99,999

Year: 2008

 Corporate Name:
 Evergreen FS, Inc.

 Latitude:
 40.454369999999898

 Longitude:
 -88.968130000000002

Fire Dept: Not reported LEPC: Not reported Owner: Not reported Owner Phone: Not reported Owner Street: Not reported Owner City/State/ZipCode: Not reported Mailing Name: Not reported Mailing Street: Not reported Mailing City/State/ZipCode: Not reported Chemical Name: **PROPANE** CAS Number: 74986 Chemical EHS: Not reported **Chemical Contents:** Not reported

Distance Elevation

on Site Database(s) EPA ID Number

EVERGREEN FS, INC. - FARMTOWN 150 (Continued)

S110152444

EDR ID Number

Chemical Health Hazards: Not reported
Chemical Max Daily Amount(pounds): Not reported
Chemical Avg Daily Amount(pounds): Not reported
Max Daily Range: 10,000 - 99,999

Year: 2008

 Corporate Name:
 Evergreen FS, Inc.

 Latitude:
 40.454369999999898

 Longitude:
 -88.968130000000002

Fire Dept: Not reported LEPC: Not reported Not reported Owner: Owner Phone: Not reported Owner Street: Not reported Owner City/State/ZipCode: Not reported Mailing Name: Not reported Mailing Street: Not reported Mailing City/State/ZipCode: Not reported

Chemical Name: POTASSIUM SALT GLYPHOSATE

CAS Number: 70901121
Chemical EHS: Not reported
Chemical Contents: Not reported
Chemical Health Hazards: Not reported
Chemical Max Daily Amount(pounds): Not reported
Chemical Avg Daily Amount(pounds): Not reported
Max Daily Range: 10,000 - 99,999

Year: 2008

 Corporate Name:
 Evergreen FS, Inc.

 Latitude:
 40.454369999999898

 Longitude:
 -88.968130000000002

Fire Dept: Not reported LEPC: Not reported Owner: Not reported Not reported Owner Phone: Not reported Owner Street: Owner City/State/ZipCode: Not reported Mailing Name: Not reported Mailing Street: Not reported Not reported Mailing City/State/ZipCode:

Chemical Name: AMMONIUM SULFATE

CAS Number: 7783202
Chemical EHS: Not reported
Chemical Contents: Not reported
Chemical Health Hazards: Not reported
Chemical Max Daily Amount(pounds): Not reported
Chemical Avg Daily Amount(pounds): Not reported
Max Daily Range: 100,000 - 999,999

Year: 2008

 Corporate Name:
 Evergreen FS, Inc.

 Latitude:
 40.454369999999898

 Longitude:
 -88.968130000000002

Fire Dept:

Not reported
LEPC:

Not reported
Owner:

Not reported
Not reported
Not reported

Distance Elevation Site

Site Database(s) EPA ID Number

EVERGREEN FS, INC. - FARMTOWN 150 (Continued)

S110152444

EDR ID Number

Owner Street: Not reported Owner City/State/ZipCode: Not reported Not reported Mailing Name: Mailing Street: Not reported Mailing City/State/ZipCode: Not reported Chemical Name: **TERBUFOS** CAS Number: 13071799 Chemical EHS: Not reported **Chemical Contents:** Not reported Chemical Health Hazards: Not reported Chemical Max Daily Amount(pounds): Not reported Chemical Avg Daily Amount(pounds): Not reported Max Daily Range: 1,000 - 9,999

Year: 2008

 Corporate Name:
 Evergreen FS, Inc.

 Latitude:
 40.454369999999988

 Longitude:
 -88.968130000000002

Fire Dept: Not reported LEPC: Not reported Not reported Owner: Owner Phone: Not reported Not reported Owner Street: Owner City/State/ZipCode: Not reported Mailing Name: Not reported Mailing Street: Not reported Mailing City/State/ZipCode: Not reported

Chemical Name: METHYL PARATHION

CAS Number: 298000
Chemical EHS: Not reported
Chemical Contents: Not reported
Chemical Health Hazards: Not reported
Chemical Max Daily Amount(pounds): Not reported
Chemical Avg Daily Amount(pounds): Not reported
Max Daily Range: Not reported
Not reported
1,000 - 9,999

Year: 2008

 Corporate Name:
 Evergreen FS, Inc.

 Latitude:
 40.454369999999898

 Longitude:
 -88.968130000000002

Fire Dept: Not reported LEPC: Not reported Owner: Not reported Owner Phone: Not reported Owner Street: Not reported Owner City/State/ZipCode: Not reported Mailing Name: Not reported Mailing Street: Not reported Mailing City/State/ZipCode: Not reported Chemical Name: **OCTYLNITRATE** CAS Number: 27247967 Chemical EHS: Not reported **Chemical Contents:** Not reported Chemical Health Hazards: Not reported Chemical Max Daily Amount(pounds): Not reported Chemical Avg Daily Amount(pounds): Not reported Max Daily Range: 10,000 - 99,999

Distance Elevation Site

Site Database(s) EPA ID Number

EVERGREEN FS, INC. - FARMTOWN 150 (Continued)

S110152444

EDR ID Number

Year: 2008

 Corporate Name:
 Evergreen FS, Inc.

 Latitude:
 40.454369999999898

 Longitude:
 -88.968130000000002

Fire Dept: Not reported LEPC: Not reported Owner: Not reported Owner Phone: Not reported Owner Street: Not reported Owner City/State/ZipCode: Not reported Mailing Name: Not reported Mailing Street: Not reported Mailing City/State/ZipCode: Not reported Chemical Name: 2,4-D ESTERS CAS Number: 25168267 Chemical EHS: Not reported **Chemical Contents:** Not reported Chemical Health Hazards: Not reported Chemical Max Daily Amount(pounds): Not reported Chemical Avg Daily Amount(pounds): Not reported Max Daily Range: 10,000 - 99,999

Year: 2008

 Corporate Name:
 Evergreen FS, Inc.

 Latitude:
 40.454369999999898

 Longitude:
 -88.968130000000002

Fire Dept: Not reported LEPC: Not reported Owner: Not reported Owner Phone: Not reported Owner Street: Not reported Owner City/State/ZipCode: Not reported Mailing Name: Not reported Mailing Street: Not reported Mailing City/State/ZipCode: Not reported

Chemical Name: PETROLEUM LUBE OIL

CAS Number: 64742650
Chemical EHS: Not reported
Chemical Contents: Not reported
Chemical Health Hazards: Not reported
Chemical Max Daily Amount(pounds): Not reported
Chemical Avg Daily Amount(pounds): Not reported
Max Daily Range: 10,000 - 99,999

Year: 2008

 Corporate Name:
 Evergreen FS, Inc.

 Latitude:
 40.4543699999999898

 Longitude:
 -88.968130000000002

Fire Dept: Not reported LEPC: Not reported Owner: Not reported Owner Phone: Not reported Owner Street: Not reported Owner City/State/ZipCode: Not reported Mailing Name: Not reported Mailing Street: Not reported Mailing City/State/ZipCode: Not reported

Distance

Elevation Site Database(s) EPA ID Number

EVERGREEN FS, INC. - FARMTOWN 150 (Continued)

S110152444

EDR ID Number

Chemical Name: HEAVY AROMATIC NAPHTHA

CAS Number: 64742945
Chemical EHS: Not reported
Chemical Contents: Not reported
Chemical Health Hazards: Not reported
Chemical Max Daily Amount(pounds): Not reported
Chemical Avg Daily Amount(pounds): Not reported
Max Daily Range: 10,000 - 99,999

Year: 2008

 Corporate Name:
 Evergreen FS, Inc.

 Latitude:
 40.454369999999898

 Longitude:
 -88.968130000000002

Fire Dept: Not reported LEPC: Not reported Owner: Not reported Owner Phone: Not reported Owner Street: Not reported Owner City/State/ZipCode: Not reported Not reported Mailing Name: Mailing Street: Not reported Mailing City/State/ZipCode: Not reported

Chemical Name: SOLVENT REFINED HEAVY PARAFFINIC DISTILLATE

CAS Number: 64741884
Chemical EHS: Not reported
Chemical Contents: Not reported
Chemical Health Hazards: Not reported
Chemical Max Daily Amount(pounds): Not reported
Chemical Avg Daily Amount(pounds): Not reported
Max Daily Range: 100,000 - 999,999

Year: 2008

 Corporate Name:
 Evergreen FS, Inc.

 Latitude:
 40.454369999999898

 Longitude:
 -88.968130000000002

Fire Dept: Not reported LEPC: Not reported Owner: Not reported Not reported Owner Phone: Owner Street: Not reported Owner City/State/ZipCode: Not reported Mailing Name: Not reported Mailing Street: Not reported Mailing City/State/ZipCode: Not reported Chemical Name: **CARBOFURAN** CAS Number: 1563662 Chemical EHS: Not reported **Chemical Contents:** Not reported Chemical Health Hazards: Not reported Chemical Max Daily Amount(pounds): Not reported Chemical Avg Daily Amount(pounds): Not reported Max Daily Range: 100 - 999

Year: 2008

 Corporate Name:
 Evergreen FS, Inc.

 Latitude:
 40.454369999999898

 Longitude:
 -88.968130000000002

Distance

Elevation Site Database(s) EPA ID Number

EVERGREEN FS, INC. - FARMTOWN 150 (Continued)

S110152444

EDR ID Number

Fire Dept: Not reported LEPC: Not reported Not reported Owner: Owner Phone: Not reported Owner Street: Not reported Owner City/State/ZipCode: Not reported Mailing Name: Not reported Mailing Street: Not reported Mailing City/State/ZipCode: Not reported Chemical Name: PETROLEUM OIL CAS Number: 64742547 Not reported Chemical EHS: **Chemical Contents:** Not reported Chemical Health Hazards: Not reported Chemical Max Daily Amount(pounds): Not reported Chemical Avg Daily Amount(pounds): Not reported 10,000 - 99,999 Max Daily Range:

Year: 2008

 Corporate Name:
 Evergreen FS, Inc.

 Latitude:
 40.454369999999898

 Longitude:
 -88.968130000000002

Fire Dept: Not reported LEPC: Not reported Owner: Not reported Owner Phone: Not reported Owner Street: Not reported Owner City/State/ZipCode: Not reported Mailing Name: Not reported Mailing Street: Not reported Mailing City/State/ZipCode: Not reported Chemical Name: **CHLOROTHALONIL**

CAS Number: 1897456
Chemical EHS: Not reported
Chemical Contents: Not reported
Chemical Health Hazards: Not reported
Chemical Max Daily Amount(pounds): Not reported
Chemical Avg Daily Amount(pounds): Not reported
Max Daily Range: 10,000 - 99,999

Year: 2008

 Corporate Name:
 Evergreen FS, Inc.

 Latitude:
 40.454369999999898

 Longitude:
 -88.968130000000002

Fire Dept: Not reported LEPC: Not reported Owner: Not reported Owner Phone: Not reported Owner Street: Not reported Owner City/State/ZipCode: Not reported Mailing Name: Not reported Mailing Street: Not reported Mailing City/State/ZipCode: Not reported

Chemical Name: ETHYLENE GLYCOL

CAS Number: 107211
Chemical EHS: Not reported
Chemical Contents: Not reported

Direction Distance Elevation

vation Site Database(s) EPA ID Number

EVERGREEN FS, INC. - FARMTOWN 150 (Continued)

S110152444

EDR ID Number

Chemical Health Hazards: Not reported
Chemical Max Daily Amount(pounds): Not reported
Chemical Avg Daily Amount(pounds): Not reported
Max Daily Range: 10,000 - 99,999

Year: 2008

 Corporate Name:
 Evergreen FS, Inc.

 Latitude:
 40.454369999999898

 Longitude:
 -88.968130000000002

Fire Dept: Not reported LEPC: Not reported Not reported Owner: Owner Phone: Not reported Owner Street: Not reported Owner City/State/ZipCode: Not reported Mailing Name: Not reported Mailing Street: Not reported Mailing City/State/ZipCode: Not reported Chemical Name: BAY FOE 5043 142459583 CAS Number: Chemical EHS: Not reported **Chemical Contents:** Not reported Chemical Health Hazards: Not reported Chemical Max Daily Amount(pounds): Not reported Chemical Avg Daily Amount(pounds): Not reported Max Daily Range: 10,000 - 99,999

Year: 2008

 Corporate Name:
 Evergreen FS, Inc.

 Latitude:
 40.454369999999898

 Longitude:
 -88.968130000000002

Fire Dept: Not reported LEPC: Not reported Owner: Not reported Not reported Owner Phone: Not reported Owner Street: Owner City/State/ZipCode: Not reported Mailing Name: Not reported Mailing Street: Not reported Mailing City/State/ZipCode: Not reported

Chemical Name: SOLVENT REFINED HYDROTREATED RESIDUAL OIL

CAS Number: 64742570
Chemical EHS: Not reported
Chemical Contents: Not reported
Chemical Health Hazards: Not reported
Chemical Max Daily Amount(pounds): Not reported
Chemical Avg Daily Amount(pounds): Not reported
Max Daily Range: 10,000 - 99,999

Year: 2008

 Corporate Name:
 Evergreen FS, Inc.

 Latitude:
 40.454369999999898

 Longitude:
 -88.968130000000002

Fire Dept:

Not reported
LEPC:

Not reported
Owner:

Not reported
Not reported
Not reported

MAP FINDINGS Map ID

Direction Distance

EDR ID Number Elevation Site Database(s) **EPA ID Number**

EVERGREEN FS, INC. - FARMTOWN 150 (Continued)

S110152444

1014705775

N/A

FINDS

ECHO

Owner Street: Not reported Owner City/State/ZipCode: Not reported Not reported Mailing Name: Mailing Street: Not reported Mailing City/State/ZipCode: Not reported

PETROLEUM HYDROCARBON Chemical Name:

CAS Number: 64741895 Chemical EHS: Not reported **Chemical Contents:** Not reported Chemical Health Hazards: Not reported Chemical Max Daily Amount(pounds): Not reported Chemical Avg Daily Amount(pounds): Not reported Max Daily Range: 10,000 - 99,999

Α9 **FS CUSTOM TURF**

1808 MORRISSEY DRIVE BLOOMINGTON, IL 61704

< 1/8 1 ft.

Site 5 of 5 in cluster A

Relative: FINDS:

Lower

Registry ID: 110059704725 Actual:

856 ft.

Environmental Interest/Information System

US National Pollutant Discharge Elimination System (NPDES) module of the Compliance Information System (ICIS) tracks surface water permits issued under the Clean Water Act. Under NPDES, all facilities that discharge pollutants from any point source into waters of the United States are required to obtain a permit. The permit will likely contain limits on what can be discharged, impose monitoring and reporting requirements, and include other provisions to ensure that the discharge does not adversely affect water quality.

Click this hyperlink while viewing on your computer to access

additional FINDS: detail in the EDR Site Report.

ECHO:

1014705775 Envid: Registry ID: 110059704725

DFR URL: http://echo.epa.gov/detailed-facility-report?fid=110059704725

D10 PRECISION TRANSMISSION INC **EDR Hist Auto** 1021297416 1627 COMMERCE PKY N/A

BLOOMINGTON, IL 61704 < 1/8

1 ft.

Site 1 of 3 in cluster D

Relative: **EDR Hist Auto**

Lower

Year: Name: Type: Actual:

1994 PRECISION TRANSMISSION INC Automotive Transmission Repair Shops 850 ft. 1995 PRECISION TRANSMISSION INC Automotive Transmission Repair Shops

PRECISION TRANSMISSION INC 1996 Automotive Transmission Repair Shops 1997 PRECISION TRANSMISSION INC Automotive Transmission Repair Shops

MAP FINDINGS Map ID

Direction Distance

EDR ID Number Elevation Site Database(s) **EPA ID Number**

PRECISION TRANSMISSION INC (Continued)

1021297416

1001024427

ILR000004002

RCRA-SQG

FINDS

ECHO

1998	PRECISION TRANSMISSION INC	Automotive Transmission Repair Shops
1998	BUSSYS AUTOMOTIVE	General Automotive Repair Shops
1999	BUSSYS AUTOMOTIVE INC	General Automotive Repair Shops
1999	PRECISION TRANSMISSION INC	Automotive Transmission Repair Shops
2000	BUSSYS AUTOMOTIVE INC	General Automotive Repair Shops
2001	BUSSYS AUTOMOTIVE INC	General Automotive Repair Shops
2002	BUSSYS AUTOMOTIVE INC	General Automotive Repair Shops
2003	BUSSYS AUTOMOTIVE INC	General Automotive Repair Shops
2004	BUSSYS AUTOMOTIVE INC	General Automotive Repair Shops
2005	BUSSYS AUTOMOTIVE INC	General Automotive Repair Shops
2006	BUSSYS AUTOMOTIVE INC	General Automotive Repair Shops
2007	BUSSYS AUTOMOTIVE INC	General Automotive Repair Shops
2008	BUSSYS AUTOMOTIVE INC	General Automotive Repair Shops
2009	BUSSYS AUTOMOTIVE INC	General Automotive Repair Shops
2010	BUSSYS AUTOMOTIVE INC	General Automotive Repair Shops
2011	BUSSYS AUTOMOTIVE INC	General Automotive Repair Shops
2012	BUSSYS AUTOMOTIVE INC	General Automotive Repair Shops
2013	BUSSYS AUTOMOTIVE INC	General Automotive Repair Shops
2014	BUSSYS AUTOMOTIVE INC	General Automotive Repair Shops

D11 PRECISION TRANSMISSION **1627 COMMERCE PKWY**

< 1/8 **BLOOMINGTON, IL 61704**

1 ft.

Site 2 of 3 in cluster D

Relative: RCRA-SQG:

Lower Date form received by agency: 06/11/1996

PRECISION TRANSMISSION Facility name: Actual: Facility address: 1627 COMMERCE PKWY 850 ft.

BLOOMINGTON, IL 61704

EPA ID: ILR000004002 MIKE IVEY Contact:

Contact address: 1627 COMMERCE PKWY BLOOMINGTON, IL 61704

Contact country:

Contact telephone: 309-662-4751 Contact email: Not reported

EPA Region: 05

Classification: Small Small Quantity Generator

Description: Handler: generates more than 100 and less than 1000 kg of hazardous waste during any calendar month and accumulates less than 6000 kg of

hazardous waste at any time; or generates 100 kg or less of hazardous waste during any calendar month, and accumulates more than 1000 kg of

hazardous waste at any time

Owner/Operator Summary:

Owner/operator name: **EALY TOM** 1802 FOX DR Owner/operator address:

CHAMPAIGN, IL 61826

Owner/operator country: Not reported Owner/operator telephone: 800-884-3950 Owner/operator email: Not reported Owner/operator fax: Not reported Owner/operator extension: Not reported Legal status: Private Owner/Operator Type: Owner

Direction Distance Elevation

tion Site Database(s) EPA ID Number

PRECISION TRANSMISSION (Continued)

1001024427

EDR ID Number

Owner/Op start date: Not reported Owner/Op end date: Not reported

Handler Activities Summary:

U.S. importer of hazardous waste: No Mixed waste (haz. and radioactive): No Recycler of hazardous waste: No Transporter of hazardous waste: No Treater, storer or disposer of HW: No Underground injection activity: No On-site burner exemption: No Furnace exemption: No Used oil fuel burner: No Used oil processor: No User oil refiner: No Used oil fuel marketer to burner: No Used oil Specification marketer: No Used oil transfer facility: No Used oil transporter: No

. Waste code: D001

Waste name: IGNITABLE WASTE

. Waste code: D018
. Waste name: BENZENE

Violation Status: No violations found

FINDS:

Registry ID: 110005932492

Environmental Interest/Information System

ACES (Illinois - Agency Compliance And Enforcement System) is the Illinois EPA Project to facilitate the permitting operations

RCRAInfo is a national information system that supports the Resource Conservation and Recovery Act (RCRA) program through the tracking of events and activities related to facilities that generate, transport, and treat, store, or dispose of hazardous waste. RCRAInfo allows RCRA program staff to track the notification, permit, compliance, and corrective action activities required under RCRA.

<u>Click this hyperlink</u> while viewing on your computer to access additional FINDS: detail in the EDR Site Report.

ECHO:

Envid: 1001024427 Registry ID: 10005932492

DFR URL: http://echo.epa.gov/detailed-facility-report?fid=110005932492

Direction Distance

Distance EDR ID Number
Elevation Site EDR ID Number
Database(s) EPA ID Number

E12 HEARTLAND PRINTING BOL S121171637
1712 HAMILTON RD STE C N/A

1712 HAMILTON RD STE C < 1/8 BLOOMINGTON, IL 61704

1 ft.

Site 1 of 2 in cluster E

Relative: BOL:

 Lower
 Site Id:
 170002240714

 Actual:
 Inv Num:
 1130205513

 850 ft.
 Interest Name:
 Heartland Printing

Interest Type: BOL Media Code: LAND

D13 PRECISION TRANSMISSION BOL S113297204

1627 COMMERCE PKWY

< 1/8 BLOOMINGTON, IL 61704

1 ft.

Site 3 of 3 in cluster D

Relative: BOL:

 Lower
 Site Id:
 170000671903

 Actual:
 Inv Num:
 1130205214

850 ft. Interest Name: Precision Transmission

Interest Type: BOL Media Code: LAND

B14 TRUGREEN CHEMLAWN BOL S113297259

1630 COMMERCE PKWY BLOOMINGTON, IL 61701

< 1/8 1 ft.

Site 2 of 4 in cluster B

Relative: BOL:

 Lower
 Site Id:
 170000672573

 Actual:
 Inv Num:
 1130205288

 850 ft.
 Interest Name:
 Trugreen Chemlawn

Interest Type: BOL Media Code: LAND

C15 TWIN CITY POWER EQ INC FINDS 1008115827

1716 HAMILTON RD BLOOMINGTON, IL 61704

< 1/8 1 ft.

Site 2 of 7 in cluster C

Relative: FINDS:

Lower

Actual: Registry ID: 110018124368

850 ft.

Environmental Interest/Information System

ACES (Illinois - Agency Compliance And Enforcement System) is the

Illinois EPA Project to facilitate the permitting operations

Click this hyperlink while viewing on your computer to access

additional FINDS: detail in the EDR Site Report.

N/A

N/A

N/A

Direction Distance

Elevation Site Database(s) EPA ID Number

B16 ALTER METAL RECYCLING - BLOOMINGTON

512 E HAMILTON RD BLOOMINGTON, IL 61704

< 1/8 1 ft.

Site 3 of 4 in cluster B

Relative: BOL:

Lower Site Id: 170002099360 **Actual:** Inv Num: 1130205491

850 ft. Interest Name: Alter Metal Recycling Bloomington

Interest Type: BOL Media Code: LAND

TIER 2:

Year: 2014

Corporate Name: ALTER TRADING CORP.

Latitude: 40.4514
Longitude: -88.9789
Fire Dept: Not reported
LEPC: McLean

Owner: ALTER TRADING CORP.

Owner Phone: 3148722400

Owner Street: 700 OFFICE PARKWAY
Owner City/State/ZipCode: ST. LOUIS, MO 63141

Mailing Name: Not reported Mailing Street: Not reported Mailing City/State/ZipCode: Not reported

Chemical Name: BATTERIES, [WET, FILLED WITH ACID]

CAS Number: N/A
Chemical EHS: Yes
Chemical Contents: Mixture
Chemical Health Hazards: Solid
Chemical Max Daily Amount(pounds): Liquid
Chemical Avg Daily Amount(pounds): Not reported
Max Daily Range: Not reported

Year: 2014

Corporate Name: ALTER TRADING CORP.

Latitude: 40.4514
Longitude: -88.9789
Fire Dept: Not reported
LEPC: McLean

Owner: ALTER TRADING CORP.

Owner Phone: 3148722400

Owner Street: 700 OFFICE PARKWAY
Owner City/State/ZipCode: ST. LOUIS, MO 63141

Mailing Name: Not reported Mailing Street: Not reported Mailing City/State/ZipCode: Not reported

Chemical Name: BATTERIES, [WET, FILLED WITH ACID]

CAS Number: N/A
Chemical EHS: No
Chemical Contents: Mixture
Chemical Health Hazards: Solid
Chemical Max Daily Amount(pounds): Liquid
Chemical Avg Daily Amount(pounds): Not reported
Max Daily Range: Not reported

Year: 2013

EDR ID Number

S116549343

N/A

BOL

TIER 2

Direction Distance

Distance Elevation Site EDR ID Number

Database(s) EPA ID Number

ALTER METAL RECYCLING - BLOOMINGTON (Continued)

S116549343

1016702029

N/A

BOL S113297221

N/A

FINDS

Corporate Name: ALTER TRADING CORP.

Latitude: Not reported Longitude: Not reported

Fire Dept: Bloomington Township Fire Protection District

LEPC: McLean

Owner: ALTER TRADING CORP.

Owner Phone: 3148722400

Owner Street: 700 OFFICE PARKWAY
Owner City/State/ZipCode: ST. LOUIS, MO 63141

Mailing Name:

Mailing Street:

Mailing City/State/ZipCode:

Not reported

Not reported

Not reported

Chemical Name: BATTERIES, [WET, FILLED WITH ACID]

CAS Number: N/A Chemical EHS: Yes

Chemical Contents: Mixture, Solid, Liquid,

Chemical Health Hazards: Reactivity, Immediate, Delayed,

Chemical Max Daily Amount(pounds): 10,000,000-49,999,999

Chemical Avg Daily Amount(pounds): 100-999
Max Daily Range: Not reported

B17 TRUGREEN CHEMLAWN 1630 COMMERCE PKWY

< 1/8 BLOOMINGTON, IL 61701

1 ft.

Site 4 of 4 in cluster B

Relative: FINDS:

Lower

Actual: Registry ID: 110056416436

850 ft.

Environmental Interest/Information System

ACES (Illinois - Agency Compliance And Enforcement System) is the

Illinois EPA Project to facilitate the permitting operations

Click this hyperlink while viewing on your computer to access

additional FINDS: detail in the EDR Site Report.

C18 TWIN CITY POWER EQ INC 1716 HAMILTON RD

BLOOMINGTON, IL 61704

< 1/8 1 ft.

Site 3 of 7 in cluster C

Relative: BOL:

Lower Site Id: 170000672127 **Actual:** Inv Num: 1130205238

850 ft. Interest Name: Twin City Power Eq Inc

Interest Type: BOL Media Code: LAND

Direction Distance

Elevation Site Database(s) EPA ID Number

F19 WEAVER'S RENT-ALL UIC S118150367
1815 MORRISSEY DRIVE N/A

< 1/8 BLOOMINGTON, IL 61704 1 ft.

Site 1 of 2 in cluster F

SIC Code:

Relative: UIC:

LowerFacility Id:ILEA755Actual:Facility Type:Not reported851 ft.Facility State Id:755NAICS Code:Not reported

Well:

Well Id: ILEA5W311755
Well Name: Not reported
Permit Id: ILEA5RA
AOR Well: Not reported

Not reported

AUT Status: RA

Ownership Type: Not reported

Permit State Id: II

Submission Date: Not reported

Aquifer Exempt: No

Total Depth: Not reported Geology Id: Not reported Well Site: Not reported Well In Source Water Area: Not reported

Status Date: 2014-09-15 00:00:00

Operate Status Code: AC Well Type: 5F

Well Type Date: 2014-09-15 00:00:00

Contact Id: ILEA755
Contact Phone: 309-452-7368
Contact Name: Anthony Petersen
Contact Street: 1815 Morrissey Drive
Contact City/State/Zip: Bloomington, IL 61704

20 WITTENBERG WOODS/PRAIRIE VISTA FINDS 1016992514

UNKNOWN

< 1/8 BLOOMINGTON, IL 00000

1 ft.

FINDS:

Relative:

Higher Registry ID: 110025177074

Actual:

862 ft. Environmental Interest/Information System

US National Pollutant Discharge Elimination System (NPDES) module of the Compliance Information System (ICIS) tracks surface water permits issued under the Clean Water Act. Under NPDES, all facilities that discharge pollutants from any point source into waters of the United States are required to obtain a permit. The permit will likely contain limits on what can be discharged, impose monitoring and reporting requirements, and include other provisions to ensure that the

discharge does not adversely affect water quality.

TC5321841.2s Page 159

N/A

EDR ID Number

Direction Distance

Elevation Site Database(s) EPA ID Number

WITTENBERG WOODS/PRAIRIE VISTA (Continued)

1016992514

EDR ID Number

<u>Click this hyperlink</u> while viewing on your computer to access additional FINDS: detail in the EDR Site Report.

G21 STATE FARM INSURANCE COMPANIES - FLEX I WAREHOUSE

BOL S113297261 TIER 2 N/A

1507 RHODES LANE

< 1/8 1 ft. BLOOMINGTON, IL 61704
Site 1 of 2 in cluster G

Relative: BOL:

Lower Site Id: 170000672626 **Actual:** Inv Num: 1130205293

852 ft. Interest Name: State Farm Mutual Auto Ins

Interest Type: BOL Media Code: LAND

TIER 2:

Year: 2017

Corporate Name: State Farm Insurance Companies - Flex I Warehouse

 Latitude:
 40.4508

 Longitude:
 -88.9727

 Facility Fax:
 3097662996

Fire Dept: Bloomington Fire Department

LEPC: McLean

Owner: State Farm - Flex I Warehouse

Owner Phone: 3097668686
Owner Street: 1507 Rhodes Lane
Owner City/State/ZipCode: Bloomington, IL 61704-

Mailing Name: State Farm Insuance Companies
Mailing Street: One State Farm Plaza SAB13
Mailing City/State/ZipCode: Bloomington, IL 61710-0001

Chemical Name: SULFURIC ACID
CAS Number: 7664939
Chemical EHS: Yes
Chemical Contents: Pure, Liquid,

Chemical Health Hazards: Reactivity, Immediate,

Chemical Max Daily Amount(pounds): 1,000-4,999
Chemical Avg Daily Amount(pounds): 1,000-4,999
Max Daily Range: Not reported

Year: 2016

Corporate Name: State Farm Insurance Companies - Flex I Warehouse

 Latitude:
 40.4508

 Longitude:
 -88.9727

 Facility Fax:
 3097662996

Fire Dept: Bloomington Fire Department

LEPC: McLean

Owner: State Farm - Flex I Warehouse

Owner Phone: 3097669444
Owner Street: 1507 Rhodes Lane
Owner City/State/ZipCode: Bloomington, IL 61704-

Mailing Name: State Farm Insuance Companies
Mailing Street: One State Farm Plaza C-2
Mailing City/State/ZipCode: Bloomington, IL 61710-0001

Chemical Name: Sulfuric acid CAS Number: 7664939

Direction Distance

EDR ID Number Elevation Site **EPA ID Number** Database(s)

STATE FARM INSURANCE COMPANIES - FLEX I WAREHOUSE (Continued)

S113297261

Chemical EHS: Yes

Chemical Contents: Pure, Liquid,

Chemical Health Hazards: Reactivity, Immediate,

1,000-4,999 Chemical Max Daily Amount(pounds): Chemical Avg Daily Amount(pounds): 1,000-4,999 Max Daily Range: Not reported

Year: 2015

Corporate Name: State Farm Insurance Companies - Flex I Warehouse

Latitude: 40.4508 Longitude: -88.9727 3097662996 Facility Fax:

Fire Dept: Bloomington Fire Department

LEPC: McLean

Owner: State Farm - Flex I Warehouse

Owner Phone: 3097668686 1507 Rhodes Lane Owner Street: Owner City/State/ZipCode: Bloomington, IL 61704-

Mailing Name: State Farm Insuance Companies Mailing Street: One State Farm Plaza C-2 Mailing City/State/ZipCode: Bloomington, IL 61710-0001

Chemical Name: Sulfuric acid CAS Number: 7664939 Chemical EHS: Yes **Chemical Contents:** Pure, Liquid,

Chemical Health Hazards: Reactivity, Immediate,

Chemical Max Daily Amount(pounds): 1,000-4,999 Chemical Avg Daily Amount(pounds): 1,000-4,999 Max Daily Range: Not reported

H22 **BUILDING TECH RESEARCH LAB-STATE FARM MU**

1501 RHODES LANE

BLOOMINGTON, IL 61704 < 1/8

1 ft.

Site 1 of 4 in cluster H

Relative: FINDS:

Lower

Registry ID: 110001347294

Actual: 853 ft.

Environmental Interest/Information System

AFS (Aerometric Information Retrieval System (AIRS) Facility Subsystem) replaces the former Compliance Data System (CDS), the National Emission Data System (NEDS), and the Storage and Retrieval of Aerometric Data (SAROAD). AIRS is the national repository for information concerning airborne pollution in the United States. AFS is used to track emissions and compliance data from industrial plants. AFS data are utilized by states to prepare State Implementation Plans to comply with regulatory programs and by EPA as an input for the estimation of total national emissions. AFS is undergoing a major redesign to support facility operating permits required under Title V of the Clean Air Act.

ACES (Illinois - Agency Compliance And Enforcement System) is the Illinois EPA Project to facilitate the permitting operations

RCRAInfo is a national information system that supports the Resource Conservation and Recovery Act (RCRA) program through the tracking of **FINDS**

ECHO

1016067953

N/A

Direction Distance

EDR ID Number Elevation **EPA ID Number** Site Database(s)

BUILDING TECH RESEARCH LAB-STATE FARM MU (Continued)

1016067953

events and activities related to facilities that generate, transport, and treat, store, or dispose of hazardous waste. RCRAInfo allows RCRA program staff to track the notification, permit, compliance, and corrective action activities required under RCRA.

AIR MINOR

Click this hyperlink while viewing on your computer to access additional FINDS: detail in the EDR Site Report.

ECHO:

1016067953 Envid: Registry ID: 110001347294

DFR URL: http://echo.epa.gov/detailed-facility-report?fid=110001347294

H23 STATE FARM INS RCRA-CESQG 1004696544 1501 RHODES LN ILR000051680

BLOOMINGTON, IL 61704 < 1/8

1 ft.

Site 2 of 4 in cluster H

Relative: RCRA-CESQG:

Lower Date form received by agency: 05/11/1998 Facility name: STATE FARM INS Actual: Facility address: 1501 RHODES LN 853 ft.

BLOOMINGTON, IL 61704

EPA ID: ILR000051680

Mailing address: ONE STATE FARM PLAZA

BLOOMINGTON, IL 61710

KRISTIAN CHIAVETTA Contact: Contact address: ONE STATE FARM PLAZA

BLOOMINGTON, IL 61710

Contact country: US

309-766-1478 Contact telephone: Contact email: Not reported

EPA Region: 05

Classification: Conditionally Exempt Small Quantity Generator

Description: Handler: generates 100 kg or less of hazardous waste per calendar

month, and accumulates 1000 kg or less of hazardous waste at any time; or generates 1 kg or less of acutely hazardous waste per calendar month, and accumulates at any time: 1 kg or less of acutely hazardous waste; or 100 kg or less of any residue or contaminated soil, waste or other debris resulting from the cleanup of a spill, into or on any

land or water, of acutely hazardous waste; or generates 100 kg or less of any residue or contaminated soil, waste or other debris resulting from the cleanup of a spill, into or on any land or water, of acutely hazardous waste during any calendar month, and accumulates at any time: 1 kg or less of acutely hazardous waste; or 100 kg or less of any residue or contaminated soil, waste or other debris resulting from

the cleanup of a spill, into or on any land or water, of acutely

hazardous waste

Owner/Operator Summary:

STATE FARM MUTUAL AUTOMOBILE INS CO Owner/operator name:

ONE STATE FARM PLAZA Owner/operator address:

BLOOMINGTON, IL 61710

MAP FINDINGS Map ID

Direction Distance Elevation

Site Database(s) **EPA ID Number**

STATE FARM INS (Continued)

1004696544

EDR ID Number

Owner/operator country: Not reported 309-766-2311 Owner/operator telephone: Owner/operator email: Not reported Owner/operator fax: Not reported Owner/operator extension: Not reported Private Legal status: Owner/Operator Type: Owner Owner/Op start date: Not reported Owner/Op end date: Not reported

Handler Activities Summary:

U.S. importer of hazardous waste: No Mixed waste (haz. and radioactive): No Recycler of hazardous waste: No Transporter of hazardous waste: No Treater, storer or disposer of HW: No Underground injection activity: No On-site burner exemption: No Furnace exemption: No Used oil fuel burner: No Used oil processor: Nο User oil refiner: No Used oil fuel marketer to burner: No Used oil Specification marketer: No Used oil transfer facility: No Used oil transporter: No

Waste code: D001

Waste name: **IGNITABLE WASTE**

D002 Waste code:

Waste name: **CORROSIVE WASTE**

Violation Status: No violations found

H24 STATE FARM INSURANCE 1501 RHODES LN **BLOOMINGTON, IL 61704** < 1/8

1 ft.

853 ft.

Site 3 of 4 in cluster H

Relative: AIRS:

Lower 2nd Address: Facility ID: Actual:

16378 Year: Not reported Contact Name: Not reported Contact Title: Not reported Contact Telephone: Not reported Contact Fax: Not reported Not reported Contact Ext: Contact Email: Not reported 113020AFF ID Number: Cease Operation Date: 12/12/1997 SIC Code: Not reported Not reported NAICS:

Not reported

Type Code: LOC Latitude: Not reported Longitude: Not reported **AIRS**

BOL

S107746310

N/A

MAP FINDINGS Map ID

Direction Distance

EDR ID Number Elevation Site Database(s) **EPA ID Number**

STATE FARM INSURANCE (Continued)

S107746310

1018108268 ILW000187104

BOL:

170000117255 Site Id: Inv Num: 1130205245 Interest Name: State Farm Ins

Interest Type: BOL LAND Media Code:

PADS

H25 **ALTER METAL RECYCLING 512 E HAMILTON RD**

< 1/8 **BLOOMINGTON, IL 61704**

1 ft.

Site 4 of 4 in cluster H

PADS: Relative: Lower EPAID: ILW000187104

ALTER METAL RECYCLING Facility name: Actual: Facility Address: 512 E HAMILTON RD 851 ft.

BLOOMINGTON, IL 61704

Facility country: US Yes Generator: Storer: No Transporter: No Disposer: No Research facility: No Smelter: No

Facility owner name: ALTER TRADING CORP Contact title: **ENVIRONMENTAL MANAGER** Contact name: SARAH SCHLICHTHOLZ

314-872-2400 Contact tel: Contact extension: Not reported

Mailing address: 512 E HAMILTON RD

BLOOMINGTON, IL 61704

Mailing country: US

Cert. title: **FACILITY MANAGER** Cert. name: STANLEY DAVIDSON JR.

Cert. date: 05/30/2014 Date received: 01/08/2015

26 **WEAVERS RENT ALL 1815 S MORRISEY**

BLOOMINGTON, IL 61704 < 1/8

1 ft.

FINDS:

Relative:

Lower Registry ID: 110056413803

Actual:

Environmental Interest/Information System 855 ft.

ACES (Illinois - Agency Compliance And Enforcement System) is the

Illinois EPA Project to facilitate the permitting operations

Click this hyperlink while viewing on your computer to access additional FINDS: detail in the EDR Site Report.

1016701806

N/A

FINDS

Direction Distance

EDR ID Number Elevation Site Database(s) **EPA ID Number**

F27 **ROCKTENN CP LLC FINDS** 1017412455

1815 MORRISSEY DR N/A

BLOOMINGTON, IL 61702 < 1/8 1 ft.

Site 2 of 2 in cluster F

Relative: FINDS:

Lower

Registry ID: 110063267968 Actual:

851 ft. Environmental Interest/Information System

ACES (Illinois - Agency Compliance And Enforcement System) is the

Illinois EPA Project to facilitate the permitting operations

Click this hyperlink while viewing on your computer to access

additional FINDS: detail in the EDR Site Report.

G28 STATE FARM MUTUAL AUTO INSURANCE **FINDS** 1009458609 N/A

1507 RHODES LN

< 1/8 **BLOOMINGTON, IL 61701**

1 ft.

Site 2 of 2 in cluster G

FINDS: Relative:

Lower

Registry ID: 110024856645 Actual:

852 ft.

Environmental Interest/Information System

ACES (Illinois - Agency Compliance And Enforcement System) is the

Illinois EPA Project to facilitate the permitting operations

Click this hyperlink while viewing on your computer to access

additional FINDS: detail in the EDR Site Report.

C29 **CROWN LIFT TRUCKS** BOL S110152051 1714 HAMILTON AVE TIER 2 N/A

BLOOMINGTON, IL 61704 < 1/8

0.001 mi.

Site 4 of 7 in cluster C

Relative: BOL:

Lower Site Id: 170001678646 Inv Num: 1130205380 Actual: Interest Name: Crown Lift Trucks 850 ft.

Interest Type: **BOL** Media Code: LAND

TIER 2:

Year:

Corporate Name: Crown Equipment Corporation - Bloomington

Latitude: 40.4544 -88.9722 Longitude: Facility Fax: 4196292311

Fire Dept: Bloomington Fire Department

LEPC: McLean

Crown Equipment Corporation Owner:

Distance

Elevation Site Database(s) EPA ID Number

CROWN LIFT TRUCKS (Continued)

S110152051

EDR ID Number

Owner Phone: 4196292311

Owner Street: 40-44 South Washington Street
Owner City/State/ZipCode: New Bremen, OH 45869
Mailing Name: Crown Equipment Corporation
Mailing Street: 44 South Washington Street
Mailing City/State/ZipCode: New Bremen, OH 45869-

Chemical Name: Lead 7439921 CAS Number: Chemical EHS: No **Chemical Contents:** Pure, Solid, Chemical Health Hazards: Delayed, 10,000-24,999 Chemical Max Daily Amount(pounds): Chemical Avg Daily Amount(pounds): 10,000-24,999 Max Daily Range: Not reported

Year: 2015

Corporate Name: Crown Equipment Corporation - Bloomington

 Latitude:
 40.4544

 Longitude:
 -88.9722

 Facility Fax:
 4196292311

Fire Dept: Bloomington Fire Department

LEPC: McLean

Owner: Crown Equipment Corporation

Owner Phone: 4196292311

Owner Street: 40-44 South Washington Street
Owner City/State/ZipCode: New Bremen, OH 45869
Mailing Name: Crown Equipment Corporation
Mailing Street: 44 South Washington Street
Mailing City/State/ZipCode: New Bremen, OH 45869-

Chemical Name: Sulfuric Acid
CAS Number: 7664939

Chemical EHS: Yes
Chemical Contents: Pure, Liquid,

Chemical Health Hazards: Reactivity, Immediate,

Chemical Max Daily Amount(pounds): 1,000-4,999
Chemical Avg Daily Amount(pounds): 1,000-4,999
Max Daily Range: Not reported

Year: 2014

Corporate Name: Crown Equipment Corporation

Latitude: 40.4544
Longitude: -88.9722
Facility Fax: 3096610615
Fire Dept: Not reported
LEPC: McLean

Owner: Crown Equipment Corporation

Owner Phone: 4196292311

Owner Street:

Owner City/State/ZipCode:

Mailing Name:

Mailing Street:

Mailing Street:

Mailing City/State/ZipCode:

Mailing City/State/ZipCode:

Mailing City/State/ZipCode:

Mailing City/State/ZipCode:

Mew Bremen, OH 45869

Chemical Name:

LEAD-ACID BATTERIES

CAS Number: N/A
Chemical EHS: Yes
Chemical Contents: Mixture
Chemical Health Hazards: Solid

Direction Distance Elevation

vation Site Database(s) EPA ID Number

CROWN LIFT TRUCKS (Continued)

S110152051

EDR ID Number

Chemical Max Daily Amount(pounds): Liquid
Chemical Avg Daily Amount(pounds): Not reported
Max Daily Range: Not reported

Year: 2014

Corporate Name: Crown Equipment Corporation

Latitude: 40.4544
Longitude: -88.9722
Facility Fax: 3096610615
Fire Dept: Not reported
LEPC: McLean

Owner: Crown Equipment Corporation

Owner Phone: 4196292311

Owner Street:

Owner City/State/ZipCode:

Mailing Name:

Mailing Street:

Mailing Street:

Mailing City/State/ZipCode:

Mailing City/State/ZipCode:

Mailing City/State/ZipCode:

Mew Bremen, OH 45869

Chemical Name:

LEAD-ACID BATTERIES

CAS Number: N/A
Chemical EHS: No
Chemical Contents: Mixture
Chemical Health Hazards: Solid
Chemical Max Daily Amount(pounds): Liquid
Chemical Avg Daily Amount(pounds): Not reported
Max Daily Range: Not reported

Year: 2013

Corporate Name: Crown Equipment Corporation

Latitude: Not reported Longitude: Not reported Facility Fax: 3096610615

Fire Dept: Bloomington Fire Department

LEPC: McLean

Owner: Crown Equipment Corporation

Owner Phone: 4196292311

Owner Street: 44 South Washington Street
Owner City/State/ZipCode: New Bremen, OH 45869
Mailing Name: Crown Equipment Corporation
Mailing Street: 44 South Washington Street
Mailing City/State/ZipCode: New Bremen, OH 45869

Chemical Name: SULFURIC ACID CAS Number: 7664939

CAS Number: 7664939
Chemical EHS: Yes
Chemical Contents: Pure, Liquid,

Chemical Health Hazards: Reactivity, Immediate, Chemical Max Daily Amount(pounds): 10,000-99,999

Chemical Avg Daily Amount(pounds): 100-999

Max Daily Range: 100-999

Not reported

Year: 2013

Corporate Name: Crown Equipment Corporation

Latitude: Not reported Longitude: Not reported Facility Fax: 3096610615

Fire Dept: Bloomington Fire Department

LEPC: McLean

Distance Elevation

Site Database(s) EPA ID Number

CROWN LIFT TRUCKS (Continued)

S110152051

EDR ID Number

Owner: Crown Equipment Corporation

Owner Phone: 4196292311

Owner Street:

Owner City/State/ZipCode:

Mailing Name:

Mailing Street:

Mailing Street:

Mailing City/State/ZipCode:

Mailing City/State/ZipCode:

Mailing City/State/ZipCode:

Mailing City/State/ZipCode:

44 South Washington Street

New Bremen, OH 45869

Chemical Name: LEAD
CAS Number: 7439921
Chemical EHS: No
Chemical Contents: Pure, Solid,
Chemical Health Hazards: Delayed,

Chemical Max Daily Amount(pounds): 1,000,000-9,999,999
Chemical Avg Daily Amount(pounds): 10,000-99,999
Max Daily Range: 10,000-99,999
Not reported

Year: 2012

Corporate Name: Crown Equipment Corporation

Latitude: Not reported Not reported Longitude: Fire Dept: Not reported LEPC: Not reported Owner: Not reported Owner Phone: Not reported Owner Street: Not reported Owner City/State/ZipCode: Not reported Mailing Name: Not reported Mailing Street: Not reported Mailing City/State/ZipCode: Not reported SULFURIC ACID Chemical Name: CAS Number: 7664939 Chemical EHS: Not reported **Chemical Contents:** Not reported Chemical Health Hazards: Not reported Chemical Max Daily Amount(pounds): Not reported Chemical Avg Daily Amount(pounds): Not reported

Year: 2012

Max Daily Range:

Corporate Name: Crown Equipment Corporation

Not reported

Latitude: Not reported Not reported Longitude: Fire Dept: Not reported LEPC: Not reported Owner: Not reported Owner Phone: Not reported Owner Street: Not reported Owner City/State/ZipCode: Not reported Mailing Name: Not reported Mailing Street: Not reported Mailing City/State/ZipCode: Not reported Chemical Name: SULFURIC ACID CAS Number: 7664939 Chemical EHS: Not reported Chemical Contents: Not reported Chemical Health Hazards: Not reported Chemical Max Daily Amount(pounds): Not reported

Direction Distance Elevation

on Site Database(s) EPA ID Number

CROWN LIFT TRUCKS (Continued)

S110152051

EDR ID Number

Chemical Avg Daily Amount(pounds): Not reported Max Daily Range: Not reported

Year: 2012

Corporate Name: Crown Equipment Corporation

Latitude: Not reported Longitude: Not reported Fire Dept: Not reported LEPC: Not reported Owner: Not reported Owner Phone: Not reported Owner Street: Not reported Owner City/State/ZipCode: Not reported Mailing Name: Not reported Mailing Street: Not reported Mailing City/State/ZipCode: Not reported Chemical Name: **LEAD** 7439921 CAS Number: Chemical EHS: Not reported **Chemical Contents:** Not reported Chemical Health Hazards: Not reported Chemical Max Daily Amount(pounds): Not reported Chemical Avg Daily Amount(pounds): Not reported Max Daily Range: Not reported

Year: 2012

Corporate Name: Crown Equipment Corporation

Latitude: Not reported Longitude: Not reported Fire Dept: Not reported Not reported LEPC: Owner: Not reported Owner Phone: Not reported Owner Street: Not reported Owner City/State/ZipCode: Not reported Not reported Mailing Name: Mailing Street: Not reported Mailing City/State/ZipCode: Not reported SULFURIC ACID Chemical Name:

CAS Number: 7664939
Chemical EHS: Not reported
Chemical Contents: Not reported
Chemical Health Hazards: Not reported
Chemical Max Daily Amount(pounds): Not reported
Chemical Avg Daily Amount(pounds): Not reported
Max Daily Range: Not reported

Year: 2011

Corporate Name: Crown Equipment Corporation

Latitude: Not reported Longitude: Not reported Fire Dept: Not reported LEPC: Not reported Owner: Not reported Owner Phone: Not reported Not reported Owner Street: Owner City/State/ZipCode: Not reported

MAP FINDINGS Map ID

Direction Distance

EDR ID Number Elevation Site Database(s) **EPA ID Number**

CROWN LIFT TRUCKS (Continued)

S110152051

Mailing Name: Not reported Mailing Street: Not reported Mailing City/State/ZipCode: Not reported Chemical Name: SULFURIC ACID CAS Number: 7664939 Chemical EHS: Not reported **Chemical Contents:** Not reported Chemical Health Hazards: Not reported Chemical Max Daily Amount(pounds): Not reported Chemical Avg Daily Amount(pounds): Not reported Max Daily Range: Not reported

Year: 2011

Corporate Name: Crown Equipment Corporation

Latitude: Not reported Longitude: Not reported Fire Dept: Not reported LEPC: Not reported Owner: Not reported Owner Phone: Not reported Owner Street: Not reported Owner City/State/ZipCode: Not reported Mailing Name: Not reported Mailing Street: Not reported Mailing City/State/ZipCode: Not reported SULFURIC ACID Chemical Name: CAS Number: 7664939 Chemical EHS: Not reported **Chemical Contents:** Not reported Chemical Health Hazards: Not reported Chemical Max Daily Amount(pounds): Not reported Chemical Avg Daily Amount(pounds): Not reported Max Daily Range: Not reported

2011 Year:

Corporate Name: Crown Equipment Corporation Latitude: Not reported

Longitude: Not reported Not reported Fire Dept: LEPC: Not reported Owner: Not reported Owner Phone: Not reported Owner Street: Not reported Owner City/State/ZipCode: Not reported Mailing Name: Not reported Mailing Street: Not reported Mailing City/State/ZipCode: Not reported Chemical Name: **LEAD** CAS Number: 7439921 Chemical EHS: Not reported **Chemical Contents:** Not reported Chemical Health Hazards: Not reported Chemical Max Daily Amount(pounds): Not reported Chemical Avg Daily Amount(pounds): Not reported Max Daily Range: Not reported

Year: 2011

Distance Elevation Site

Site Database(s) EPA ID Number

CROWN LIFT TRUCKS (Continued)

S110152051

EDR ID Number

Corporate Name: Crown Equipment Corporation

Latitude: Not reported Longitude: Not reported Fire Dept: Not reported LEPC: Not reported Not reported Owner: Not reported Owner Phone: Owner Street: Not reported Owner City/State/ZipCode: Not reported Mailing Name: Not reported Not reported Mailing Street: Not reported Mailing City/State/ZipCode: SULFURIC ACID Chemical Name:

CAS Number: 7664939
Chemical EHS: Not reported
Chemical Contents: Not reported
Chemical Health Hazards: Not reported
Chemical Max Daily Amount(pounds): Not reported
Chemical Avg Daily Amount(pounds): Not reported
Max Daily Range: Not reported

Year: 2010

Corporate Name: Crown Equipment Corporation Latitude: 40.45441000000003

Fire Dept: Not reported LEPC: Not reported Owner: Not reported Owner Phone: Not reported Owner Street: Not reported Owner City/State/ZipCode: Not reported Mailing Name: Not reported Mailing Street: Not reported Mailing City/State/ZipCode: Not reported SULFURIC ACID Chemical Name: CAS Number: 7664939

Chemical EHS: Not reported
Chemical Contents: Not reported
Chemical Health Hazards: Not reported
Chemical Max Daily Amount(pounds): Not reported
Chemical Avg Daily Amount(pounds): Not reported
Max Daily Range: 1,000-9,9999

Year: 2009

Corporate Name: Crown Equipment Corporation

Latitude: 40.454410000000003 Longitude: -88.972200000000001

Fire Dept: Not reported LEPC: Not reported Not reported Owner: Owner Phone: Not reported Owner Street: Not reported Owner City/State/ZipCode: Not reported Mailing Name: Not reported Mailing Street: Not reported Mailing City/State/ZipCode: Not reported Chemical Name: SULFURIC ACID

MAP FINDINGS Map ID

Direction Distance

EDR ID Number Elevation Site Database(s) **EPA ID Number**

CROWN LIFT TRUCKS (Continued)

S110152051

CAS Number: 7664939 Not reported Chemical EHS: **Chemical Contents:** Not reported Chemical Health Hazards: Not reported Chemical Max Daily Amount(pounds): Not reported Chemical Avg Daily Amount(pounds): Not reported Max Daily Range: 1,000 - 9,999

Year: 2008

Corporate Name: Crown Equipment Corporation Latitude: 40.454410000000003

-88.972200000000001 Longitude:

Fire Dept: Not reported LEPC: Not reported Owner: Not reported Owner Phone: Not reported Not reported Owner Street: Owner City/State/ZipCode: Not reported Mailing Name: Not reported Mailing Street: Not reported Mailing City/State/ZipCode: Not reported Chemical Name: SULFURIC ACID CAS Number: 7664939 Chemical EHS: Not reported **Chemical Contents:** Not reported Chemical Health Hazards: Not reported Chemical Max Daily Amount(pounds): Not reported Chemical Avg Daily Amount(pounds): Not reported

1,000 - 9,999

C30 **CROWN LIFT TRUCKS- BLOOMINGTON**

Max Daily Range:

1714 E. HAMILTON ROAD **BLOOMINGTON, IL 61704**

< 1/8 0.001 mi.

Site 5 of 7 in cluster C 4 ft.

Relative: TIER 2:

2017 Lower Year:

Corporate Name: Crown Equipment Corporation - Bloomington Actual: Latitude: 40.4544 850 ft.

Longitude: -88.9722 Facility Fax: 4196292311

Fire Dept: Bloomington Fire Department LEPC:

McLean

Owner: Crown Equipment Corporation

Owner Phone: 4196292311

40-44 South Washington Street Owner Street: Owner City/State/ZipCode: New Bremen, OH 45869 Mailing Name: Crown Equipment Corporation Mailing Street: 40-44 South Washington Street Mailing City/State/ZipCode: New Bremen, OH 45869-

Chemical Name: Lead CAS Number: 7439921 Chemical EHS: No

Chemical Contents: Pure, Solid, Chemical Health Hazards: Delayed, 10,000-24,999 Chemical Max Daily Amount(pounds): Chemical Avg Daily Amount(pounds): 5,000-9,999

TIER 2 S120932289

N/A

Direction Distance

Elevation Site Database(s) EPA ID Number

CROWN LIFT TRUCKS- BLOOMINGTON (Continued)

S120932289

EDR ID Number

Max Daily Range: Not reported

Year: 2017

Corporate Name: Crown Equipment Corporation - Bloomington

 Latitude:
 40.4544

 Longitude:
 -88.9722

 Facility Fax:
 4196292311

Fire Dept: Bloomington Fire Department

LEPC: McLean

Owner: Crown Equipment Corporation

Owner Phone: 4196292311

Owner Street: 40-44 South Washington Street
Owner City/State/ZipCode: New Bremen, OH 45869
Mailing Name: Crown Equipment Corporation
Mailing Street: 40-44 South Washington Street
Mailing City/State/ZipCode: New Bremen, OH 45869-

Chemical Name: Sulfuric Acid
CAS Number: 7664939
Chemical EHS: Yes

Chemical Contents: Pure, Liquid,

Chemical Health Hazards: Reactivity, Immediate,

Chemical Max Daily Amount(pounds): 1,000-4,999
Chemical Avg Daily Amount(pounds): 500-999
Max Daily Range: Not reported

Year: 2016

Corporate Name: Crown Equipment Corporation - Bloomington

 Latitude:
 40.4544

 Longitude:
 -88.9722

 Facility Fax:
 4196292311

Fire Dept: Bloomington Fire Department

LEPC: McLean

Owner: Crown Equipment Corporation

Owner Phone: 4196292311

Owner Street: 44 South Washington Street
Owner City/State/ZipCode: New Bremen, OH 45869
Mailing Name: Crown Equipment Corporation
Mailing Street: 44 South Washington Street
Mailing City/State/ZipCode: New Bremen, OH 45869-

CAS Number: 7439921
Chemical EHS: No
Chemical Contents: Pure, Solid,
Chemical Health Hazards: Delayed,
Chemical Max Daily Amount(pounds): 10,000-24,999
Chemical Avg Daily Amount(pounds): Not reported

Year: 2016

Chemical Name:

Corporate Name: Crown Equipment Corporation - Bloomington

Lead

 Latitude:
 40.4544

 Longitude:
 -88.9722

 Facility Fax:
 4196292311

Fire Dept: Bloomington Fire Department

LEPC: McLean

Owner: Crown Equipment Corporation

Owner Phone: 4196292311

Direction Distance

EDR ID Number Elevation Site Database(s) **EPA ID Number**

CROWN LIFT TRUCKS- BLOOMINGTON (Continued)

S120932289

Owner Street: 44 South Washington Street Owner City/State/ZipCode: New Bremen, OH 45869 Mailing Name: Crown Equipment Corporation Mailing Street: 44 South Washington Street Mailing City/State/ZipCode: New Bremen, OH 45869-

Chemical Name: Sulfuric Acid CAS Number: 7664939 Chemical EHS: Yes **Chemical Contents:** Pure, Liquid,

Chemical Health Hazards: Reactivity, Immediate,

1,000-4,999 Chemical Max Daily Amount(pounds): Chemical Avg Daily Amount(pounds): 1,000-4,999 Max Daily Range: Not reported

C31 **CROWN LIFT TRUCKS FINDS** 1010730574 **ECHO 1714 HAMILTON AVE** N/A

< 1/8

BLOOMINGTON, IL 61704

0.001 mi.

Site 6 of 7 in cluster C 4 ft.

Relative: FINDS:

Lower

110033603081 Registry ID: Actual:

850 ft.

Environmental Interest/Information System

ACES (Illinois - Agency Compliance And Enforcement System) is the

Illinois EPA Project to facilitate the permitting operations

RCRAInfo is a national information system that supports the Resource Conservation and Recovery Act (RCRA) program through the tracking of events and activities related to facilities that generate, transport, and treat, store, or dispose of hazardous waste. RCRAInfo allows RCRA program staff to track the notification, permit, compliance, and

corrective action activities required under RCRA.

Click this hyperlink while viewing on your computer to access additional FINDS: detail in the EDR Site Report.

ECHO:

Envid: 1010730574 Registry ID: 110033603081

DFR URL: http://echo.epa.gov/detailed-facility-report?fid=110033603081

C32 **CROWN LIFT TRUCKS** RCRA-CESQG 1016956536 1714 E HAMILTON RD ILR000184440

< 1/8 **BLOOMINGTON, IL 61704**

0.001 mi.

Site 7 of 7 in cluster C 4 ft.

Relative: RCRA-CESQG:

Lower Date form received by agency: 08/06/2014

Facility name: **CROWN LIFT TRUCKS** Actual: Facility address: 1714 E HAMILTON RD 850 ft. BLOOMINGTON, IL 61704

EPA ID: ILR000184440

Direction Distance Flevation

Elevation Site Database(s) EPA ID Number

CROWN LIFT TRUCKS (Continued)

1016956536

EDR ID Number

Contact: RON WADE

Contact address: 1714 E HAMILTON RD

BLOOMINGTON, IL 61704

Contact country: US

Contact telephone: 309-663-9200

Contact email: RON.WADE@CROWN.COM

EPA Region: 05

Classification: Conditionally Exempt Small Quantity Generator

Description: Handler: generates 100 kg or less of hazardous waste per calendar

month, and accumulates 1000 kg or less of hazardous waste at any time; or generates 1 kg or less of acutely hazardous waste per calendar month, and accumulates at any time: 1 kg or less of acutely hazardous waste; or 100 kg or less of any residue or contaminated soil, waste or other debris resulting from the cleanup of a spill, into or on any land or water, of acutely hazardous waste; or generates 100 kg or less of any residue or contaminated soil, waste or other debris resulting from the cleanup of a spill, into or on any land or water, of acutely hazardous waste during any calendar month, and accumulates at any time: 1 kg or less of acutely hazardous waste; or 100 kg or less of any residue or contaminated soil, waste or other debris resulting from

the cleanup of a spill, into or on any land or water, of acutely

hazardous waste

Owner/Operator Summary:

Owner/operator name: CROWN LIFT TRUCKS

Owner/operator address: Not reported

Not reported

Owner/operator country: US

Owner/operator telephone: Not reported
Owner/operator email: Not reported
Owner/operator fax: Not reported
Owner/operator extension: Not reported
Not reported
Not reported
Not reported
Private
Owner/Operator Type: Operator

Owner/Operator Type: Operator
Owner/Op start date: 04/03/2006
Owner/Op end date: Not reported

Owner/operator name: ROCK ROSE PROPERTIES LLC

Owner/operator address: PO BOX 5110

BLOOMINGTON, IL 61702

Owner/operator country: US

Owner/operator telephone: 309-662-8633 Owner/operator email: Not reported Not reported Owner/operator fax: Owner/operator extension: Not reported Legal status: Private Owner/Operator Type: Owner 06/08/2010 Owner/Op start date: Owner/Op end date: Not reported

Handler Activities Summary:

U.S. importer of hazardous waste: No Mixed waste (haz. and radioactive): No Recycler of hazardous waste: No Transporter of hazardous waste: No Treater, storer or disposer of HW: No

Direction Distance

EDR ID Number Elevation Site Database(s) **EPA ID Number**

CROWN LIFT TRUCKS (Continued)

1016956536

Underground injection activity: No On-site burner exemption: No Furnace exemption: No Used oil fuel burner: No Used oil processor: No User oil refiner: No Used oil fuel marketer to burner: No Used oil Specification marketer: Nο Used oil transfer facility: No Used oil transporter: No

D001 Waste code:

Waste name: **IGNITABLE WASTE**

Waste code: D005 Waste name: **BARIUM**

Waste code: D007

Waste name: CHROMIUM

Waste code: D008 Waste name: LEAD

Waste code: D035

Waste name: METHYL ETHYL KETONE

Waste code: D039

Waste name: **TETRACHLOROETHYLENE**

Waste code: F002

THE FOLLOWING SPENT HALOGENATED SOLVENTS: TETRACHLOROETHYLENE, Waste name:

METHYLENE CHLORIDE, TRICHLOROETHYLENE, 1,1,1-TRICHLOROETHANE,

CHLOROBENZENE, 1,1,2-TRICHLORO-1,2,2-TRIFLUOROETHANE,

ORTHO-DICHLOROBENZENE, TRICHLOROFLUOROMETHANE, AND 1,1,2,

TRICHLOROETHANE; ALL SPENT SOLVENT MIXTURES/BLENDS CONTAINING, BEFORE USE, A TOTAL OF TEN PERCENT OR MORE (BY VOLUME) OF ONE OR MORE OF THE ABOVE HALOGENATED SOLVENTS OR THOSE SOLVENTS LISTED IN F001, F004, AND F005; AND STILL BOTTOMS FROM THE RECOVERY OF THESE SPENT SOLVENTS AND

RCRA-CESQG

FINDS ECHO

SPENT SOLVENT MIXTURES.

Violation Status: No violations found

E33 **STARNET ENE** 1712 HAMILTON DR STE B < 1/8

BLOOMINGTON, IL 61704

0.015 mi. 80 ft. Site 2 of 2 in cluster E

RCRA-CESQG: Relative:

Lower Date form received by agency: 05/07/1999 Facility name: STARNET Actual:

Facility address: 1712 HAMILTON DR STE B 850 ft.

BLOOMINGTON, IL 61704

EPA ID: ILR000002758 Contact: HENRY ADAMS

Contact address: 1712 HAMILTON DR STE B

BLOOMINGTON, IL 61704

Contact country: US

Contact telephone: 309-664-6444 1000986745 ILR000002758

Direction Distance Elevation

vation Site Database(s) EPA ID Number

STARNET (Continued) 1000986745

Contact email: Not reported EPA Region: 05
Land type: Private

Classification: Conditionally Exempt Small Quantity Generator

Description: Handler: generates 100 kg or less of hazardous waste per calendar

month, and accumulates 1000 kg or less of hazardous waste at any time; or generates 1 kg or less of acutely hazardous waste per calendar month, and accumulates at any time: 1 kg or less of acutely hazardous waste; or 100 kg or less of any residue or contaminated soil, waste or other debris resulting from the cleanup of a spill, into or on any land or water, of acutely hazardous waste; or generates 100 kg or less of any residue or contaminated soil, waste or other debris resulting from the cleanup of a spill, into or on any land or water, of acutely hazardous waste during any calendar month, and accumulates at any time: 1 kg or less of acutely hazardous waste; or 100 kg or less of any residue or contaminated soil, waste or other debris resulting from the cleanup of a spill, into or on any land or water, of acutely

hazardous waste

Owner/Operator Summary:

Owner/operator name: JULY 25TH CORP THE
Owner/operator address: 1712 HAMILTON DR STE B

BLOOMINGTON, IL 61704

Owner/operator country: Not reported Owner/operator telephone: 309-664-6444 Owner/operator email: Not reported Owner/operator fax: Not reported Owner/operator extension: Not reported Legal status: Private Owner/Operator Type: Owner Owner/Op start date: Not reported Owner/Op end date: Not reported

Handler Activities Summary:

U.S. importer of hazardous waste: No Mixed waste (haz. and radioactive): No Recycler of hazardous waste: No Transporter of hazardous waste: No Treater, storer or disposer of HW: No Underground injection activity: Nο On-site burner exemption: No Furnace exemption: No Used oil fuel burner: No Used oil processor: No User oil refiner: No Used oil fuel marketer to burner: No Used oil Specification marketer: No Used oil transfer facility: No Used oil transporter: No

. Waste code: D001

. Waste name: IGNITABLE WASTE

Historical Generators:

Date form received by agency: 03/28/1995 Site name: STARNET **EDR ID Number**

Direction Distance

Elevation Site Database(s) EPA ID Number

STARNET (Continued) 1000986745

Classification: Small Quantity Generator

Waste code: D001

. Waste name: IGNITABLE WASTE

Violation Status: No violations found

Evaluation Action Summary:

Evaluation date: 05/07/1999

Evaluation: COMPLIANCE ASSISTANCE VISIT

Area of violation:

Date achieved compliance:

Evaluation lead agency:

Not reported

Not reported

State

FINDS:

Registry ID: 110005931698

Environmental Interest/Information System

ACES (Illinois - Agency Compliance And Enforcement System) is the

Illinois EPA Project to facilitate the permitting operations

RCRAInfo is a national information system that supports the Resource Conservation and Recovery Act (RCRA) program through the tracking of events and activities related to facilities that generate, transport, and treat, store, or dispose of hazardous waste. RCRAInfo allows RCRA program staff to track the notification, permit, compliance, and

corrective action activities required under RCRA.

<u>Click this hyperlink</u> while viewing on your computer to access additional FINDS: detail in the EDR Site Report.

ECHO:

Envid: 1000986745 Registry ID: 110005931698

DFR URL: http://echo.epa.gov/detailed-facility-report?fid=110005931698

I34 CENTURY CHERVROLET NISSAN UST U000795011
ENE 1602 S MORRISSEY DR N/A

< 1/8 BLOOMINGTON, IL 61701

0.077 mi.

409 ft. Site 1 of 3 in cluster I

Relative: UST:

 Lower
 Facility ID:
 4023414

 Actual:
 Facility Status:
 CLOSED

 850 ft.
 Facility Type:
 AUTO DEALER

 Owner Id:
 U0008015

 Owner Name:
 Johnny Martin Co

Owner Address: Box 195

Owner City,St,Zip: Bloomington, IL 61701

Tank Number:

Tank Status:RemovedTank Capacity:99

Tank Substance: Not reported

EDR ID Number

Direction Distance Elevation

on Site Database(s) EPA ID Number

CENTURY CHERVROLET NISSAN (Continued)

U000795011

EDR ID Number

Last Used Date: Not reported 6/23/1986 OSFM First Notify Date: Red Tag Issue Date: Not reported Install Date: Not reported Green Tag Decal: Not reported **Green Tag Issue Date:** Not reported **Green Tag Expire Date:** Not reported Fee Due: Not reported Motor Fuel Permit Inspection Date: Not reported Motor Fuel Permit Expiration Date: Not reported MOTOR FUEL TYPE: Not reported Pending Nov:

IEMA: Not reported Equipment Type: Not reported Equipment: Not reported Equipment: Not reported Last Passing Date: Not reported Test Expire Date: Not reported Removed Date: 6/15/1994 Abandoned Date: Not reported

Tank Number: 2
Tank Status: Removed
Tank Capacity: 99

Tank Substance: Not reported Last Used Date: Not reported 6/23/1986 OSFM First Notify Date: Red Tag Issue Date: Not reported Install Date: Not reported **Green Tag Decal:** Not reported Green Tag Issue Date: Not reported **Green Tag Expire Date:** Not reported Fee Due: Not reported Motor Fuel Permit Inspection Date: Not reported

Not reported

MOTOR FUEL TYPE: Not reported Pending Nov: N

Motor Fuel Permit Expiration Date:

IEMA: Not reported Equipment Type: Not reported Equipment: Not reported Last Passing Date: Not reported Test Expire Date: Not reported Removed Date: 6/15/1994 Abandoned Date: Not reported

Tank Number: 3

Tank Status: Removed Tank Capacity: 99 Tank Substance: Used Oil Last Used Date: Not reported OSFM First Notify Date: 6/23/1986 Red Tag Issue Date: Not reported Install Date: Not reported **Green Tag Decal:** Not reported Green Tag Issue Date: Not reported **Green Tag Expire Date:** Not reported

Direction Distance Elevation

n Site Database(s) EPA ID Number

CENTURY CHERVROLET NISSAN (Continued)

U000795011

EDR ID Number

Fee Due:

Motor Fuel Permit Inspection Date:

Motor Fuel Permit Expiration Date:

MOTOR FUEL TYPE:

Not reported

Not reported

Not reported

Pending Nov:

IEMA:

Rot reported
Equipment Type:

Requipment:

Not reported
Equipment:

Not reported
Not reported
Not reported
Not reported
Test Expire Date:

Removed Date:

Abandoned Date:

Not reported
Not reported
Not reported
Not reported
Not reported

Tank Number: 4
Tank Status: F

Removed Tank Capacity: 5000 Tank Substance: Gasoline Last Used Date: 6/1/1982 OSFM First Notify Date: 6/23/1986 Red Tag Issue Date: Not reported Install Date: 1/1/1965 **Green Tag Decal:** Not reported **Green Tag Issue Date:** Not reported Not reported **Green Tag Expire Date:** Fee Due: Not reported Motor Fuel Permit Inspection Date: Not reported Motor Fuel Permit Expiration Date: Not reported MOTOR FUEL TYPE: Not reported

Pending Nov: N

IEMA: Not reported Equipment Type: Not reported Equipment: Not reported Equipment: Not reported Last Passing Date: Not reported Test Expire Date: Not reported Removed Date: 12/2/1992 Abandoned Date: Not reported

Tank Number: 5

Tank Status: Removed Tank Capacity: 5000 Tank Substance: Gasoline Last Used Date: 6/1/1982 OSFM First Notify Date: 6/23/1986 Red Tag Issue Date: Not reported Install Date: 1/1/1965 **Green Tag Decal:** Not reported Green Tag Issue Date: Not reported Not reported **Green Tag Expire Date:** Not reported Fee Due: Motor Fuel Permit Inspection Date: Not reported Motor Fuel Permit Expiration Date: Not reported Not reported

MOTOR FUEL TYPE: N Pending Nov: N

IEMA: Not reported Equipment Type: Not reported

Direction Distance

Elevation Site Database(s) EPA ID Number

CENTURY CHERVROLET NISSAN (Continued)

U000795011

ECHO

EDR ID Number

Equipment: Not reported
Last Passing Date: Not reported
Test Expire Date: Not reported
Removed Date: 12/2/1992
Abandoned Date: Not reported

 I35
 CENTURY BODY SHOP
 RCRA-SQG
 1000422633

 ENE
 1602 S MORRISSEY
 FINDS
 ILD984787382

< 1/8 BLOOMINGTON, IL 61701

0.077 mi.

409 ft. Site 2 of 3 in cluster I

Relative: RCRA-SQG:

Lower Date form received by agency: 06/18/1990

Actual: Facility name: CENTURY BODY SHOP 850 ft. Facility address: 1602 S MORRISSEY

BLOOMINGTON, IL 61701

EPA ID: ILD984787382
Contact: WALLY BARKER
Contact address: 1602 S MORRISSEY

BLOOMINGTON, IL 61701

Contact country: US

Contact telephone: 309-663-4311 Contact email: Not reported

EPA Region: 05

Classification: Small Small Quantity Generator

Description: Handler: generates more than 100 and less than 1000 kg of hazardous

waste during any calendar month and accumulates less than 6000 kg of hazardous waste at any time; or generates 100 kg or less of hazardous waste during any calendar month, and accumulates more than 1000 kg of

hazardous waste at any time

Owner/Operator Summary:

Owner/operator name: STOLKIN MARK
Owner/operator address: Not reported

Not reported

Owner/operator country: Not reported Owner/operator telephone: Not reported Owner/operator email: Not reported Owner/operator fax: Not reported Owner/operator extension: Not reported Legal status: Private Owner/Operator Type: Owner Owner/Op start date: Not reported Owner/Op end date: Not reported

Handler Activities Summary:

U.S. importer of hazardous waste: No Mixed waste (haz. and radioactive): No Recycler of hazardous waste: No Transporter of hazardous waste: No Treater, storer or disposer of HW: No Underground injection activity: No On-site burner exemption: No Furnace exemption: No Used oil fuel burner: No Used oil processor: No Map ID MAP FINDINGS
Direction

Distance Elevation Site EDR ID Number

Database(s) EPA ID Number

CENTURY BODY SHOP (Continued)

1000422633

User oil refiner: No
Used oil fuel marketer to burner: No
Used oil Specification marketer: No
Used oil transfer facility: No
Used oil transporter: No

. Waste code: D000
. Waste name: Not Defined

. Waste code: D001

. Waste name: IGNITABLE WASTE

Waste code: F003

. Waste name: THE FOLLOWING SPENT NONHALOGENATED SOLVENTS: XYLENE, ACETONE, ETHYL

ACETATE, ETHYL BENZENE, ETHYL ETHER, METHYL ISOBUTYL KETONE, N-BUTYL

ALCOHOL, CYCLOHEXANONE, AND METHANOL; ALL SPENT SOLVENT
MIXTURES/BLENDS CONTAINING, BEFORE USE, ONLY THE ABOVE SPENT
NONHALOGENATED SOLVENTS; AND ALL SPENT SOLVENT MIXTURES/BLENDS
CONTAINING, BEFORE USE, ONE OR MORE OF THE ABOVE NONHALOGENATED
SOLVENTS, AND A TOTAL OF TEN PERCENT OR MORE (BY VOLUME) OF ONE OR
MORE OF THOSE SOLVENTS LISTED IN F001, F002, F004, AND F005; AND STILL

BOTTOMS FROM THE RECOVERY OF THESE SPENT SOLVENTS AND SPENT SOLVENT MIXTURES.

Waste code: F005

Waste name: THE FOLLOWING SPENT NONHALOGENATED SOLVENTS: TOLUENE, METHYL ETHYL

KETONE, CARBON DISULFIDE, ISOBUTANOL, PYRIDINE, BENZENE,

2-ETHOXYETHANOL, AND 2-NITROPROPANE; ALL SPENT SOLVENT MIXTURES/BLENDS CONTAINING, BEFORE USE, A TOTAL OF TEN PERCENT OR MORE (BY VOLUME) OF ONE OR MORE OF THE ABOVE NONHALOGENATED SOLVENTS OR THOSE SOLVENTS LISTED IN F001, F002, OR F004; AND STILL BOTTOMS FROM THE RECOVERY OF

THESE SPENT SOLVENTS AND SPENT SOLVENT MIXTURES.

Violation Status: No violations found

FINDS:

Registry ID: 110005875259

Environmental Interest/Information System

RCRAInfo is a national information system that supports the Resource Conservation and Recovery Act (RCRA) program through the tracking of events and activities related to facilities that generate, transport,

and treat, store, or dispose of hazardous waste. RCRAInfo allows RCRA program staff to track the notification, permit, compliance, and

corrective action activities required under RCRA.

<u>Click this hyperlink</u> while viewing on your computer to access additional FINDS: detail in the EDR Site Report.

ECHO:

Envid: 1000422633 Registry ID: 110005875259

DFR URL: http://echo.epa.gov/detailed-facility-report?fid=110005875259

Direction Distance

Elevation Site Database(s) EPA ID Number

 I36
 CENTURY CHEVY BODY SHOP
 RCRA-CESQG
 1000422628

 ENE
 1602 S MORRISEY
 FINDS
 ILD033813619

BLOOMINGTON, IL 61702 ECHO

< 1/8 0.077 mi.

409 ft. Site 3 of 3 in cluster I RCRA-CESQG:

Lower Date form received by agency: 02/10/2000

Actual: Facility name: CENTURY CHEVY BODY SHOP

850 ft. Facility address: 1602 S MORRISEY

BLOOMINGTON, IL 61702

EPA ID: ILD033813619
Contact: WALLEY BARKER
Contact address: 1602 S MORRISEY

BLOOMINGTON, IL 61702

Contact country: US

Contact telephone: 309-663-4311 Contact email: Not reported

EPA Region: 05 Land type: Private

Classification: Conditionally Exempt Small Quantity Generator

Description: Handler: generates 100 kg or less of hazardous waste per calendar

month, and accumulates 1000 kg or less of hazardous waste at any time; or generates 1 kg or less of acutely hazardous waste per calendar month, and accumulates at any time: 1 kg or less of acutely hazardous waste; or 100 kg or less of any residue or contaminated soil, waste or other debris resulting from the cleanup of a spill, into or on any land or water, of acutely hazardous waste; or generates 100 kg or less of any residue or contaminated soil, waste or other debris resulting from the cleanup of a spill, into or on any land or water, of acutely hazardous waste during any calendar month, and accumulates at any time: 1 kg or less of acutely hazardous waste; or 100 kg or less of any residue or contaminated soil, waste or other debris resulting from

the cleanup of a spill, into or on any land or water, of acutely

hazardous waste

Owner/Operator Summary:

Owner/operator name: YOUNG DAN
Owner/operator address: 3210 E 96TH ST

INDIANAPOLIS, IN 46240

Owner/operator country: Not reported Owner/operator telephone: 317-846-6666 Owner/operator email: Not reported Owner/operator fax: Not reported Owner/operator extension: Not reported Legal status: Private Owner/Operator Type: Owner Owner/Op start date: Not reported Owner/Op end date: Not reported

Owner/operator name: NAME NOT REPORTED
Owner/operator address: ADDRESS NOT REPORTED

CITY NOT REPORTED, AK 99998

Owner/operator country: Not reported
Owner/operator telephone: 312-555-1212
Owner/operator email: Not reported
Owner/operator fax: Not reported
Owner/operator extension: Not reported
Legal status: Private

EDR ID Number

Map ID MAP FINDINGS
Direction

Distance EDR ID Number Elevation Site EDR ID Number Database(s) EPA ID Number

CENTURY CHEVY BODY SHOP (Continued)

1000422628

Owner/Operator Type: Operator
Owner/Op start date: Not reported
Owner/Op end date: Not reported

Handler Activities Summary:

U.S. importer of hazardous waste: No Mixed waste (haz. and radioactive): No Recycler of hazardous waste: No Transporter of hazardous waste: No Treater, storer or disposer of HW: No Underground injection activity: No On-site burner exemption: Nο Furnace exemption: No Used oil fuel burner: No Used oil processor: No User oil refiner: No Used oil fuel marketer to burner: No Used oil Specification marketer: No Used oil transfer facility: No Used oil transporter: No

Waste code: D001

. Waste name: IGNITABLE WASTE

Waste code: F002

Waste name: THE FOLLOWING SPENT HALOGENATED SOLVENTS: TETRACHLOROETHYLENE,

METHYLENE CHLORIDE, TRICHLOROETHYLENE, 1,1,1-TRICHLOROETHANE,

CHLOROBENZENE, 1,1,2-TRICHLORO-1,2,2-TRIFLUOROETHANE,

ORTHO-DICHLOROBENZENE, TRICHLOROFLUOROMETHANE, AND 1,1,2,

TRICHLOROETHANE; ALL SPENT SOLVENT MIXTURES/BLENDS CONTAINING, BEFORE USE, A TOTAL OF TEN PERCENT OR MORE (BY VOLUME) OF ONE OR MORE OF THE ABOVE HALOGENATED SOLVENTS OR THOSE SOLVENTS LISTED IN F001, F004, AND F005; AND STILL BOTTOMS FROM THE RECOVERY OF THESE SPENT SOLVENTS AND

SPENT SOLVENT MIXTURES.

Waste code: F003

. Waste name: THE FOLLOWING SPENT NONHALOGENATED SOLVENTS: XYLENE, ACETONE, ETHYL

ACETATE, ETHYL BENZENE, ETHYL ETHER, METHYL ISOBUTYL KETONE, N-BUTYL

ALCOHOL, CYCLOHEXANONE, AND METHANOL; ALL SPENT SOLVENT MIXTURES/BLENDS CONTAINING, BEFORE USE, ONLY THE ABOVE SPENT NONHALOGENATED SOLVENTS; AND ALL SPENT SOLVENT MIXTURES/BLENDS CONTAINING, BEFORE USE, ONE OR MORE OF THE ABOVE NONHALOGENATED SOLVENTS, AND A TOTAL OF TEN PERCENT OR MORE (BY VOLUME) OF ONE OR MORE OF THOSE SOLVENTS LISTED IN F001, F002, F004, AND F005; AND STILL BOTTOMS FROM THE RECOVERY OF THESE SPENT SOLVENTS AND SPENT SOLVENT

MIXTURES.

. Waste code: F004

. Waste name: THE FOLLOWING SPENT NONHALOGENATED SOLVENTS: CRESOLS, CRESYLIC ACID,

AND NITROBENZENE; AND THE STILL BOTTOMS FROM THE RECOVERY OF THESE SOLVENTS; ALL SPENT SOLVENT MIXTURES/BLENDS CONTAINING, BEFORE USE, A TOTAL OF TEN PERCENT OR MORE (BY VOLUME) OF ONE OR MORE OF THE ABOVE NONHALOGENATED SOLVENTS OR THOSE SOLVENTS LISTED IN F001, F002, AND F005; AND STILL BOTTOMS FROM THE RECOVERY OF THESE SPENT SOLVENTS AND

SPENT SOLVENT MIXTURES.

. Waste code: F005

Map ID MAP FINDINGS
Direction

Distance EDR ID Number Elevation Site EDR ID Number Database(s) EPA ID Number

CENTURY CHEVY BODY SHOP (Continued)

1000422628

. Waste name: THE FOLLOWING SPENT NONHALOGENATED SOLVENTS: TOLUENE, METHYL ETHYL

KETONE, CARBON DISULFIDE, ISOBUTANOL, PYRIDINE, BENZENE,

2-ETHOXYETHANOL, AND 2-NITROPROPANE; ALL SPENT SOLVENT MIXTURES/BLENDS CONTAINING, BEFORE USE, A TOTAL OF TEN PERCENT OR MORE (BY VOLUME) OF ONE OR MORE OF THE ABOVE NONHALOGENATED SOLVENTS OR THOSE SOLVENTS LISTED IN F001, F002, OR F004; AND STILL BOTTOMS FROM THE RECOVERY OF

THESE SPENT SOLVENTS AND SPENT SOLVENT MIXTURES.

Historical Generators:

Date form received by agency: 10/06/1986

Site name: CENTURY CHEVY BODY SHOP
Classification: Small Quantity Generator

. Waste code: D000
. Waste name: Not Defined

. Waste code: D001

Waste name: IGNITABLE WASTE

. Waste code: F002

Waste name: THE FOLLOWING SPENT HALOGENATED SOLVENTS: TETRACHLOROETHYLENE,

METHYLENE CHLORIDE, TRICHLOROETHYLENE, 1,1,1-TRICHLOROETHANE,

CHLOROBENZENE, 1,1,2-TRICHLORO-1,2,2-TRIFLUOROETHANE,

ORTHO-DICHLOROBENZENE, TRICHLOROFLUOROMETHANE, AND 1,1,2,

TRICHLOROETHANE; ALL SPENT SOLVENT MIXTURES/BLENDS CONTAINING, BEFORE USE, A TOTAL OF TEN PERCENT OR MORE (BY VOLUME) OF ONE OR MORE OF THE ABOVE HALOGENATED SOLVENTS OR THOSE SOLVENTS LISTED IN F001, F004, AND F005; AND STILL BOTTOMS FROM THE RECOVERY OF THESE SPENT SOLVENTS AND

SPENT SOLVENT MIXTURES.

Waste code: F003

. Waste name: THE FOLLOWING SPENT NONHALOGENATED SOLVENTS: XYLENE, ACETONE, ETHYL

ACETATE, ETHYL BENZENE, ETHYL ETHER, METHYL ISOBUTYL KETONE, N-BUTYL ALCOHOL, CYCLOHEXANONE, AND METHANOL; ALL SPENT SOLVENT MIXTURES/BLENDS CONTAINING, BEFORE USE, ONLY THE ABOVE SPENT NONHALOGENATED SOLVENTS; AND ALL SPENT SOLVENT MIXTURES/BLENDS CONTAINING, BEFORE USE, ONE OR MORE OF THE ABOVE NONHALOGENATED SOLVENTS, AND A TOTAL OF TEN PERCENT OR MORE (BY VOLUME) OF ONE OR MORE OF THOSE SOLVENTS LISTED IN F001, F002, F004, AND F005; AND STILL BOTTOMS FROM THE RECOVERY OF THESE SPENT SOLVENTS AND SPENT SOLVENT

MIXTURES.

. Waste code: F004

. Waste name: THE FOLLOWING SPENT NONHALOGENATED SOLVENTS: CRESOLS, CRESYLIC ACID,

AND NITROBENZENE; AND THE STILL BOTTOMS FROM THE RECOVERY OF THESE SOLVENTS; ALL SPENT SOLVENT MIXTURES/BLENDS CONTAINING, BEFORE USE, A TOTAL OF TEN PERCENT OR MORE (BY VOLUME) OF ONE OR MORE OF THE ABOVE NONHALOGENATED SOLVENTS OR THOSE SOLVENTS LISTED IN F001, F002, AND F005; AND STILL BOTTOMS FROM THE RECOVERY OF THESE SPENT SOLVENTS AND

SPENT SOLVENT MIXTURES.

Waste code: F005

Waste name: THE FOLLOWING SPENT NONHALOGENATED SOLVENTS: TOLUENE, METHYL ETHYL

KETONE, CARBON DISULFIDE, ISOBUTANOL, PYRIDINE, BENZENE,

2-ETHOXYETHANOL, AND 2-NITROPROPANE; ALL SPENT SOLVENT MIXTURES/BLENDS CONTAINING, BEFORE USE, A TOTAL OF TEN PERCENT OR MORE (BY VOLUME) OF ONE OR MORE OF THE ABOVE NONHALOGENATED SOLVENTS OR THOSE SOLVENTS

MAP FINDINGS Map ID

Direction Distance

EDR ID Number Elevation Site Database(s) **EPA ID Number**

CENTURY CHEVY BODY SHOP (Continued)

1000422628

LISTED IN F001, F002, OR F004; AND STILL BOTTOMS FROM THE RECOVERY OF THESE SPENT SOLVENTS AND SPENT SOLVENT MIXTURES.

Facility Has Received Notices of Violations:

Regulation violated: Not reported Not reported Area of violation: Date violation determined: Not reported Not reported Date achieved compliance: Violation lead agency: Not reported Enforcement action: Not reported Enforcement action date: Not reported Enf. disposition status: Not reported Not reported Enf. disp. status date: Enforcement lead agency: Not reported Proposed penalty amount: Not reported Not reported Final penalty amount: Paid penalty amount: Not reported

Evaluation Action Summary:

Evaluation date: 09/04/2003

Evaluation: COMPLIANCE ASSISTANCE VISIT

Area of violation: Not reported Date achieved compliance: Not reported

Evaluation lead agency: State Contractor/Grantee

Evaluation date: 05/05/2000

Evaluation: COMPLIANCE ASSISTANCE VISIT

Area of violation: Not reported Date achieved compliance: Not reported Evaluation lead agency: State

Evaluation date: 02/10/2000

COMPLIANCE ASSISTANCE VISIT Evaluation:

Not reported Area of violation: Date achieved compliance: Not reported Evaluation lead agency: State

FINDS:

Registry ID: 110005826213

Environmental Interest/Information System

RCRAInfo is a national information system that supports the Resource Conservation and Recovery Act (RCRA) program through the tracking of events and activities related to facilities that generate, transport, and treat, store, or dispose of hazardous waste. RCRAInfo allows RCRA program staff to track the notification, permit, compliance, and corrective action activities required under RCRA.

Click this hyperlink while viewing on your computer to access additional FINDS: detail in the EDR Site Report.

ECHO:

Envid: 1000422628 Registry ID: 110005826213

Direction Distance

EDR ID Number Elevation Site **EPA ID Number** Database(s)

CENTURY CHEVY BODY SHOP (Continued)

1000422628

ECHO

DFR URL: http://echo.epa.gov/detailed-facility-report?fid=110005826213

J37 BRANDT TRUCK LINE INC. RCRA-CESQG 1000311067 NE 1619 S MORRISSEY **FINDS** ILD984770602

BLOOMINGTON, IL 61704

< 1/8 0.093 mi.

491 ft. Site 1 of 2 in cluster J

Relative: RCRA-CESQG:

Lower Date form received by agency: 04/17/2012

PILLAR PROPERTIES IX LLC Facility name: Actual: Facility address: 1619 S MORRISSEY AVE 851 ft. **BLOOMINGTON, IL 61701**

> EPA ID: ILD984770602

STEVE E HENDERSON Contact:

Contact address: Not reported Not reported

Contact country: US

217-365-4165 Contact telephone: Not reported Contact email: EPA Region: 05

Land type: Private

Classification: Conditionally Exempt Small Quantity Generator

Handler: generates 100 kg or less of hazardous waste per calendar Description: month, and accumulates 1000 kg or less of hazardous waste at any time;

or generates 1 kg or less of acutely hazardous waste per calendar month, and accumulates at any time: 1 kg or less of acutely hazardous waste; or 100 kg or less of any residue or contaminated soil, waste or other debris resulting from the cleanup of a spill, into or on any land or water, of acutely hazardous waste; or generates 100 kg or less of any residue or contaminated soil, waste or other debris resulting from the cleanup of a spill, into or on any land or water, of acutely hazardous waste during any calendar month, and accumulates at any time: 1 kg or less of acutely hazardous waste; or 100 kg or less of any residue or contaminated soil, waste or other debris resulting from

the cleanup of a spill, into or on any land or water, of acutely

hazardous waste

Owner/Operator Summary:

PILLAR PROPERTIES Owner/operator name:

Owner/operator address: Not reported Not reported

Owner/operator country: US

Owner/operator telephone: Not reported Owner/operator email: Not reported Owner/operator fax: Not reported Owner/operator extension: Not reported Private Legal status: Owner/Operator Type: Owner Owner/Op start date: 04/19/2012 Owner/Op end date: Not reported

Owner/operator name: STEVEN HENDERSON

Owner/operator address: Not reported

Not reported

Owner/operator country: US

Owner/operator telephone: Not reported

Direction Distance Elevation

vation Site Database(s) EPA ID Number

BRANDT TRUCK LINE INC. (Continued)

1000311067

EDR ID Number

Owner/operator email: Not reported
Owner/operator fax: Not reported
Owner/operator extension: Not reported
Legal status: Private
Owner/Operator Type: Operator
Owner/Op start date: 04/19/2012
Owner/Op end date: Not reported

Handler Activities Summary:

U.S. importer of hazardous waste: No Mixed waste (haz. and radioactive): No Recycler of hazardous waste: No Transporter of hazardous waste: No Treater, storer or disposer of HW: No Underground injection activity: No On-site burner exemption: No Furnace exemption: No Used oil fuel burner: No Used oil processor: No User oil refiner: No Used oil fuel marketer to burner: Nο Used oil Specification marketer: No Used oil transfer facility: No Used oil transporter: No

Waste code: D001

. Waste name: IGNITABLE WASTE

Historical Generators:

Date form received by agency: 11/01/2007

Site name: BRANDT TRUCK LINE INC Classification: Not a generator, verified

Date form received by agency: 03/01/1989

Site name: BRANDT TRUCK LINE INC Classification: Large Quantity Generator

. Waste code: D000
. Waste name: Not Defined

Waste code: D001

. Waste name: IGNITABLE WASTE

Facility Has Received Notices of Violations:

Regulation violated: SR - 722.140(b)

Area of violation: Generators - Records/Reporting

Date violation determined: 02/06/2002
Date achieved compliance: 06/21/2002
Violation lead agency: State

Enforcement action: VIOLATION NOTICE (VN)

Enforcement action date: 04/11/2002
Enf. disposition status: Not reported
Enf. disp. status date: Not reported
Enforcement lead agency: State
Proposed penalty amount: Not reported
Final penalty amount: Not reported

Direction Distance

Elevation Site Database(s) EPA ID Number

BRANDT TRUCK LINE INC. (Continued)

1000311067

EDR ID Number

Paid penalty amount: Not reported

Regulation violated: SR - 722.140(a)

Area of violation: Generators - Records/Reporting

Date violation determined: 02/06/2002
Date achieved compliance: 06/21/2002
Violation lead agency: State

Enforcement action: VIOLATION NOTICE (VN)

Enforcement action date: 04/11/2002
Enf. disposition status: Not reported
Enf. disp. status date: Not reported
Enforcement lead agency: State
Proposed penalty amount: Not reported
Final penalty amount: Not reported
Paid penalty amount: Not reported

Evaluation Action Summary:

Evaluation date: 06/20/2002

Evaluation: NON-FINANCIAL RECORD REVIEW

Area of violation:

Date achieved compliance:

Evaluation lead agency:

Not reported

Not reported

State

Evaluation date: 02/06/2002

Evaluation: COMPLIANCE EVALUATION INSPECTION ON-SITE

Area of violation: Generators - Records/Reporting

Date achieved compliance: 06/21/2002 Evaluation lead agency: State

FINDS:

Registry ID: 110005868828

Environmental Interest/Information System

ACES (Illinois - Agency Compliance And Enforcement System) is the Illinois EPA Project to facilitate the permitting operations

US National Pollutant Discharge Elimination System (NPDES) module of the Compliance Information System (ICIS) tracks surface water permits issued under the Clean Water Act. Under NPDES, all facilities that discharge pollutants from any point source into waters of the United States are required to obtain a permit. The permit will likely contain limits on what can be discharged, impose monitoring and reporting requirements, and include other provisions to ensure that the discharge does not adversely affect water quality.

<u>Click this hyperlink</u> while viewing on your computer to access additional FINDS: detail in the EDR Site Report.

ECHO:

Envid: 1000311067 Registry ID: 110005868828

DFR URL: http://echo.epa.gov/detailed-facility-report?fid=110005868828

Direction Distance

Distance EDR ID Number Elevation Site EDR ID Number Database(s) EPA ID Number

J38 HALE COSMECEUTICALS WAREHOUSE LUST U001145708
NE 1619 MORRISSEY DRIVE UST N/A

NE 1619 MORRISSEY DRIVE < 1/8 BLOOMINGTON, IL 61701

0.093 mi.

491 ft. Site 2 of 2 in cluster J

Relative: LUST:

 Lower
 Incident Num:
 961574

 Actual:
 IL EPA Id:
 1130205071

 851 ft.
 Product:
 Gasoline

 IEMA Date:
 1996-08-29

 Project Manager:
 Hawbaker

Project Manager Phone:

Email: Carol.Hawbaker@illinois.gov

(217) 782-5713

PRP Name: Brandt Truck Line
PRP Contact: Robert Porter
PRP Address: P.O. Box 97

PRP City,St,Zip: Bloomington, IL 61702

PRP Phone: Not reported Site Classification: NFA Section 57.5(g) Letter: 732

Date Section 57.5(g) Letter: Not reported Non LUST Determination Letter: Not reported 1996-11-08 45 Report Received: 1997-04-17 NFA/NFR Letter: 2002-05-22 NFR Date Recorded: 2002-08-30

 Incident Num:
 992684

 IL EPA Id:
 1130205071

 Product:
 Diesel

 IEMA Date:
 1999-12-06

 Project Manager:
 Hawbaker

 Project Manager Phone:
 (217) 782-5713

Email: Carol.Hawbaker@illinois.gov

PRP Name: Brandt Truck Line
PRP Contact: Robert Porter
PRP Address: P.O. Box 97

PRP City,St,Zip: Bloomington, IL 61702

 PRP Phone:
 3096623341

 Site Classification:
 NFA

 Section 57.5(g) Letter:
 732

Date Section 57.5(g) Letter: Not reported Non LUST Determination Letter: Not reported 1999-12-22 45 Report Received: 2000-01-12 NFA/NFR Letter: 2002-05-22 NFR Date Recorded: Not reported 1999-12-22 2000-01-30

Incident Num: 930052 IL EPA Id: 1130205071 Product: Used Oil IEMA Date: 1993-01-06 Project Manager: Haskins Project Manager Phone: Not reported Email: Not reported PRP Name: **Brandt Truck Line** PRP Contact: Del Oatman PRP Address: P.O. Box 97

Direction Distance

Elevation Site Database(s) EPA ID Number

HALE COSMECEUTICALS WAREHOUSE (Continued)

U001145708

EDR ID Number

PRP City,St,Zip: Bloomington, IL 61702

PRP Phone: Not reported Site Classification: Not reported

Section 57.5(g) Letter: 731

UST:

Facility ID: 4031479
Facility Status: CLOSED

Facility Type: TRUCKING COMPANY

Owner Id: U0036715
Owner Name: Potini Group, LLC

Owner Address: 2011 S. Main Street, Suite 104
Owner City, St, Zip: Bloomington, IL 61704

Tank Number: 1

Tank Status: Removed Tank Capacity: 2500 Used Oil Tank Substance: 12/14/2011 Last Used Date: OSFM First Notify Date: 10/27/1992 Red Tag Issue Date: Not reported Install Date: 11/30/1992 **Green Tag Decal:** L007783 Green Tag Issue Date: 9/28/2010 **Green Tag Expire Date:** 12/31/2012 Fee Due: \$0.00

Motor Fuel Permit Inspection Date: Not reported Motor Fuel Permit Expiration Date: Not reported MOTOR FUEL TYPE: Not reported

Pending Nov:

IEMA: , 93-0052, 930062, 99-2684 Equipment Type: Corrosion Prot - Piping

Equipment: Gravity Feed
Last Passing Date: N/A
Test Expire Date: N/A
Removed Date: 2/4/2013
Abandoned Date: Not reported

Tank Number: 2

Tank Status: Removed 4000 Tank Capacity: Tank Substance: Diesel Fuel Last Used Date: 12/10/1998 OSFM First Notify Date: 3/17/1986 Red Tag Issue Date: Not reported Install Date: 1/1/1983 L007783 **Green Tag Decal: Green Tag Issue Date:** 9/28/2010 **Green Tag Expire Date:** 12/31/2012 Fee Due: \$0.00

Direction Distance Elevation

vation Site Database(s) EPA ID Number

HALE COSMECEUTICALS WAREHOUSE (Continued)

U001145708

EDR ID Number

Motor Fuel Permit Inspection Date:

Motor Fuel Permit Expiration Date:

MOTOR FUEL TYPE:

Not reported

Not reported

Pending Nov: N

IEMA:
Requipment Type:
Requipment:
Not reported
Equipment:
Not reported
Last Passing Date:
Not reported
Test Expire Date:
Removed Date:
Abandoned Date:
Not reported
Not reported
Not reported
Not reported
Not reported

Tank Number: 3 Tank Status: Removed Tank Capacity: 8000 Diesel Fuel Tank Substance: 12/10/1998 Last Used Date: **OSFM First Notify Date:** 3/17/1986 Red Tag Issue Date: Not reported Install Date: 1/1/1983 **Green Tag Decal:** L007783 **Green Tag Issue Date:** 9/28/2010 **Green Tag Expire Date:** 12/31/2012 Fee Due: \$0.00

Motor Fuel Permit Inspection Date:

Motor Fuel Permit Expiration Date:

MOTOR FUEL TYPE:

Not reported

Not reported

Pending Nov:

IEMA: Not reported Equipment Type: Not reported Equipment: Not reported Equipment: Not reported Last Passing Date: Not reported Test Expire Date: Not reported Removed Date: 6/20/2000 Abandoned Date: Not reported

Tank Number: 4
Tank Status: R

Removed Tank Capacity: 4000 Tank Substance: Used Oil Last Used Date: 11/23/1992 3/17/1986 OSFM First Notify Date: Red Tag Issue Date: Not reported Install Date: Not reported **Green Tag Decal:** L007783 **Green Tag Issue Date:** 9/28/2010 **Green Tag Expire Date:** 12/31/2012 Fee Due: \$0.00

Motor Fuel Permit Inspection Date:

Motor Fuel Permit Expiration Date:

MOTOR FUEL TYPE:

Not reported

Not reported

Not reported

Pending Nov:

IEMA: Not reported Equipment Type: Not reported Equipment: Not reported

Direction Distance

Elevation Site Database(s) EPA ID Number

HALE COSMECEUTICALS WAREHOUSE (Continued)

U001145708

EDR ID Number

Last Passing Date:

Test Expire Date:

Removed Date:

Abandoned Date:

Not reported
1/6/1993

Not reported
Not reported

Tank Number: **Tank Status:** Removed Tank Capacity: 20000 Tank Substance: Diesel Fuel 12/14/2011 Last Used Date: OSFM First Notify Date: 12/22/1998 Red Tag Issue Date: Not reported Install Date: 12/14/1998 L007783 **Green Tag Decal: Green Tag Issue Date:** 9/28/2010 **Green Tag Expire Date:** 12/31/2012 Fee Due: \$0.00 Motor Fuel Permit Inspection Date: Not reported

Motor Fuel Permit Inspection Date: Not reported
Motor Fuel Permit Expiration Date: Not reported
MOTOR FUEL TYPE: Not reported
Pending Nov: N

IEMA: Not reported

Equipment Type: Corrosion Prot - Piping Equipment: Fiberglass Non-Corrosive

Last Passing Date:

Test Expire Date:

Removed Date:

Abandoned Date:

N/A

N/A

2/4/2013

Not reported

 K39
 STATE FARM PARK
 UST
 U002113149

 West
 202 E HAMILTON
 N/A

< 1/8 BLOOMINGTON, IL 61704

0.098 mi.

520 ft. Site 1 of 3 in cluster K

Relative: UST:

HigherFacility ID:4033702Actual:Facility Status:CLOSED873 ft.Facility Type:PRIVATE INSTITUTION

873 ft. Facility Type: PRIVATE INSTIT
Owner Id: U0014478

Owner Name: State Farm Mutual Auto Ins Co
Owner Address: One State Farm Plaza
Owner City,St,Zip: Bloomington, IL 617100001

Tank Number: 1

Removed Tank Status: Tank Capacity: 550 Tank Substance: Gasoline Last Used Date: 12/5/1994 **OSFM First Notify Date:** 11/14/1994 Red Tag Issue Date: Not reported Install Date: 3/1/1984 **Green Tag Decal:** Not reported Green Tag Issue Date: Not reported **Green Tag Expire Date:** Not reported Fee Due: Not reported Motor Fuel Permit Inspection Date: Not reported

Direction Distance

Distance Elevation Site EDR ID Number

Database(s) EPA ID Number

STATE FARM PARK (Continued) U002113149

Motor Fuel Permit Expiration Date: Not reported MOTOR FUEL TYPE: Not reported

Pending Nov: N

IEMA: Not reported Equipment Type: Not reported Equipment: Not reported Last Passing Date: Not reported Test Expire Date: Not reported Removed Date: 12/14/1994 Abandoned Date: Not reported Not reported

 K40
 STATE FARM
 RCRA-SQG
 1010784289

 West
 202 E HAMILTON RD
 ILR000152744

West 202 E HAMILTON RD < 1/8 BLOOMINGTON, IL 61704

0.098 mi.

520 ft. Site 2 of 3 in cluster K

Relative: RCRA-SQG:

HigherDate form received by agency: 03/21/2008Actual:Facility name:STATE FARM873 ft.Facility address:202 E HAMILTON RD

BLOOMINGTON, IL 61704

EPA ID: ILR000152744
Contact: DAWN A KIESLING

Contact address: Not reported

Not reported

Contact country: US

Contact telephone: 309-766-8686 Contact email: Not reported

EPA Region: 05

Classification: Small Small Quantity Generator

Description: Handler: generates more than 100 and less than 1000 kg of hazardous

waste during any calendar month and accumulates less than 6000 kg of hazardous waste at any time; or generates 100 kg or less of hazardous waste during any calendar month, and accumulates more than 1000 kg of

hazardous waste at any time

Owner/Operator Summary:

Owner/operator name: STATE FARM Owner/operator address: Not reported

Not reported Not reported

Owner/operator country: Not reported Owner/operator telephone: Owner/operator email: Not reported Owner/operator fax: Not reported Owner/operator extension: Not reported Legal status: Private Owner/Operator Type: Owner Owner/Op start date: 06/01/1949 Owner/Op end date: Not reported

Owner/operator name: STATE FARM Owner/operator address: Not reported

Not reported

Owner/operator country: Not reported Owner/operator telephone: Not reported Owner/operator email: Not reported

Distance Elevation

Site Database(s) EPA ID Number

STATE FARM (Continued) 1010784289

Owner/operator fax: Not reported
Owner/operator extension: Not reported
Legal status: Private
Owner/Operator Type: Operator
Owner/Op start date: 06/01/1949
Owner/Op end date: Not reported

Handler Activities Summary:

U.S. importer of hazardous waste: No Mixed waste (haz. and radioactive): No Recycler of hazardous waste: No Transporter of hazardous waste: Nο Treater, storer or disposer of HW: No Underground injection activity: No On-site burner exemption: No Furnace exemption: No Used oil fuel burner: No Used oil processor: No User oil refiner: No Used oil fuel marketer to burner: No Used oil Specification marketer: Nο Used oil transfer facility: No Used oil transporter: No

. Waste code: D001

. Waste name: IGNITABLE WASTE

. Waste code: D035

. Waste name: METHYL ETHYL KETONE

Waste code: F003

. Waste name: THE FOLLOWING SPENT NONHALOGENATED SOLVENTS: XYLENE, ACETONE, ETHYL

ACETATE, ETHYL BENZENE, ETHYL ETHER, METHYL ISOBUTYL KETONE, N-BUTYL ALCOHOL, CYCLOHEXANONE, AND METHANOL; ALL SPENT SOLVENT MIXTURES/BLENDS CONTAINING, BEFORE USE, ONLY THE ABOVE SPENT NONHALOGENATED SOLVENTS; AND ALL SPENT SOLVENT MIXTURES/BLENDS CONTAINING, BEFORE USE, ONE OR MORE OF THE ABOVE NONHALOGENATED SOLVENTS, AND A TOTAL OF TEN PERCENT OR MORE (BY VOLUME) OF ONE OR MORE OF THOSE SOLVENTS LISTED IN F001, F002, F004, AND F005; AND STILL

BOTTOMS FROM THE RECOVERY OF THESE SPENT SOLVENTS AND SPENT SOLVENT

MIXTURES.

. Waste code: F005

Waste name: THE FOLLOWING SPENT NONHALOGENATED SOLVENTS: TOLUENE, METHYL ETHYL

KETONE, CARBON DISULFIDE, ISOBUTANOL, PYRIDINE, BENZENE,

2-ETHOXYETHANOL, AND 2-NITROPROPANE; ALL SPENT SOLVENT MIXTURES/BLENDS CONTAINING, BEFORE USE, A TOTAL OF TEN PERCENT OR MORE (BY VOLUME) OF ONE OR MORE OF THE ABOVE NONHALOGENATED SOLVENTS OR THOSE SOLVENTS LISTED IN F001, F002, OR F004; AND STILL BOTTOMS FROM THE RECOVERY OF

THESE SPENT SOLVENTS AND SPENT SOLVENT MIXTURES.

Violation Status: No violations found

EDR ID Number

Direction Distance

Distance EDR ID Number
Elevation Site EDR ID Number

K41 STATE FARM INSURANCE CO. LUST S104522794

N/A

ECHO

West 202 EAST HAMILTON < 1/8 BLOOMINGTON, IL 61704

0.098 mi.

520 ft. Site 3 of 3 in cluster K

Relative: LUST:

 Higher
 Incident Num:
 942812

 Actual:
 IL EPA Id:
 1130205211

 873 ft.
 Product:
 Gasoline

 IEMA Date:
 1994-12-14

 Project Manager:
 Haskins

Project Manager: Haskins
Project Manager Phone: Not reported
Email: Not reported
PRP Name: State Farm Insurance
PRP Contact: David Wade

PRP Address: 1 State Farm Plaza
PRP City,St,Zip: Bloomington, IL 61710
PRP Phone: Not reported

PRP Phone: Not reported
Site Classification: Not reported
Section 57.5(g) Letter: 732

Date Section 57.5(g) Letter: Not reported Non LUST Determination Letter: Not reported 1995-01-06 45 Report Received: 1995-05-08 NFA/NFR Letter: 1995-06-07 NFR Date Recorded: Not reported

42 STATE FARM MUTUAL AUTO INS CO RCRA-SQG 1004698532 ESE 1509 RHODES LANE FINDS ILR000107839

< 1/8 BLOOMINGTON, IL 61701

0.100 mi. 527 ft.

Relative: RCRA-SQG:

Lower Date form received by agency: 08/24/2001

Actual: Facility name: STATE FARM MUTUAL AUTO INS CO

846 ft. Facility address: 1509 RHODES LANE BLOOMINGTON, IL 61701

EPA ID: ILR000107839
Contact: DAWN KIESLING
Contact address: 1509 RHODES LANE

BLOOMINGTON, IL 61701

Contact country: US

Contact telephone: 309-766-8686 Contact email: Not reported

EPA Region: 05

Classification: Small Small Quantity Generator

Description: Handler: generates more than 100 and less than 1000 kg of hazardous

waste during any calendar month and accumulates less than 6000 kg of hazardous waste at any time; or generates 100 kg or less of hazardous waste during any calendar month, and accumulates more than 1000 kg of

hazardous waste at any time

Owner/Operator Summary:

Owner/operator name: STATE FARM MUTUAL AUTO INS CO

Owner/operator address: #11 STATE FARM PLAZA

BLOOMINGTON, IL 61710

Owner/operator country: Not reported

Direction Distance

Elevation Site Database(s) EPA ID Number

STATE FARM MUTUAL AUTO INS CO (Continued)

1004698532

EDR ID Number

Owner/operator telephone: 309-766-8686 Owner/operator email: Not reported Owner/operator fax: Not reported Owner/operator extension: Not reported Legal status: Private Owner/Operator Type: Owner Owner/Op start date: Not reported Owner/Op end date: Not reported

Handler Activities Summary:

U.S. importer of hazardous waste: No Mixed waste (haz. and radioactive): No Recycler of hazardous waste: No Transporter of hazardous waste: No Treater, storer or disposer of HW: No Underground injection activity: No On-site burner exemption: No Furnace exemption: No Used oil fuel burner: No Used oil processor: No User oil refiner: No Used oil fuel marketer to burner: No Used oil Specification marketer: No Used oil transfer facility: No Used oil transporter: No

. Waste code: D002

. Waste name: CORROSIVE WASTE

Violation Status: No violations found

FINDS:

Registry ID: 110012270112

Environmental Interest/Information System

RCRAInfo is a national information system that supports the Resource Conservation and Recovery Act (RCRA) program through the tracking of events and activities related to facilities that generate, transport, and treat, store, or dispose of hazardous waste. RCRAInfo allows RCRA program staff to track the notification, permit, compliance, and corrective action activities required under RCRA.

<u>Click this hyperlink</u> while viewing on your computer to access additional FINDS: detail in the EDR Site Report.

ECHO:

Envid: 1004698532 Registry ID: 110012270112

DFR URL: http://echo.epa.gov/detailed-facility-report?fid=110012270112

Direction Distance

Distance EDR ID Number
Elevation Site EPA ID Number

43 SAM LEMAN AUTOBODY RCRA-SQG 1007370570 ENE 1705 MORRISSEY DR ILR000128520

ENE 1705 MORRISSEY DR < 1/8 BLOOMINGTON, IL 61704

0.114 mi. 604 ft.

Relative: RCRA-SQG:

Lower Date form received by agency: 06/02/2004

Actual: Facility name: SAM LEMAN AUTOBODY
850 ft. Facility address: 1705 MORRISSEY DR
BLOOMINGTON, IL 61704

EPA ID: ILR000128520

Mailing address: 1602 MORRISSEY DR

BLOOMINGTON, IL 61704

Contact: MIKE TAMBURINI
Contact address: 1705 MORRISSEY DR

BLOOMINGTON, IL 61704

Contact country: US

Contact telephone: 309-664-2114 Contact email: Not reported

EPA Region: 05

Classification: Small Small Quantity Generator

Description: Handler: generates more than 100 and less than 1000 kg of hazardous

waste during any calendar month and accumulates less than 6000 kg of hazardous waste at any time; or generates 100 kg or less of hazardous waste during any calendar month, and accumulates more than 1000 kg of

hazardous waste at any time

Owner/Operator Summary:

Owner/operator name: SAM LEMAN AUTOBODY
Owner/operator address: 1705 MORRISSEY DR
BLOOMINGTON, IL 61704

Owner/operator country: US

Owner/operator telephone: 309-663-2114 Owner/operator email: Not reported Owner/operator fax: Not reported Owner/operator extension: Not reported Legal status: Private Owner/Operator Type: Operator Owner/Op start date: 06/02/2004 Owner/Op end date: Not reported

Owner/operator name: BEN & TIM LEMAN
Owner/operator address: 1602 MORRISSEY DR
BLOOMINGTON, IL 61704

Owner/operator country: US

Owner/operator telephone: 309-663-4311 Owner/operator email: Not reported Owner/operator fax: Not reported Owner/operator extension: Not reported Legal status: Private Owner/Operator Type: Owner Owner/Op start date: 06/02/2004 Owner/Op end date: Not reported

Handler Activities Summary:

U.S. importer of hazardous waste: No Mixed waste (haz. and radioactive): No

MAP FINDINGS Map ID

Direction Distance

EDR ID Number Elevation Site Database(s) **EPA ID Number**

SAM LEMAN AUTOBODY (Continued)

1007370570

Recycler of hazardous waste: No Transporter of hazardous waste: No Treater, storer or disposer of HW: No Underground injection activity: No On-site burner exemption: No Furnace exemption: No Used oil fuel burner: No Used oil processor: Nο User oil refiner: No Used oil fuel marketer to burner: No Used oil Specification marketer: No Used oil transfer facility: No Used oil transporter: No

Waste code: D001

Waste name: **IGNITABLE WASTE**

Violation Status: No violations found

44 AT&T AMERICAN TOWER, INC. - 1; 217GAL DIESEL AST

AST A100386651 1907 EAST HAMILTON ROAD N/A **BLOOMINGTON, IL 61074**

1/8-1/4

0.136 mi. 718 ft.

East

Relative: AST:

Lower Occupancy Number: 001-059-MK

Occupant Type: 059 - ABOVE GROUND BULK STORAGE Actual:

Section Number: MK 848 ft.

Property Owner Name: AT&T MOBILITY

TANK - ABOVE GROUND BULK Type:

L45 **SIRON AUTO** RCRA-SQG 1001227889

South **2415 BUNN ST**

1/8-1/4 **BLOOMINGTON, IL 61704**

0.145 mi.

764 ft. Site 1 of 2 in cluster L

Relative: RCRA-SQG:

Higher Date form received by agency: 07/09/1998 Facility name: SIRON AUTO Actual: Facility address: **2415 BUNN ST** 864 ft.

> BLOOMINGTON, IL 61704 EPA ID: ILR000053322

Contact: TIM SIRON Contact address: **2415 BUNN ST**

BLOOMINGTON, IL 61704

Contact country: US

Contact telephone: 309-827-7611 Contact email: Not reported

EPA Region: 05

Classification: Small Small Quantity Generator

Description: Handler: generates more than 100 and less than 1000 kg of hazardous

waste during any calendar month and accumulates less than 6000 kg of hazardous waste at any time; or generates 100 kg or less of hazardous waste during any calendar month, and accumulates more than 1000 kg of

hazardous waste at any time

ILR000053322

Map ID MAP FINDINGS Direction

Distance

Elevation Site Database(s) **EPA ID Number**

SIRON AUTO (Continued) 1001227889

Owner/Operator Summary:

SIRON AUTO Owner/operator name: Owner/operator address: **2415 BUNN ST**

BLOOMINGTON, IL 61704

Owner/operator country: Not reported Owner/operator telephone: 309-827-7611 Owner/operator email: Not reported Owner/operator fax: Not reported Owner/operator extension: Not reported Legal status: Private Owner/Operator Type: Owner Owner/Op start date: Not reported Owner/Op end date: Not reported

Handler Activities Summary:

U.S. importer of hazardous waste: No Mixed waste (haz. and radioactive): No Recycler of hazardous waste: No Transporter of hazardous waste: No Treater, storer or disposer of HW: No Underground injection activity: No On-site burner exemption: No Furnace exemption: No Used oil fuel burner: No Used oil processor: No User oil refiner: No Used oil fuel marketer to burner: No Used oil Specification marketer: No Used oil transfer facility: No Used oil transporter: No

Waste code: D018 Waste name: **BENZENE**

Violation Status: No violations found

SIRON AUTO 2415 BUNN ST 1/8-1/4 **BLOOMINGTON, IL 61704**

0.145 mi.

L46

South

764 ft. Site 2 of 2 in cluster L

Relative: RCRA-SQG:

Higher Date form received by agency: 09/28/1998 Facility name: **SIRON AUTO** Actual: 864 ft. Facility address: **2415 BUNN ST**

BLOOMINGTON, IL 61704

EPA ID: ILR000056127 Contact: TIM SIRON Contact address: **2415 BUNN ST**

BLOOMINGTON, IL 61704

Contact country: US

Contact telephone: 309-827-7611 Contact email: Not reported EPA Region: 05 Land type: Private

Small Small Quantity Generator Classification:

Description: Handler: generates more than 100 and less than 1000 kg of hazardous

RCRA-SQG

FINDS

ECHO

1001228073 ILR000056127

EDR ID Number

MAP FINDINGS Map ID Direction

EDR ID Number Distance Elevation Site Database(s) **EPA ID Number**

SIRON AUTO (Continued) 1001228073

> waste during any calendar month and accumulates less than 6000 kg of hazardous waste at any time; or generates 100 kg or less of hazardous waste during any calendar month, and accumulates more than 1000 kg of

hazardous waste at any time

Owner/Operator Summary:

SIRON AUTO Owner/operator name: **2415 BUNN ST** Owner/operator address:

BLOOMINGTON, IL 61704

Owner/operator country: Not reported Owner/operator telephone: 309-827-7611 Owner/operator email: Not reported Owner/operator fax: Not reported Owner/operator extension: Not reported Legal status: Private Owner/Operator Type: Owner Owner/Op start date: Not reported Owner/Op end date: Not reported

Handler Activities Summary:

U.S. importer of hazardous waste: No Mixed waste (haz. and radioactive): No Recycler of hazardous waste: No Transporter of hazardous waste: No Treater, storer or disposer of HW: No Underground injection activity: No On-site burner exemption: No Furnace exemption: No Used oil fuel burner: No Used oil processor: No User oil refiner: No Used oil fuel marketer to burner: No Used oil Specification marketer: No Used oil transfer facility: No Used oil transporter: No

Waste code: D018 BENZENE Waste name:

Violation Status: No violations found

Evaluation Action Summary:

Evaluation date: 04/18/2017

Evaluation: COMPLIANCE EVALUATION INSPECTION ON-SITE

Area of violation: Not reported Date achieved compliance: Not reported Evaluation lead agency: State

FINDS:

Registry ID: 110005965759

Environmental Interest/Information System

ACES (Illinois - Agency Compliance And Enforcement System) is the Illinois EPA Project to facilitate the permitting operations

Direction Distance

EDR ID Number Elevation Site Database(s) **EPA ID Number**

SIRON AUTO (Continued) 1001228073

> RCRAInfo is a national information system that supports the Resource Conservation and Recovery Act (RCRA) program through the tracking of events and activities related to facilities that generate, transport, and treat, store, or dispose of hazardous waste. RCRAInfo allows RCRA program staff to track the notification, permit, compliance, and corrective action activities required under RCRA.

Click this hyperlink while viewing on your computer to access additional FINDS: detail in the EDR Site Report.

ECHO:

1001228073 Envid: Registry ID: 110005965759

DFR URL: http://echo.epa.gov/detailed-facility-report?fid=110005965759

47 **SAM LEMAN INC** RCRA-SQG 1000463206 ΝE **1602 COMMERCE PKWY FINDS** ILD984816744 **BLOOMINGTON, IL 61701 ECHO** 1/8-1/4

0.148 mi. 782 ft.

Relative: RCRA-SQG:

Lower Date form received by agency: 02/25/1991 Facility name: SAM LEMAN INC Actual:

Facility address: 1602 COMMERCE PKWY 853 ft.

BLOOMINGTON, IL 61701

EPA ID: ILD984816744 MIKE TAMBURINI Contact: Contact address: 1602 COMMERCE PKWY

BLOOMINGTON, IL 61701

Contact country: US

309-662-5000 Contact telephone: Contact email: Not reported

EPA Region:

Land type: Facility is not located on Indian land. Additional information is not known.

Classification: Small Small Quantity Generator

Description: Handler: generates more than 100 and less than 1000 kg of hazardous

> waste during any calendar month and accumulates less than 6000 kg of hazardous waste at any time; or generates 100 kg or less of hazardous waste during any calendar month, and accumulates more than 1000 kg of

hazardous waste at any time

Owner/Operator Summary:

Owner/operator name: LEMAN SAM Owner/operator address: Not reported

> Not reported Not reported

Owner/operator country: Owner/operator telephone: Not reported Owner/operator email: Not reported Owner/operator fax: Not reported Not reported Owner/operator extension: Legal status: Private Owner/Operator Type: Owner Owner/Op start date: Not reported Owner/Op end date: Not reported

Direction Distance Elevation

Site Database(s) EPA ID Number

SAM LEMAN INC (Continued)

1000463206

EDR ID Number

Handler Activities Summary:

U.S. importer of hazardous waste: No Mixed waste (haz. and radioactive): Nο Recycler of hazardous waste: No Transporter of hazardous waste: No Treater, storer or disposer of HW: No Underground injection activity: No On-site burner exemption: No Furnace exemption: No Used oil fuel burner: No Used oil processor: No User oil refiner: Nο Used oil fuel marketer to burner: No Used oil Specification marketer: No Used oil transfer facility: No Used oil transporter: No

. Waste code: F003

Waste name: THE FOLLOWING SPENT NONHALOGENATED SOLVENTS: XYLENE, ACETONE, ETHYL

ACETATE, ETHYL BENZENE, ETHYL ETHER, METHYL ISOBUTYL KETONE, N-BUTYL

ALCOHOL, CYCLOHEXANONE, AND METHANOL; ALL SPENT SOLVENT MIXTURES/BLENDS CONTAINING, BEFORE USE, ONLY THE ABOVE SPENT NONHALOGENATED SOLVENTS; AND ALL SPENT SOLVENT MIXTURES/BLENDS CONTAINING, BEFORE USE, ONE OR MORE OF THE ABOVE NONHALOGENATED SOLVENTS, AND A TOTAL OF TEN PERCENT OR MORE (BY VOLUME) OF ONE OR MORE OF THOSE SOLVENTS LISTED IN F001, F002, F004, AND F005; AND STILL BOTTOMS FROM THE RECOVERY OF THESE SPENT SOLVENTS AND SPENT SOLVENT

MIXTURES.

Waste code: F005

Waste name: THE FOLLOWING SPENT NONHALOGENATED SOLVENTS: TOLUENE, METHYL ETHYL

KETONE, CARBON DISULFIDE, ISOBUTANOL, PYRIDINE, BENZENE,

2-ETHOXYETHANOL, AND 2-NITROPROPANE; ALL SPENT SOLVENT MIXTURES/BLENDS CONTAINING, BEFORE USE, A TOTAL OF TEN PERCENT OR MORE (BY VOLUME) OF ONE OR MORE OF THE ABOVE NONHALOGENATED SOLVENTS OR THOSE SOLVENTS LISTED IN F001, F002, OR F004; AND STILL BOTTOMS FROM THE RECOVERY OF

THESE SPENT SOLVENTS AND SPENT SOLVENT MIXTURES.

Facility Has Received Notices of Violations:

Regulation violated: Not reported Not reported Area of violation: Date violation determined: Not reported Date achieved compliance: Not reported Not reported Violation lead agency: Enforcement action: Not reported Not reported Enforcement action date: Enf. disposition status: Not reported Enf. disp. status date: Not reported Enforcement lead agency: Not reported Proposed penalty amount: Not reported Final penalty amount: Not reported Paid penalty amount: Not reported

Evaluation Action Summary:

Evaluation date: 01/22/1999

Evaluation: COMPLIANCE ASSISTANCE VISIT

Direction Distance

Elevation Site Database(s) EPA ID Number

SAM LEMAN INC (Continued)

1000463206

EDR ID Number

Area of violation:

Date achieved compliance:

Evaluation lead agency:

Not reported

State

Evaluation date: 02/05/1997

Evaluation: COMPLIANCE ASSISTANCE VISIT

Area of violation:

Date achieved compliance:

Evaluation lead agency:

Not reported

Not reported

State

FINDS:

Registry ID: 110005885391

Environmental Interest/Information System

ACES (Illinois - Agency Compliance And Enforcement System) is the

Illinois EPA Project to facilitate the permitting operations

RCRAInfo is a national information system that supports the Resource Conservation and Recovery Act (RCRA) program through the tracking of events and activities related to facilities that generate, transport, and treat, store, or dispose of hazardous waste. RCRAInfo allows RCRA program staff to track the notification, permit, compliance, and

program start to track the notification, permit, compliance,

corrective action activities required under RCRA.

<u>Click this hyperlink</u> while viewing on your computer to access additional FINDS: detail in the EDR Site Report.

ECHO:

Envid: 1000463206 Registry ID: 110005885391

DFR URL: http://echo.epa.gov/detailed-facility-report?fid=110005885391

48 PARKWAY HYUNDAI ENE 1608 S MORRISSEY DR 1/8-1/4 BLOOMINGTON, IL 61704 RCRA-SQG 1000907384 FINDS IL0000627224 ECHO

0.206 mi. 1086 ft.

Relative: RCRA-SQG:

Lower Date form received by agency: 08/23/1994

Actual: Facility name: PARKWAY HYUNDAI

841 ft. Facility address: 1608 S MORRISSEY DR

BLOOMINGTON, IL 61704

EPA ID: IL0000627224 Contact: RICK KNUTH

Contact address: 1608 S MORRISSEY DR

BLOOMINGTON, IL 61704

Contact country: US

Contact telephone: Not reported Contact email: Not reported

EPA Region: 05

Classification: Small Small Quantity Generator

Description: Handler: generates more than 100 and less than 1000 kg of hazardous

waste during any calendar month and accumulates less than 6000 kg of hazardous waste at any time; or generates 100 kg or less of hazardous waste during any calendar month, and accumulates more than 1000 kg of

Distance Elevation Site

Database(s)

PARKWAY HYUNDAI (Continued)

1000907384

EDR ID Number

EPA ID Number

hazardous waste at any time

Owner/Operator Summary:

Owner/operator country:

Owner/operator name: OBRIEN MOTOR GROUP

Owner/operator address: FT JESSE AND VETERANS PKWY

NORMAL, IL 61761

Not reported

309-454-1222 Owner/operator telephone: Owner/operator email: Not reported Owner/operator fax: Not reported Owner/operator extension: Not reported Private Legal status: Owner/Operator Type: Owner Owner/Op start date: Not reported Owner/Op end date: Not reported

Handler Activities Summary:

U.S. importer of hazardous waste: Mixed waste (haz. and radioactive): No Recycler of hazardous waste: No Transporter of hazardous waste: No Treater, storer or disposer of HW: No Underground injection activity: No On-site burner exemption: No Furnace exemption: No Used oil fuel burner: Nο Used oil processor: No User oil refiner: No Used oil fuel marketer to burner: No Used oil Specification marketer: No Used oil transfer facility: No Used oil transporter: No

. Waste code: D018
. Waste name: BENZENE

Violation Status: No violations found

FINDS:

Registry ID: 110005804004

Environmental Interest/Information System

ACES (Illinois - Agency Compliance And Enforcement System) is the Illinois EPA Project to facilitate the permitting operations

RCRAInfo is a national information system that supports the Resource Conservation and Recovery Act (RCRA) program through the tracking of events and activities related to facilities that generate, transport, and treat, store, or dispose of hazardous waste. RCRAInfo allows RCRA program staff to track the notification, permit, compliance, and corrective action activities required under RCRA.

<u>Click this hyperlink</u> while viewing on your computer to access additional FINDS: detail in the EDR Site Report.

MAP FINDINGS Map ID

Direction Distance

EDR ID Number Elevation Site Database(s) **EPA ID Number**

PARKWAY HYUNDAI (Continued)

1000907384

ECHO:

1000907384 Envid: Registry ID: 110005804004

DFR URL: http://echo.epa.gov/detailed-facility-report?fid=110005804004

49 BRANDTVILLE SERVICE, INC. LUST S103693841 ΝE U.S. 150 & VETERANS PKWY. N/A

1/8-1/4 0.207 mi. 1091 ft.

Relative: LUST:

Lower Incident Num: 961970 IL EPA Id: 1130205246 Actual: Product: Gasoline 847 ft. 1996-10-24 IEMA Date:

BLOOMINGTON, IL 61702

Project Manager: NOT ASSIGNED Project Manager Phone: Not reported Email: Not reported PRP Name: **Brandt Truck Line** PRP Contact: John Brandt PRP Address: P.O. Box 97

Bloomington, IL 61702-0097 PRP City,St,Zip:

PRP Phone: Not reported Site Classification: Not reported

Section 57.5(g) Letter: 732

Date Section 57.5(g) Letter: Not reported Non LUST Determination Letter: Not reported Not reported 20 Report Received: 45 Report Received: Not reported NFA/NFR Letter: Not reported NFR Date Recorded: Not reported

M50 J M H TRUCKING INC RCRA NonGen / NLR 1000907661 IL0000898478 **East RR 2 BOX 298A**

1/8-1/4 **BLOOMINGTON, IL 61704**

0.212 mi.

1118 ft. Site 1 of 2 in cluster M Relative: RCRA NonGen / NLR:

Lower Date form received by agency: 07/30/2009

Facility name: J M H TRUCKING INC Actual: Facility address: RR 2 BOX 298A 839 ft.

BLOOMINGTON, IL 61704

EPA ID: IL0000898478 Contact: RICK HAFLEY Contact address: RR 2 BOX 298A

BLOOMINGTON, IL 61704

Contact country: US

Contact telephone: 309-827-7483 Contact email: Not reported

EPA Region: 05

Classification: Non-Generator

Description: Handler: Non-Generators do not presently generate hazardous waste

Direction Distance

Elevation Site Database(s) EPA ID Number

J M H TRUCKING INC (Continued)

1000907661

EDR ID Number

Owner/Operator Summary:

Owner/operator name: HAFLEY JUDITH M Owner/operator address: RR 2 BOX 298A

BLOOMINGTON, MN 61704

Owner/operator country: Not reported Owner/operator telephone: 309-827-7483 Owner/operator email: Not reported Owner/operator fax: Not reported Owner/operator extension: Not reported Legal status: Private Owner/Operator Type: Owner Owner/Op start date: Not reported Owner/Op end date: Not reported

Handler Activities Summary:

U.S. importer of hazardous waste: No Mixed waste (haz. and radioactive): No Recycler of hazardous waste: No Transporter of hazardous waste: No Treater, storer or disposer of HW: No Underground injection activity: No On-site burner exemption: No Furnace exemption: No Used oil fuel burner: No Used oil processor: No User oil refiner: No Used oil fuel marketer to burner: No Used oil Specification marketer: No Used oil transfer facility: No Used oil transporter: No

Historical Generators:

Date form received by agency: 10/21/1994

Site name: J M H TRUCKING INC Classification: Not a generator, verified

Violation Status: No violations found

51 NAPA AUTO PARTS NNE 8 CURRENCY DR

1/8-1/4 BLOOMINGTON, IL 61704 0.221 mi.

0.221 mi. 1167 ft.

Relative: RCRA-CESQG:

Lower Date form received by agency: 06/08/2005

Actual: Facility name: NAPA AUTO PARTS
856 ft. Facility address: 8 CURRENCY DR
BLOOMINGTON, IL 61704

EPA ID: ILR000135699
Contact: JEREMY POWELL
Contact address: Not reported

Not reported

Contact country: US

Contact telephone: 309-829-5351 Contact email: Not reported

EPA Region: 05

1008372836

ILR000135699

RCRA-CESQG

Direction Distance Elevation

Site Database(s) EPA ID Number

NAPA AUTO PARTS (Continued)

1008372836

EDR ID Number

Classification: Conditionally Exempt Small Quantity Generator

Description: Handler: generates 100 kg or less of hazardous waste per calendar

month, and accumulates 1000 kg or less of hazardous waste at any time; or generates 1 kg or less of acutely hazardous waste per calendar month, and accumulates at any time: 1 kg or less of acutely hazardous waste; or 100 kg or less of any residue or contaminated soil, waste or other debris resulting from the cleanup of a spill, into or on any land or water, of acutely hazardous waste; or generates 100 kg or less of any residue or contaminated soil, waste or other debris resulting from the cleanup of a spill, into or on any land or water, of acutely hazardous waste during any calendar month, and accumulates at any time: 1 kg or less of acutely hazardous waste; or 100 kg or less of any residue or contaminated soil, waste or other debris resulting from the cleanup of a spill, into or on any land or water, of acutely

hazardous waste

Owner/Operator Summary:

Owner/operator name: NAPA AUTO PARTS
Owner/operator address: 8 CURRENCY DR

BLOOMINGTON, IL 61704

Owner/operator country: US

Owner/operator telephone: Not reported Owner/operator email: Not reported Owner/operator fax: Not reported Owner/operator extension: Not reported Legal status: Private Owner/Operator Type: Owner Owner/Op start date: 06/08/2005 Owner/Op end date: Not reported

Owner/operator name: NAPA AUTO PARTS
Owner/operator address: 8 CURRENCY DR

BLOOMINGTON, IL 61704

Owner/operator country: US

Owner/operator telephone: Not reported Owner/operator email: Not reported Not reported Owner/operator fax: Owner/operator extension: Not reported Private Legal status: Operator Owner/Operator Type: 06/08/2005 Owner/Op start date: Owner/Op end date: Not reported

Handler Activities Summary:

U.S. importer of hazardous waste: No Mixed waste (haz. and radioactive): No Recycler of hazardous waste: No Transporter of hazardous waste: No Treater, storer or disposer of HW: No Underground injection activity: No On-site burner exemption: No Furnace exemption: No Used oil fuel burner: No Used oil processor: No User oil refiner: No Used oil fuel marketer to burner: No

Direction Distance

EDR ID Number Elevation Site Database(s) **EPA ID Number**

NAPA AUTO PARTS (Continued)

Used oil Specification marketer: No Used oil transfer facility: No Used oil transporter: No

Waste code: D002

CORROSIVE WASTE Waste name:

Waste code: D006 Waste name: **CADMIUM**

Waste code: D007

CHROMIUM Waste name:

Waste code: D008 Waste name: LEAD

Violation Status: No violations found

M52 STATE FARM MUTUAL AUTO INSURANCE CO

East 2001 E HAMILTON RD 1/8-1/4 **BLOOMINGTON, IL 61791**

0.243 mi.

1281 ft. Site 2 of 2 in cluster M

Relative: RCRA-SQG:

Lower Date form received by agency: 09/02/2010

STATE FARM MUTUAL AUTO INSURANCE CO Facility name: Actual:

841 ft. Facility address: 2001 E HAMILTON RD

BLOOMINGTON, IL 61791

EPA ID: ILR000163667 DAWN A KIESLING Contact: Contact address: 1 STATE FARM PLZ

BLOOMINGTON, IL 61710

Contact country: US

Contact telephone: 309-766-8686 Contact email: Not reported

EPA Region:

Classification: Small Small Quantity Generator

Description: Handler: generates more than 100 and less than 1000 kg of hazardous

> waste during any calendar month and accumulates less than 6000 kg of hazardous waste at any time; or generates 100 kg or less of hazardous waste during any calendar month, and accumulates more than 1000 kg of

hazardous waste at any time

Owner/Operator Summary:

Owner/operator name: STATE FARM Owner/operator address: Not reported Not reported

Owner/operator country: US

Owner/operator telephone: Not reported Owner/operator email: Not reported Not reported Owner/operator fax: Owner/operator extension: Not reported Legal status: Private Owner/Operator Type: Owner Owner/Op start date: 04/17/1995 Owner/Op end date: Not reported 1008372836

1014390067

ILR000163667

RCRA-SQG

Map ID MAP FINDINGS Direction

Distance **EDR ID Number** Elevation Site **EPA ID Number** Database(s)

STATE FARM MUTUAL AUTO INSURANCE CO (Continued)

1014390067

Owner/operator name: STATE FARM Owner/operator address: Not reported Not reported

Owner/operator country: US

Owner/operator telephone: Not reported Owner/operator email: Not reported Not reported Owner/operator fax: Owner/operator extension: Not reported Legal status: Private Owner/Operator Type: Operator Owner/Op start date: 04/17/1995 Owner/Op end date: Not reported

Handler Activities Summary:

U.S. importer of hazardous waste: No Mixed waste (haz. and radioactive): No Recycler of hazardous waste: No Transporter of hazardous waste: No Treater, storer or disposer of HW: No Underground injection activity: No On-site burner exemption: Nο Furnace exemption: No Used oil fuel burner: No Used oil processor: No User oil refiner: No Used oil fuel marketer to burner: Nο Used oil Specification marketer: No Used oil transfer facility: No Used oil transporter: No

Waste code: D001

Waste name: **IGNITABLE WASTE**

D035 Waste code:

METHYL ETHYL KETONE Waste name:

Waste code:

Waste name: THE FOLLOWING SPENT NONHALOGENATED SOLVENTS: XYLENE, ACETONE, ETHYL

ACETATE, ETHYL BENZENE, ETHYL ETHER, METHYL ISOBUTYL KETONE, N-BUTYL

ALCOHOL, CYCLOHEXANONE, AND METHANOL; ALL SPENT SOLVENT MIXTURES/BLENDS CONTAINING, BEFORE USE, ONLY THE ABOVE SPENT NONHALOGENATED SOLVENTS; AND ALL SPENT SOLVENT MIXTURES/BLENDS CONTAINING, BEFORE USE, ONE OR MORE OF THE ABOVE NONHALOGENATED SOLVENTS, AND A TOTAL OF TEN PERCENT OR MORE (BY VOLUME) OF ONE OR MORE OF THOSE SOLVENTS LISTED IN F001, F002, F004, AND F005; AND STILL BOTTOMS FROM THE RECOVERY OF THESE SPENT SOLVENTS AND SPENT SOLVENT

MIXTURES.

F005 Waste code:

THE FOLLOWING SPENT NONHALOGENATED SOLVENTS: TOLUENE, METHYL ETHYL Waste name:

KETONE, CARBON DISULFIDE, ISOBUTANOL, PYRIDINE, BENZENE,

2-ETHOXYETHANOL, AND 2-NITROPROPANE; ALL SPENT SOLVENT MIXTURES/BLENDS CONTAINING, BEFORE USE, A TOTAL OF TEN PERCENT OR MORE (BY VOLUME) OF ONE OR MORE OF THE ABOVE NONHALOGENATED SOLVENTS OR THOSE SOLVENTS LISTED IN F001, F002, OR F004: AND STILL BOTTOMS FROM THE RECOVERY OF

THESE SPENT SOLVENTS AND SPENT SOLVENT MIXTURES.

Direction Distance

Distance Elevation Site EDR ID Number

Database(s) EPA ID Number

STATE FARM MUTUAL AUTO INSURANCE CO (Continued)

Violation Status: No violations found

53 CHUCK'S HARLEY DAVIDSON LUST S104525082 ENE 2027 IRELAND GROVE RD. N/A

ENE 2027 IRELAND GROVE RD. 1/4-1/2 BLOOMINGTON, IL 61704

0.273 mi. 1442 ft.

Relative: LUST:

 Lower
 Incident Num:
 920821

 Actual:
 IL EPA Id:
 1130205146

 842 ft.
 Product:
 Gasoline

 IEMA Date:
 1992-03-30

 Project Manager:
 Myers

Project Manager Phone: (217) 785-7491
Email: Dave.Myers@illinois.gov
PRP Name: Chuck's Harley Davidson
PRP Contact: Winifred Lee Pekin
PRP Address: 2027 Ireland Grove Rd.

PRP City,St,Zip: Bloomington, IL 61704

PRP Phone: Not reported Site Classification: Not reported

Section 57.5(g) Letter: 731

Date Section 57.5(g) Letter: Not reported

Non LUST Determination Letter: Not reported

Report Received: Not reported

FA/NFR Letter: Not reported

N54 BRANDT TRUCK LINE
NE U.S. 150 & VETERANS PKWY.
1/4-1/2 BLOOMINGTON, IL 61702

0.274 mi.

1445 ft. Site 1 of 2 in cluster N

Relative: LUST:

 Lower
 Incident Num:
 902504

 Actual:
 IL EPA Id:
 1130205246

 850 ft.
 Product:
 Non-Petroleum Product

IEMA Date: 1990-08-29

Project Manager: Davis
Project Manager Phone: (217) 785-7492

Email: Valerie.A.Davis@illinois.gov

PRP Name: Brandt Truck Line
PRP Contact: John Brandt
PRP Address: 1619 Morrison Dr.
PRP City,St,Zip: Bloomington, IL 61704

PRP Phone: Not reported Site Classification: NFA Section 57.5(g) Letter: 732

Date Section 57.5(g) Letter:
Non LUST Determination Letter:
20 Report Received:
45 Report Received:
Not reported
Not reported
Not reported
Not reported
Not reported
NFA/NFR Letter:
1997-01-08
NFR Date Recorded:
Not reported

LUST S104004228

N/A

1014390067

Direction Distance

Distance EDR ID Number
Elevation Site EDR ID Number

N55 CENTURY CHEVY LUST S103295389
NE 150 & VETERANS PKWY. N/A

1/4-1/2 BLOOMINGTON, IL 61701

0.310 mi.

1635 ft. Site 2 of 2 in cluster N

Relative: LUST:

 Lower
 Incident Num:
 920377

 Actual:
 IL EPA Id:
 1130205049

 850 ft.
 Product:
 Gasoline

 IEMA Date:
 1992-02-10

 Project Manager:
 Covert

Project Manager: Covert
Project Manager Phone: Not reported
Email: Not reported

PRP Name: Century Chevy, C.L. Strickland

PRP Contact: John E. Martin
PRP Address: 101 North Mercer
PRP City,St,Zip: Bloomington, IL 61701

PRP Phone: Not reported Site Classification: Not reported Section 57.5(g) Letter: 731

Date Section 57.5(g) Letter: Not reported Non LUST Determination Letter: Not reported 20 Report Received: Not reported 45 Report Received: 1992-11-30 NFA/NFR Letter: 2009-05-04 NFR Date Recorded: 2009-05-26

 O56
 MODINE MFG CO
 SEMS-ARCHIVE
 1000256224

 ENE
 2047 IRELAND GROVE RD
 RCRA NonGen / NLR
 ILD001780279

1/4-1/2 BLOOMINGTON, IL 61701 FINDS 0.318 mi. FINDS

1680 ft. Site 1 of 3 in cluster O

Relative: SEMS Archive: Lower Site ID:

 Lower
 Site ID:
 500110

 Actual:
 EPA ID:
 ILD001780279

 842 ft.
 Cong District:
 21

 FIPS Code:
 17113

FIPS Code: 17113 FF: N

NPL: Not on the NPL

Non NPL Status: NFRAP-Site does not qualify for the NPL based on existing information

SEMS Archive Detail:

Region: 5

 Site ID:
 500110

 EPA ID:
 ILD001780279

 Site Name:
 MODINE MFG CO

 NPL:
 N

 FF:
 N

 OU:
 0

 Action Code:
 VS

 Action Name:
 ARCH

Action Name: ARCH SITE

SEQ:

Start Date:

Finish Date:

Qual:

Current Action Lead:

Not reported

Not reported

EPA Perf In-Hse

Region: 5

Direction Distance

Elevation Site Database(s) EPA ID Number

MODINE MFG CO (Continued)

1000256224

EDR ID Number

 Site ID:
 500110

 EPA ID:
 ILD001780279

 Site Name:
 MODINE MFG CO

 NPL:
 N

 FF:
 N

 OU:
 0

 Action Code:
 DS

 Action Name:
 DISCVRY

 SEQ:
 1

 Start Date:
 1981-06-01 00:00:00

 Finish Date:
 1981-06-01 00:00:00

 Qual:
 Not reported

Current Action Lead: EPA Perf
Region: 5

 Region:
 5

 Site ID:
 500110

 EPA ID:
 ILD001780279

 Site Name:
 MODINE MFG CO

 NPL:
 N

 FF:
 N

 OU:
 0

 Action Code:
 SI

 Action Name:
 SI

 SEQ:
 1

Start Date: Not reported Finish Date: 1984-02-01 00:00:00

Qual: N
Current Action Lead: St Perf

 Region:
 5

 Site ID:
 500110

 EPA ID:
 ILD001780279

 Site Name:
 MODINE MFG CO

 NPL:
 N

 FF:
 N

 OU:
 0

 Action Code:
 PA

 Action Name:
 PA

 SEQ:
 1

Start Date: Not reported Finish Date: 1983-06-01 00:00:00

Qual: L
Current Action Lead: L
St Perf

 Region:
 5

 Site ID:
 500110

 EPA ID:
 ILD001780279

 Site Name:
 MODINE MFG CO

 NPL:
 N

 FF:
 N

 OU:
 0

 Action Code:
 HR

 Action Name:
 HAZRANK

SEQ: 1

Start Date: Not reported Finish Date: 1984-02-01 00:00:00

Qual:

MAP FINDINGS Map ID

Direction Distance

EDR ID Number Elevation Site Database(s) **EPA ID Number**

MODINE MFG CO (Continued)

1000256224

Current Action Lead: St Perf

RCRA NonGen / NLR:

Date form received by agency: 08/20/1980

MODINE MFG CO Facility name:

2047 IRELAND GROVE RD Facility address:

BLOOMINGTON, IL 61701

EPA ID: ILD001780279

2047 IRELAND GROVE ROAD Mailing address:

BLOOMINGTON, IL 61701

ROBERT PATTISON Contact:

Contact address: 2047 IRELAND GROVE ROAD

BLOOMINGTON, IL 61701

Contact country: US

309-663-2311 Contact telephone: Contact email: Not reported

EPA Region: 05

Classification: Non-Generator

Description: Handler: Non-Generators do not presently generate hazardous waste

Owner/Operator Summary:

Owner/operator name: NAME NOT REPORTED Owner/operator address: ADDRESS NOT REPORTED CITY NOT REPORTED, AK 99998

Owner/operator country: Not reported Owner/operator telephone: 312-555-1212 Owner/operator email: Not reported Owner/operator fax: Not reported Not reported Owner/operator extension: Legal status: Private Owner/Operator Type: Owner Owner/Op start date: Not reported Owner/Op end date: Not reported

NAME NOT REPORTED Owner/operator name: Owner/operator address: ADDRESS NOT REPORTED

CITY NOT REPORTED, AK 99998

Owner/operator country: Not reported Owner/operator telephone: 312-555-1212 Owner/operator email: Not reported Owner/operator fax: Not reported Owner/operator extension: Not reported Legal status: Private Owner/Operator Type: Operator Owner/Op start date: Not reported Owner/Op end date: Not reported

Handler Activities Summary:

U.S. importer of hazardous waste: No Mixed waste (haz. and radioactive): No Recycler of hazardous waste: No Transporter of hazardous waste: Nο Treater, storer or disposer of HW: No Underground injection activity: No On-site burner exemption: No

MAP FINDINGS Map ID

Direction Distance

EDR ID Number Elevation Site Database(s) **EPA ID Number**

MODINE MFG CO (Continued)

1000256224

Furnace exemption: No Used oil fuel burner: No Used oil processor: No User oil refiner: No Used oil fuel marketer to burner: No Used oil Specification marketer: No Used oil transfer facility: No Used oil transporter: No

Waste code: F017 Waste name: Not Defined

Violation Status: No violations found

FINDS:

110009371704 Registry ID:

Environmental Interest/Information System

ACES (Illinois - Agency Compliance And Enforcement System) is the Illinois EPA Project to facilitate the permitting operations

RCRAInfo is a national information system that supports the Resource Conservation and Recovery Act (RCRA) program through the tracking of events and activities related to facilities that generate, transport, and treat, store, or dispose of hazardous waste. RCRAInfo allows RCRA program staff to track the notification, permit, compliance, and corrective action activities required under RCRA.

Click this hyperlink while viewing on your computer to access additional FINDS: detail in the EDR Site Report.

ECHO:

1000256224 Envid: Registry ID: 110009371704

DFR URL: http://echo.epa.gov/detailed-facility-report?fid=110009371704

57 BARKER MOTOR CO. **ENE** 2030 IRELAND GROVE RD. 1/4-1/2 **BLOOMINGTON, IL 61704**

N/A

S104526408

LUST

0.344 mi. 1814 ft.

LUST: Relative:

903550 Lower Incident Num: IL EPA Id: 1130200023 Actual: Product: Gasoline, Used Oil 842 ft. IEMA Date: 1990-11-29

> Project Manager: Davis Project Manager Phone: (217) 785-7492

Email: Valerie.A.Davis@illinois.gov

PRP Name: Barker Motor Co. PRP Contact: Alden F. Barker PRP Address: 2030 Ireland Grove Rd. PRP City,St,Zip: Bloomington, IL 61704

PRP Phone: Not reported Not reported Site Classification:

Map ID MAP FINDINGS

Direction Distance

Distance Elevation Site EDR ID Number

Database(s) EPA ID Number

BARKER MOTOR CO. (Continued)

S104526408

LUST S104004238

N/A

Section 57.5(g) Letter: 731

Date Section 57.5(g) Letter:
Non LUST Determination Letter:
20 Report Received:
45 Report Received:
NFA/NFR Letter:
Not reported
1991-12-11
1992-03-19
1998-08-27
1998-09-09

58 MCLEAN COUNTY SERVICE CO.

NE RT. 150 SOUTH

1/4-1/2 BLOOMINGTON, IL 61704

0.358 mi. 1888 ft.

Relative: LUST:

 Lower
 Incident Num:
 982996

 Actual:
 IL EPA Id:
 1130205153

849 ft. Product: Gasoline, Diesel, Other Petroleum

IEMA Date: 1998-12-07
Project Manager: Benedict
Project Manager Phone: Not reported
Email: Not reported

PRP Name: McLean County Service Co.

PRP Contact: Russ Higgins
PRP Address: 402 North Hersey
PRP City,St,Zip: Bloomington, IL 61708

PRP Phone: 3096632392 Site Classification: Not reported

Section 57.5(g) Letter: 732

Date Section 57.5(g) Letter: Not reported Non LUST Determination Letter: Not reported 20 Report Received: 1998-12-30 45 Report Received: 1999-01-27 NFA/NFR Letter: 2014-05-09 NFR Date Recorded: 1988-08-08

O59 ENTERPRISE RENT-A-CAR
ENE 1206 SOUTH VETERANS PARKWAY

1/4-1/2 BLOOMINGTON, IL 61704

0.361 mi.

1904 ft. Site 2 of 3 in cluster O

Relative: ENGINEERING CONTROLS:

LowerIllinois Epa Id:1130205304Actual:NFR Letter:04/21/2006842 ft.Date NFR Recorded:06/02/2006Comprehensive / Focused:FocusedRemediation Applicant Name:Steve Thomas

RA Company: Enterprise Rent-A-Car Company Midwest

RA Address: 4509 North Brady Street RA City,St,Zip: Davenport, IA 52806

Worker Caution: Yes Acres: 1.001

Land Use: Industrial/Commercial

Ground Water Use Restriction: Yes Highway Authority Agreement: No

S105051750

N/A

ENG CONTROLS

INST CONTROL

SRP

MAP FINDINGS Map ID

Direction Distance

EDR ID Number Elevation Site Database(s) **EPA ID Number**

ENTERPRISE RENT-A-CAR (Continued)

S105051750

Ordinance: No Industrial - Commercial: Yes Slab on Grade: No BCT: No **Building Slab:** No Asphalt Used: Yes Concrete Used: No Clean Soil 3ft: No Clean Soil 10ft: No Alternate Barrier: No

IL INSTUTIONAL CONTROL:

Illinois EPA Id: 1130205304 NFR Letter: 04/21/2006 Date NFR Recorded: 06/02/2006 Comprehensive / Focused: Focused Remediation Applicant Name: Steve Thomas

RA Company: Enterprise Rent-A-Car Company Midwest

RA Address: 4509 North Brady Street RA City,St,Zip: Davenport, IA 52806

Worker Caution: Yes Acres: 1.001

Land Use: Industrial/Commercial

Ground Water Use Restriction: Yes Highway Authority Agreement: No Ordinance: No Industrial - Commercial: Yes Slab on Grade: No BCT: No Building Slab: No Asphalt Used: Yes Concrete Used: No Clean Soil 3ft: No Clean Soil 10ft: No Alternate Barrier: No

SRP:

IL EPA Id: 1130205304 Not reported US EPA Id: -88.963058 Longitude: Latitude: 40.460467 Contact Name: Philip Hernandez 4509 North Brady Street Contact Address: Contact City,St,Zip: Davenport 52806 Date Enrolled: 07/02/2001

Point Of Contact: R. Brandon Lott, P.E. Consultant Company: Farnsworth Group Consultant Address: 2709 McGraw Drive Consultant City, St, Zip: Bloomington 61704-6091

Proj Mgr Assigned: **Todd Gross** Sec. 4 Letter Date: Not reported Active:

Remediation Applicant Co: Enterprise Rent-A-Car

NFRDL:

Effective: True

Industrial/Commercial Land Use:

Map ID MAP FINDINGS

Direction Distance

Distance EDR ID Number Elevation Site EDR ID Number Database(s) EPA ID Number

ENTERPRISE RENT-A-CAR (Continued)

S105051750

SRP

S118873433

N/A

Ground Water Use Restriction: Yes Highway Authority A greement: No Ordinance: No Industrial - Commercial: Yes Slab on Grade: No BCT: No **Building Slab:** No Asphalt Used: Yes Concrete Used: No Clean Soil 3ft: No Clean Soil 10ft: No Alternate Barrier: No

Remediation Applicant Name: Steve Thomas

Remediation Applicant Company: Enterprise Rent-A-Car Company Midwest

Remediation Applicant Address: 4509 North Brady Street Remediation Applicant City, St, Zip: Davenport, IA 52806

Illinois EPA: 1130205304

Site Name: Enterprise Rent-A-Car

NFR Letter: 2006-04-21
NFR Letter Date Recorded: 2006-06-02
Comprehensive/Focused: Focused
Worker Caution: Y
Acres: 1.001

O60 WILDER SUBDIVISION 2ND ADDITION LOTS 3 & 4
ENE IRELAND GROVE ROAD & S MERCER AVE-NW CORNER

1/4-1/2 BLOOMINGTON, IL 61701

0.367 mi.

1937 ft. Site 3 of 3 in cluster O

Relative: SRP:

 Lower
 IL EPA Id:
 1130205506

 Actual:
 US EPA Id:
 Not reported

 842 ft.
 Longitude:
 -88.963263

 Latitude:
 40.459917

Contact Name: Shannon Patterson
Contact Address: 1305 South Mercer Avenue

Contact City,St,Zip: Bloomington 61701 Date Enrolled: 08/30/2016

Point Of Contact:

Consultant Company:

Consultant Address:

Consultant City,St,Zip:

Proj Mgr Assigned:

Zachary Knight, P.E.

Farnsworth Group, Inc.

2709 McGraw Drive

Bloomington 61704

Todd Gross

Sec. 4 Letter Date:

Active:

Not reported
Yes

Remediation Applicant Co: Shannon's Five Star Restaurant

Map ID MAP FINDINGS

Direction Distance

Elevation Site Database(s) EPA ID Number

61 FISCA OIL CO. LUST \$104527762 WNW 2007 SOUTH MAIN N/A

1/4-1/2 BLOOMINGTON, IL 61701

0.420 mi. 2215 ft.

Relative: LUST:

 Lower
 Incident Num:
 891127

 Actual:
 IL EPA Id:
 1130200039

 860 ft.
 Product:
 Other Petroleum

 IEMA Date:
 1989-06-28

 Project Manager:
 Benanti

Project Manager Phone: (217) 524-4649

Email: Trent.Benanti@illinois.gov

PRP Name: Fisca Oil Co.
PRP Contact: Arnold Allen
PRP Address: P.O. Box 3363
PRP City,St,Zip: Kansas City, KS 66103

PRP Phone: 9132367000 Site Classification: Not reported Section 57.5(g) Letter: Not reported Date Section 57.5(g) Letter: Not reported Non LUST Determination Letter: Not reported 2004-01-12 20 Report Received: 45 Report Received: 2004-01-20 NFA/NFR Letter: Not reported NFR Date Recorded: Not reported

 P62
 CORN BELT ENERGY CORP
 LUST
 \$104004231

 NE
 1502 MORRISSEY
 BOL
 N/A

1/4-1/2 BLOOMINGTON, IL 61701

Email:

0.440 mi.

2325 ft. Site 1 of 2 in cluster P

Relative: LUST:

 Lower
 Incident Num:
 972034

 Actual:
 IL EPA Id:
 1130205024

 843 ft.
 Product:
 Diesel

 IEMA Date:
 1997-10-24

 Project Manager:
 Hamilton

 Project Manager Phone:
 Not reported

PRP Name: Corn Belt Energy Corp.

PRP Contact: Ron Stack
PRP Address: P.O. Box 816

PRP City,St,Zip: Bloomington, IL 61702-0816

Not reported

PRP Phone: 3096625330
Site Classification: Not reported
Section 57.5(g) Letter: 732

Date Section 57.5(g) Letter: Not reported Non LUST Determination Letter: Not reported 20 Report Received: 1997-11-21 45 Report Received: 1997-12-18 NFA/NFR Letter: 1999-08-23 NFR Date Recorded: 1999-09-20

BOL:

Site Id: 170000670316 Inv Num: 1130205024 **EDR ID Number**

MAP FINDINGS Map ID

Direction Distance

EDR ID Number Elevation Site Database(s) **EPA ID Number**

CORN BELT ENERGY CORP (Continued)

Interest Name: Corn Belt Energy Corp

Interest Type: BOL Media Code: LAND

L. MARIE BISHOP ESTATE SRP S104492014 63 wsw 2405 SOUTH MAIN STREET N/A

1/4-1/2 **BLOOMINGTON, IL 61704** 0.458 mi.

Relative: SRP:

2420 ft.

Higher IL EPA Id: 1130205239 US EPA Id: Not reported Actual: Longitude: -88.992801 880 ft. Latitude: 40.449326 Contact Name: Michael Boge

> Contact Address: 1302 Dover Road Contact City, St, Zip: Bloomington 61704 01/20/1998 Date Enrolled: Point Of Contact: Judy L. Heleine

Consultant Company: **Testing Service Corporation**

Consultant Address: 2911 Gill Street

Carol Stream 61704-8141 Consultant City, St, Zip:

Mike Charles Proj Mgr Assigned: Sec. 4 Letter Date: Not reported

Active: No

Remediation Applicant Co: L. Marie Bishop Estate

NFRDL:

Effective: True

Land Use: Residential or Industrial/Commercial

Ground Water Use Restriction: Highway Authority A greement: No Ordinance: No Industrial - Commercial: No Slab on Grade: No BCT: No **Building Slab:** No Asphalt Used: No Concrete Used: Nο Clean Soil 3ft: No Clean Soil 10ft: No Alternate Barrier: No

Remediation Applicant Name: Michael Boge Remediation Applicant Company: L. Marie Bishop Estate Remediation Applicant Address: 1302 Dover Road Remediation Applicant City, St, Zip: Bloomington, IL 61704

Illinois EPA: 1130205239 Site Name: L. Marie Bishop Estate

1998-09-01 NFR Letter: NFR Letter Date Recorded: 1998-10-13 Comprehensive Comprehensive/Focused:

Worker Caution: Acres: 1.5 S104004231

Map ID MAP FINDINGS

Direction Distance

Elevation Site Database(s) EPA ID Number

64 QUALITY OIL LUST \$104872121
NE 2613 VETERANS PKWY. N/A

NE 2613 VETERANS PKWY. 1/4-1/2 BLOOMINGTON, IL 61701

0.475 mi. 2506 ft.

Relative: LUST:

 Lower
 Incident Num:
 20002233

 Actual:
 IL EPA Id:
 1130205291

 840 ft.
 Product:
 Other Petroleum

 IEMA Date:
 2000-11-21

IEMA Date: 2000-11-21
Project Manager: Gaydosh
Project Manager Phone: Not reported
Email: Not reported
PRP Name: Quality Oil
PRP Contact: Bill Chaney
PRP Address: 2409 Springfield

PRP Address: 2409 Springfield Rd. PRP City,St,Zip: Bloomington, IL 61701

PRP Phone: 3098284663 Site Classification: Not reported Section 57.5(g) Letter: 732

Date Section 57.5(g) Letter: Not reported Non LUST Determination Letter: 2001-02-06 Not reported 45 Report Received: Not reported NFA/NFR Letter: Not reported NFR Date Recorded: Not reported Not reported

Incident Num: 20120240 IL EPA Id: 1130205291 Product: Other Petroleum IEMA Date: 2012-03-21 Gaydosh Project Manager: Project Manager Phone: Not reported Email: Not reported PRP Name: **United Central Bank** PRP Contact: Carl Peterson

PRP Address: 955 West 175th Street
PRP City,St,Zip: Homewood, IL 60430

PRP Phone: 7087942244
Site Classification: Not reported
Section 57.5(g) Letter: 734

Date Section 57.5(g) Letter: Not reported Non LUST Determination Letter: Not reported 20 Report Received: 2012-08-03 45 Report Received: 2012-09-06 NFA/NFR Letter: Not reported NFR Date Recorded: Not reported

P65 HICKSATOMIC STATIONS INC LUST S104530564
NE 1412 MORRISSEY DR BOL N/A

1/4-1/2 0.479 mi.

2530 ft. Site 2 of 2 in cluster P

BLOOMINGTON, IL 61701

Relative: LUST:

 Lower
 Incident Num:
 20000600

 Actual:
 IL EPA Id:
 1130205267

 841 ft.
 Product:
 Gasoline, Diesel

 IEMA Date:
 2000-04-04

EDR ID Number

Map ID MAP FINDINGS

Direction Distance

Distance Elevation Site EDR ID Number

EDR ID Number

EPA ID Number

HICKSATOMIC STATIONS INC (Continued)

Project Manager: Piggush
Project Manager Phone: (217) 782-3101

Email: Michael.Piggush@illinois.gov PRP Name: Hicks Atomic Stations, Inc.

PRP Contact: Shawn Coady
PRP Address: 204 North Hwy. 54
PRP City, St, Zip: Roberts, IL 60962
PRP Phone: 2173952281
Site Classification: HIGH
Section 57.5(g) Letter: 732

Date Section 57.5(g) Letter: Not reported Non LUST Determination Letter: Not reported 20 Report Received: 2000-05-01 45 Report Received: 2000-05-16 NFA/NFR Letter: 2004-07-13 NFR Date Recorded: 2004-08-16

BOL:

Site Id: 170000672403 Inv Num: 1130205267

Interest Name: Hicksatomic Stations Inc

Interest Type: BOL Media Code: LAND

66 DAIRY MART CONVENIENCE STORE

WNW 1919 SOUTH MAIN ST. 1/4-1/2 BLOOMINGTON, IL 61701

0.497 mi. 2624 ft.

Relative: LUST:

 Lower
 Incident Num:
 972227

 Actual:
 IL EPA Id:
 1130205227

 839 ft.
 Product:
 Gasoline

IEMA Date: 1997-11-19
Project Manager: Davis

Project Manager Phone: (217) 785-7492

Email: Valerie.A.Davis@illinois.gov
PRP Name: Dairy Mart Convenience Stores, Inc.

PRP Contact: Michelle Salvatore

PRP Address: 300 Executive Parkway East

PRP City,St,Zip: Hudson, OH 44234 PRP Phone: 3309227145

Site Classification: HIGH
Section 57.5(g) Letter: 732
Date Section 57.5(g) Letter: Not reported

Non LUST Determination Letter: Not reported 20 Report Received: 1997-12-15 45 Report Received: 1998-01-21 NFA/NFR Letter: 2000-03-15 NFR Date Recorded: 2000-04-25

Incident Num: 961525
IL EPA Id: 1130205227
Product: Unleaded Gas
IEMA Date: 1996-08-23
Project Manager: Davis

S104530564

LUST S104521918

N/A

Map ID MAP FINDINGS Direction

Distance Elevation Site

Database(s)

EDR ID Number EPA ID Number

DAIRY MART CONVENIENCE STORE (Continued)

Project Manager Phone: (217) 785-7492

Email: Valerie.A.Davis@illinois.gov

PRP Name: Dairy Mart
PRP Contact: Harry Perrone
PRP Address: 1 Vision Dr.
PRP City,St,Zip: Enfield, CT 06082
PRP Phone: Not reported
Site Classification: Not reported

Section 57.5(g) Letter: 732

Date Section 57.5(g) Letter: Not reported Non LUST Determination Letter: Not reported 20 Report Received: Not reported 45 Report Received: Not reported NFA/NFR Letter: 1996-10-28 NFR Date Recorded: Not reported

S104521918

Count: 2 records. ORPHAN SUMMARY

City	EDR ID Site Name	Site Address	Zip Database(s)
BLOOMINGTON	S120826047	100 BLOCK OF EAST HAMILTON	61704 CDL
BLOOMINGTON	1003869948 MCLEAN COUNTY LDFL INC	WEST OAKLAND AVE RR 3	61701 SEMS-ARCHIVE

To maintain currency of the following federal and state databases, EDR contacts the appropriate governmental agency on a monthly or quarterly basis, as required.

Number of Days to Update: Provides confirmation that EDR is reporting records that have been updated within 90 days from the date the government agency made the information available to the public.

STANDARD ENVIRONMENTAL RECORDS

Federal NPL site list

NPL: National Priority List

National Priorities List (Superfund). The NPL is a subset of CERCLIS and identifies over 1,200 sites for priority cleanup under the Superfund Program. NPL sites may encompass relatively large areas. As such, EDR provides polygon coverage for over 1,000 NPL site boundaries produced by EPA's Environmental Photographic Interpretation Center (EPIC) and regional EPA offices.

Date of Government Version: 12/11/2017 Source: EPA
Date Data Arrived at EDR: 12/22/2017 Telephone: N/A

Number of Days to Update: 14 Next Scheduled EDR Contact: 07/16/2018
Data Release Frequency: Quarterly

NPL Site Boundaries

Sources

EPA's Environmental Photographic Interpretation Center (EPIC)

Telephone: 202-564-7333

EPA Region 1 EPA Region 6

Telephone 617-918-1143 Telephone: 214-655-6659

EPA Region 3 EPA Region 7

Telephone 215-814-5418 Telephone: 913-551-7247

EPA Region 4 EPA Region 8

Telephone 404-562-8033 Telephone: 303-312-6774

EPA Region 5 EPA Region 9

Telephone 312-886-6686 Telephone: 415-947-4246

EPA Region 10

Telephone 206-553-8665

Proposed NPL: Proposed National Priority List Sites

A site that has been proposed for listing on the National Priorities List through the issuance of a proposed rule in the Federal Register. EPA then accepts public comments on the site, responds to the comments, and places on the NPL those sites that continue to meet the requirements for listing.

Date of Government Version: 12/11/2017 Source: EPA
Date Data Arrived at EDR: 12/22/2017 Telephone: N/A

Number of Days to Update: 14 Next Scheduled EDR Contact: 07/16/2018
Data Release Frequency: Quarterly

NPL LIENS: Federal Superfund Liens

Federal Superfund Liens. Under the authority granted the USEPA by CERCLA of 1980, the USEPA has the authority to file liens against real property in order to recover remedial action expenditures or when the property owner received notification of potential liability. USEPA compiles a listing of filed notices of Superfund Liens.

Date of Government Version: 10/15/1991 Date Data Arrived at EDR: 02/02/1994 Date Made Active in Reports: 03/30/1994

Number of Days to Update: 56

Source: EPA Telephone: 202-564-4267 Last EDR Contact: 08/15/2011

Next Scheduled EDR Contact: 11/28/2011 Data Release Frequency: No Update Planned

Federal Delisted NPL site list

Delisted NPL: National Priority List Deletions

The National Oil and Hazardous Substances Pollution Contingency Plan (NCP) establishes the criteria that the EPA uses to delete sites from the NPL. In accordance with 40 CFR 300.425.(e), sites may be deleted from the NPL where no further response is appropriate.

Date of Government Version: 12/11/2017 Date Data Arrived at EDR: 12/22/2017 Date Made Active in Reports: 01/05/2018

Number of Days to Update: 14

Source: EPA Telephone: N/A

Last EDR Contact: 05/30/2018

Next Scheduled EDR Contact: 07/16/2018 Data Release Frequency: Quarterly

Federal CERCLIS list

FEDERAL FACILITY: Federal Facility Site Information listing

A listing of National Priority List (NPL) and Base Realignment and Closure (BRAC) sites found in the Comprehensive Environmental Response, Compensation and Liability Information System (CERCLIS) Database where EPA Federal Facilities Restoration and Reuse Office is involved in cleanup activities.

Date of Government Version: 11/07/2016
Date Data Arrived at EDR: 01/05/2017
Date Made Active in Reports: 04/07/2017

Number of Days to Update: 92

Source: Environmental Protection Agency

Telephone: 703-603-8704 Last EDR Contact: 04/06/2018

Next Scheduled EDR Contact: 07/16/2018 Data Release Frequency: Varies

SEMS: Superfund Enterprise Management System

SEMS (Superfund Enterprise Management System) tracks hazardous waste sites, potentially hazardous waste sites, and remedial activities performed in support of EPA's Superfund Program across the United States. The list was formerly know as CERCLIS, renamed to SEMS by the EPA in 2015. The list contains data on potentially hazardous waste sites that have been reported to the USEPA by states, municipalities, private companies and private persons, pursuant to Section 103 of the Comprehensive Environmental Response, Compensation, and Liability Act (CERCLA). This dataset also contains sites which are either proposed to or on the National Priorities List (NPL) and the sites which are in the screening and assessment phase for possible inclusion on the NPL.

Date of Government Version: 01/09/2018 Date Data Arrived at EDR: 02/06/2018 Date Made Active in Reports: 04/13/2018

Number of Days to Update: 66

Source: EPA

Telephone: 800-424-9346 Last EDR Contact: 05/30/2018

Next Scheduled EDR Contact: 07/30/2018 Data Release Frequency: Quarterly

Federal CERCLIS NFRAP site list

SEMS-ARCHIVE: Superfund Enterprise Management System Archive

SEMS-ARCHIVE (Superfund Enterprise Management System Archive) tracks sites that have no further interest under the Federal Superfund Program based on available information. The list was formerly known as the CERCLIS-NFRAP, renamed to SEMS ARCHIVE by the EPA in 2015. EPA may perform a minimal level of assessment work at a site while it is archived if site conditions change and/or new information becomes available. Archived sites have been removed and archived from the inventory of SEMS sites. Archived status indicates that, to the best of EPA's knowledge, assessment at a site has been completed and that EPA has determined no further steps will be taken to list the site on the National Priorities List (NPL), unless information indicates this decision was not appropriate or other considerations require a recommendation for listing at a later time. The decision does not necessarily mean that there is no hazard associated with a given site; it only means that based upon available information, the location is not judged to be potential NPL site.

Date of Government Version: 01/09/2018 Date Data Arrived at EDR: 02/06/2018 Date Made Active in Reports: 04/13/2018

Number of Days to Update: 66

Source: EPA

Telephone: 800-424-9346 Last EDR Contact: 05/30/2018

Next Scheduled EDR Contact: 07/30/2018 Data Release Frequency: Quarterly

Federal RCRA CORRACTS facilities list

CORRACTS: Corrective Action Report

CORRACTS identifies hazardous waste handlers with RCRA corrective action activity.

Date of Government Version: 12/11/2017 Date Data Arrived at EDR: 12/26/2017 Date Made Active in Reports: 02/09/2018

Number of Days to Update: 45

Source: EPA

Telephone: 800-424-9346 Last EDR Contact: 03/28/2018

Next Scheduled EDR Contact: 07/09/2018 Data Release Frequency: Quarterly

Federal RCRA non-CORRACTS TSD facilities list

RCRA-TSDF: RCRA - Treatment, Storage and Disposal

RCRAInfo is EPA's comprehensive information system, providing access to data supporting the Resource Conservation and Recovery Act (RCRA) of 1976 and the Hazardous and Solid Waste Amendments (HSWA) of 1984. The database includes selective information on sites which generate, transport, store, treat and/or dispose of hazardous waste as defined by the Resource Conservation and Recovery Act (RCRA). Transporters are individuals or entities that move hazardous waste from the generator offsite to a facility that can recycle, treat, store, or dispose of the waste. TSDFs treat, store, or dispose of the waste.

Date of Government Version: 12/11/2017 Date Data Arrived at EDR: 12/26/2017 Date Made Active in Reports: 02/09/2018

Number of Days to Update: 45

Source: Environmental Protection Agency

Telephone: 312-886-6186 Last EDR Contact: 03/28/2018

Next Scheduled EDR Contact: 07/09/2018 Data Release Frequency: Quarterly

Federal RCRA generators list

RCRA-LQG: RCRA - Large Quantity Generators

RCRAInfo is EPA's comprehensive information system, providing access to data supporting the Resource Conservation and Recovery Act (RCRA) of 1976 and the Hazardous and Solid Waste Amendments (HSWA) of 1984. The database includes selective information on sites which generate, transport, store, treat and/or dispose of hazardous waste as defined by the Resource Conservation and Recovery Act (RCRA). Large quantity generators (LQGs) generate over 1,000 kilograms (kg) of hazardous waste, or over 1 kg of acutely hazardous waste per month.

Date of Government Version: 12/11/2017 Date Data Arrived at EDR: 12/26/2017 Date Made Active in Reports: 02/09/2018

Number of Days to Update: 45

Source: Environmental Protection Agency Telephone: 312-886-6186

Last EDR Contact: 03/28/2018

Next Scheduled EDR Contact: 07/09/2018 Data Release Frequency: Quarterly

RCRA-SQG: RCRA - Small Quantity Generators

RCRAInfo is EPA's comprehensive information system, providing access to data supporting the Resource Conservation and Recovery Act (RCRA) of 1976 and the Hazardous and Solid Waste Amendments (HSWA) of 1984. The database includes selective information on sites which generate, transport, store, treat and/or dispose of hazardous waste as defined by the Resource Conservation and Recovery Act (RCRA). Small quantity generators (SQGs) generate between 100 kg and 1,000 kg of hazardous waste per month.

Date of Government Version: 12/11/2017 Date Data Arrived at EDR: 12/26/2017 Date Made Active in Reports: 02/09/2018

Number of Days to Update: 45

Source: Environmental Protection Agency

Telephone: 312-886-6186 Last EDR Contact: 03/28/2018

Next Scheduled EDR Contact: 07/09/2018
Data Release Frequency: Quarterly

RCRA-CESQG: RCRA - Conditionally Exempt Small Quantity Generators

RCRAInfo is EPA's comprehensive information system, providing access to data supporting the Resource Conservation and Recovery Act (RCRA) of 1976 and the Hazardous and Solid Waste Amendments (HSWA) of 1984. The database includes selective information on sites which generate, transport, store, treat and/or dispose of hazardous waste as defined by the Resource Conservation and Recovery Act (RCRA). Conditionally exempt small quantity generators (CESQGs) generate less than 100 kg of hazardous waste, or less than 1 kg of acutely hazardous waste per month.

Date of Government Version: 12/11/2017 Date Data Arrived at EDR: 12/26/2017 Date Made Active in Reports: 02/09/2018

Number of Days to Update: 45

Source: Environmental Protection Agency

Telephone: 312-886-6186 Last EDR Contact: 03/28/2018

Next Scheduled EDR Contact: 07/09/2018 Data Release Frequency: Quarterly

Federal institutional controls / engineering controls registries

LUCIS: Land Use Control Information System

LUCIS contains records of land use control information pertaining to the former Navy Base Realignment and Closure properties.

Date of Government Version: 02/16/2018 Date Data Arrived at EDR: 02/22/2018 Date Made Active in Reports: 05/11/2018

Number of Days to Update: 78

Source: Department of the Navy Telephone: 843-820-7326 Last EDR Contact: 05/09/2018

Next Scheduled EDR Contact: 08/27/2018 Data Release Frequency: Varies

US ENG CONTROLS: Engineering Controls Sites List

A listing of sites with engineering controls in place. Engineering controls include various forms of caps, building foundations, liners, and treatment methods to create pathway elimination for regulated substances to enter environmental media or effect human health.

Date of Government Version: 02/13/2018 Date Data Arrived at EDR: 02/27/2018 Date Made Active in Reports: 05/11/2018

Number of Days to Update: 73

Source: Environmental Protection Agency

Telephone: 703-603-0695 Last EDR Contact: 05/29/2018

Next Scheduled EDR Contact: 09/10/2018 Data Release Frequency: Varies

US INST CONTROL: Sites with Institutional Controls

A listing of sites with institutional controls in place. Institutional controls include administrative measures, such as groundwater use restrictions, construction restrictions, property use restrictions, and post remediation care requirements intended to prevent exposure to contaminants remaining on site. Deed restrictions are generally required as part of the institutional controls.

Date of Government Version: 02/13/2018 Date Data Arrived at EDR: 02/27/2018 Date Made Active in Reports: 05/11/2018

Number of Days to Update: 73

Source: Environmental Protection Agency

Telephone: 703-603-0695 Last EDR Contact: 05/29/2018

Next Scheduled EDR Contact: 09/10/2018

Data Release Frequency: Varies

Federal ERNS list

ERNS: Emergency Response Notification System

Emergency Response Notification System. ERNS records and stores information on reported releases of oil and hazardous

substances.

Date of Government Version: 01/16/2018 Date Data Arrived at EDR: 01/19/2018 Date Made Active in Reports: 03/23/2018

Number of Days to Update: 63

Source: National Response Center, United States Coast Guard

Telephone: 202-267-2180 Last EDR Contact: 03/27/2018

Next Scheduled EDR Contact: 07/09/2018 Data Release Frequency: Quarterly

State- and tribal - equivalent CERCLIS

SSU: State Sites Unit Listing

The State Response Action Program database identifies the status of all sites under the responsibility of the

Illinois EPA's State Sites Unit.

Date of Government Version: 05/02/2018 Date Data Arrived at EDR: 05/02/2018 Date Made Active in Reports: 05/10/2018

Number of Days to Update: 8

Source: Illinois Environmental Protection Agency

Telephone: 217-524-4826 Last EDR Contact: 04/23/2018

Next Scheduled EDR Contact: 08/06/2018 Data Release Frequency: Varies

State and tribal landfill and/or solid waste disposal site lists

LF WMRC: Waste Management & Research Center Landfill Database

The Waste Management & Research Center Landfill Database includes records from the Department of Public Health, Department of Mines & Minerals, Illinois Environmental Protection Agency, State Geological Survey, Northeastern Illinois Planning Commission and Pollution Control Board.

Date of Government Version: 12/31/2001 Date Data Arrived at EDR: 10/06/2006 Date Made Active in Reports: 11/06/2006

Number of Days to Update: 31

Source: Department of Natural Resources

Telephone: 217-333-8940 Last EDR Contact: 09/18/2009

Next Scheduled EDR Contact: 12/28/2009 Data Release Frequency: No Update Planned

CCDD: Clean Construction or Demolition Debris

Construction and demolition (C and D) debris is nonhazardous, uncontaminated material resulting from construction, remodeling, repair, or demolition of utilities, structures, and roads.

Date of Government Version: 04/11/2018 Date Data Arrived at EDR: 05/01/2018 Date Made Active in Reports: 05/30/2018

Number of Days to Update: 29

Source: Illinois EPA Telephone: 217-524-3300 Last EDR Contact: 04/06/2018

Next Scheduled EDR Contact: 07/23/2018 Data Release Frequency: Varies

SWF/LF: Available Disposal for Solid Waste in Illinois - Solid Waste Landfills Subject to State Surcharge Solid Waste Facilities/Landfill Sites. SWF/LF type records typically contain an inventory of solid waste disposal facilities or landfills in a particular state. Depending on the state, these may be active or inactive facilities or open dumps that failed to meet RCRA Subtitle D Section 4004 criteria for solid waste landfills or disposal sites.

Date of Government Version: 12/31/2016 Date Data Arrived at EDR: 08/03/2017 Date Made Active in Reports: 09/19/2017

Number of Days to Update: 47

Source: Illinois Environmental Protection Agency

Telephone: 217-785-8604 Last EDR Contact: 04/26/2018

Next Scheduled EDR Contact: 08/06/2018 Data Release Frequency: Annually

LF SPECIAL WASTE: Special Waste Site List

These landfills, as of January 1, 1990, accept non-hazardous special waste pursuant to the Illinois EPA Non-Hazardous Special Waste Definition. List A includes landfills that may receive any non-hazardous waste, Non-Regional Pollution Control Facilities are so noted. List B includes landfills designed to receive specific non-hazardous wastes. List B landfills are designated as a Regional Pollution Control Facility by RPCF, or Non-Regional Pollution Control Facility by Non-RPCF.

Date of Government Version: 01/01/1990 Date Data Arrived at EDR: 06/17/2009 Date Made Active in Reports: 07/15/2009

Number of Days to Update: 28

Source: Illinois EPA Telephone: 217-782-9288 Last EDR Contact: 06/10/2009 Next Scheduled EDR Contact: N/A

Data Release Frequency: No Update Planned

IL NIPC: Solid Waste Landfill Inventory

Solid Waste Landfill Inventory. NIPC is an inventory of active and inactive solid waste disposal sites, based on state, local government and historical archive data. Included are numerous sites which previously had never been identified largely because there was no obligation to register such sites prior to 1971.

Date of Government Version: 08/01/1988 Date Data Arrived at EDR: 08/01/1994 Date Made Active in Reports: 08/12/1994

Number of Days to Update: 11

Source: Northeastern Illinois Planning Commission

Telephone: 312-454-0400 Last EDR Contact: 05/23/2006 Next Scheduled EDR Contact: N/A

Data Release Frequency: No Update Planned

State and tribal leaking storage tank lists

LUST: Leaking Underground Storage Tank Sites

Leaking Underground Storage Tank Incident Reports. LUST records contain an inventory of reported leaking underground storage tank incidents. Not all states maintain these records, and the information stored varies by state.

Date of Government Version: 04/23/2018 Date Data Arrived at EDR: 04/24/2018 Date Made Active in Reports: 05/22/2018

Number of Days to Update: 28

Source: Illinois Environmental Protection Agency

Telephone: 217-524-3300 Last EDR Contact: 04/24/2018

Next Scheduled EDR Contact: 08/06/2018 Data Release Frequency: Semi-Annually

INDIAN LUST R4: Leaking Underground Storage Tanks on Indian Land LUSTs on Indian land in Florida, Mississippi and North Carolina.

Date of Government Version: 10/14/2017 Date Data Arrived at EDR: 01/23/2018 Date Made Active in Reports: 04/13/2018

Number of Days to Update: 80

Source: EPA Region 4 Telephone: 404-562-8677 Last EDR Contact: 05/16/2018

Next Scheduled EDR Contact: 08/06/2018 Data Release Frequency: Varies

INDIAN LUST R9: Leaking Underground Storage Tanks on Indian Land LUSTs on Indian land in Arizona, California, New Mexico and Nevada

Date of Government Version: 09/30/2017 Date Data Arrived at EDR: 01/23/2018 Date Made Active in Reports: 04/13/2018

Number of Days to Update: 80

Source: Environmental Protection Agency

Telephone: 415-972-3372 Last EDR Contact: 05/18/2018

Next Scheduled EDR Contact: 08/06/2018 Data Release Frequency: Varies

INDIAN LUST R10: Leaking Underground Storage Tanks on Indian Land LUSTs on Indian land in Alaska, Idaho, Oregon and Washington.

Date of Government Version: 10/24/2017 Date Data Arrived at EDR: 01/23/2018 Date Made Active in Reports: 04/13/2018

Number of Days to Update: 80

Source: EPA Region 10 Telephone: 206-553-2857 Last EDR Contact: 05/18/2018

Next Scheduled EDR Contact: 08/06/2018 Data Release Frequency: Varies

INDIAN LUST R5: Leaking Underground Storage Tanks on Indian Land

Leaking underground storage tanks located on Indian Land in Michigan, Minnesota and Wisconsin.

Date of Government Version: 10/16/2017 Date Data Arrived at EDR: 01/23/2018 Date Made Active in Reports: 04/13/2018

Number of Days to Update: 80

Source: EPA, Region 5 Telephone: 312-886-7439 Last EDR Contact: 05/18/2018

Next Scheduled EDR Contact: 08/06/2018 Data Release Frequency: Varies

INDIAN LUST R1: Leaking Underground Storage Tanks on Indian Land
A listing of leaking underground storage tank locations on Indian Land.

Date of Government Version: 10/14/2017 Date Data Arrived at EDR: 01/23/2018 Date Made Active in Reports: 04/13/2018

Number of Days to Update: 80

Source: EPA Region 1 Telephone: 617-918-1313 Last EDR Contact: 05/18/2018

Next Scheduled EDR Contact: 08/06/2018 Data Release Frequency: Varies

INDIAN LUST R6: Leaking Underground Storage Tanks on Indian Land

LUSTs on Indian land in New Mexico and Oklahoma.

Date of Government Version: 01/06/2018 Date Data Arrived at EDR: 01/23/2018 Date Made Active in Reports: 04/13/2018

Number of Days to Update: 80

Source: EPA Region 6 Telephone: 214-665-6597 Last EDR Contact: 05/18/2018

Next Scheduled EDR Contact: 08/06/2018 Data Release Frequency: Varies

INDIAN LUST R7: Leaking Underground Storage Tanks on Indian Land

LUSTs on Indian land in Iowa, Kansas, and Nebraska

Date of Government Version: 10/12/2017 Date Data Arrived at EDR: 01/23/2018 Date Made Active in Reports: 04/13/2018

Number of Days to Update: 80

Source: EPA Region 7 Telephone: 913-551-7003 Last EDR Contact: 05/18/2018

Next Scheduled EDR Contact: 08/06/2018 Data Release Frequency: Varies

INDIAN LUST R8: Leaking Underground Storage Tanks on Indian Land

LUSTs on Indian land in Colorado, Montana, North Dakota, South Dakota, Utah and Wyoming.

Date of Government Version: 10/12/2017 Date Data Arrived at EDR: 01/23/2018 Date Made Active in Reports: 04/13/2018

Number of Days to Update: 80

Source: EPA Region 8 Telephone: 303-312-6271 Last EDR Contact: 05/18/2018

Next Scheduled EDR Contact: 08/06/2018 Data Release Frequency: Varies

LUST TRUST: Underground Storage Tank Fund Payment Prioirty List

In case sufficient funds are not available in the Underground Storage Tank Fund, requests for payment are entered on the Payment Priority List by "queue date" order. As required by the Environmental Protection Act, the queue date is the date that a complete request for partial or final payment was received by the Agency. The queue date is "officially" confirmed at the end of the payment review process when a Final Decision Letter is sent to the site owner.

Date of Government Version: 06/06/2016 Date Data Arrived at EDR: 07/27/2016 Date Made Active in Reports: 10/18/2016

Number of Days to Update: 83

Source: Illinois EPA Telephone: 217-782-6762 Last EDR Contact: 04/18/2018

Next Scheduled EDR Contact: 08/06/2018 Data Release Frequency: Varies

State and tribal registered storage tank lists

FEMA UST: Underground Storage Tank Listing

A listing of all FEMA owned underground storage tanks.

Date of Government Version: 05/15/2017 Date Data Arrived at EDR: 05/30/2017 Date Made Active in Reports: 10/13/2017

Number of Days to Update: 136

Source: FEMA

Telephone: 202-646-5797 Last EDR Contact: 04/13/2018

Next Scheduled EDR Contact: 07/23/2018 Data Release Frequency: Varies

UST: Underground Storage Tank Facility List

Registered Underground Storage Tanks. UST's are regulated under Subtitle I of the Resource Conservation and Recovery Act (RCRA) and must be registered with the state department responsible for administering the UST program. Available information varies by state program.

Date of Government Version: 04/23/2018 Date Data Arrived at EDR: 04/24/2018 Date Made Active in Reports: 05/10/2018

Number of Days to Update: 16

Source: Illinois State Fire Marshal Telephone: 217-785-0969 Last EDR Contact: 04/24/2018

Next Scheduled EDR Contact: 08/06/2018 Data Release Frequency: Quarterly

AST: Above Ground Storage Tanks

Listing of all aboveground tanks inspected by Office of State Fire Marshal.

Date of Government Version: 01/02/2018 Date Data Arrived at EDR: 02/20/2018 Date Made Active in Reports: 03/12/2018

Number of Days to Update: 20

Source: State Fire Marshal Telephone: 217-785-1011 Last EDR Contact: 05/16/2018

Next Scheduled EDR Contact: 09/03/2018 Data Release Frequency: Varies

INDIAN UST R1: Underground Storage Tanks on Indian Land

The Indian Underground Storage Tank (UST) database provides information about underground storage tanks on Indian land in EPA Region 1 (Connecticut, Maine, Massachusetts, New Hampshire, Rhode Island, Vermont and ten Tribal Nations).

Date of Government Version: 10/14/2017 Date Data Arrived at EDR: 01/23/2018 Date Made Active in Reports: 04/13/2018

Number of Days to Update: 80

Source: EPA, Region 1 Telephone: 617-918-1313 Last EDR Contact: 05/18/2018

Next Scheduled EDR Contact: 08/06/2018 Data Release Frequency: Varies

INDIAN UST R4: Underground Storage Tanks on Indian Land

The Indian Underground Storage Tank (UST) database provides information about underground storage tanks on Indian land in EPA Region 4 (Alabama, Florida, Georgia, Kentucky, Mississippi, North Carolina, South Carolina, Tennessee and Tribal Nations)

Date of Government Version: 10/14/2017 Date Data Arrived at EDR: 01/23/2018 Date Made Active in Reports: 04/13/2018

Number of Days to Update: 80

Source: EPA Region 4 Telephone: 404-562-9424 Last EDR Contact: 05/16/2018

Next Scheduled EDR Contact: 08/06/2018 Data Release Frequency: Varies

INDIAN UST R10: Underground Storage Tanks on Indian Land

The Indian Underground Storage Tank (UST) database provides information about underground storage tanks on Indian land in EPA Region 10 (Alaska, Idaho, Oregon, Washington, and Tribal Nations).

Date of Government Version: 10/24/2017 Date Data Arrived at EDR: 01/23/2018 Date Made Active in Reports: 04/13/2018

Number of Days to Update: 80

Source: EPA Region 10 Telephone: 206-553-2857 Last EDR Contact: 05/18/2018

Next Scheduled EDR Contact: 08/06/2018 Data Release Frequency: Varies

INDIAN UST R9: Underground Storage Tanks on Indian Land

The Indian Underground Storage Tank (UST) database provides information about underground storage tanks on Indian land in EPA Region 9 (Arizona, California, Hawaii, Nevada, the Pacific Islands, and Tribal Nations).

Date of Government Version: 09/30/2017 Date Data Arrived at EDR: 01/23/2018 Date Made Active in Reports: 04/13/2018

Number of Days to Update: 80

Source: EPA Region 9 Telephone: 415-972-3368 Last EDR Contact: 05/18/2018

Next Scheduled EDR Contact: 08/06/2018 Data Release Frequency: Varies

INDIAN UST R8: Underground Storage Tanks on Indian Land

The Indian Underground Storage Tank (UST) database provides information about underground storage tanks on Indian land in EPA Region 8 (Colorado, Montana, North Dakota, South Dakota, Utah, Wyoming and 27 Tribal Nations).

Date of Government Version: 10/12/2017 Date Data Arrived at EDR: 01/23/2018 Date Made Active in Reports: 04/13/2018

Number of Days to Update: 80

Source: EPA Region 8 Telephone: 303-312-6137 Last EDR Contact: 05/18/2018

Next Scheduled EDR Contact: 08/06/2018 Data Release Frequency: Varies

INDIAN UST R7: Underground Storage Tanks on Indian Land

The Indian Underground Storage Tank (UST) database provides information about underground storage tanks on Indian land in EPA Region 7 (Iowa, Kansas, Missouri, Nebraska, and 9 Tribal Nations).

Date of Government Version: 01/13/2018 Date Data Arrived at EDR: 01/23/2018 Date Made Active in Reports: 04/13/2018

Number of Days to Update: 80

Source: EPA Region 7 Telephone: 913-551-7003 Last EDR Contact: 05/18/2018

Next Scheduled EDR Contact: 08/06/2018 Data Release Frequency: Varies

INDIAN UST R6: Underground Storage Tanks on Indian Land

The Indian Underground Storage Tank (UST) database provides information about underground storage tanks on Indian land in EPA Region 6 (Louisiana, Arkansas, Oklahoma, New Mexico, Texas and 65 Tribes).

Date of Government Version: 04/24/2017 Date Data Arrived at EDR: 07/27/2017 Date Made Active in Reports: 12/08/2017

Number of Days to Update: 134

Source: EPA Region 6 Telephone: 214-665-7591 Last EDR Contact: 05/18/2018

Next Scheduled EDR Contact: 08/06/2018 Data Release Frequency: Varies

INDIAN UST R5: Underground Storage Tanks on Indian Land

The Indian Underground Storage Tank (UST) database provides information about underground storage tanks on Indian land in EPA Region 5 (Michigan, Minnesota and Wisconsin and Tribal Nations).

Date of Government Version: 10/16/2017 Date Data Arrived at EDR: 01/23/2018 Date Made Active in Reports: 04/13/2018

Number of Days to Update: 80

Source: EPA Region 5 Telephone: 312-886-6136 Last EDR Contact: 05/18/2018

Next Scheduled EDR Contact: 08/06/2018 Data Release Frequency: Varies

State and tribal institutional control / engineering control registries

ENG CONTROLS: Sites with Engineering Controls

Sites using of engineered barriers (e.g., asphalt or concrete paving).

Date of Government Version: 03/28/2018 Date Data Arrived at EDR: 04/04/2018 Date Made Active in Reports: 05/22/2018

Number of Days to Update: 48

Source: Illinois Environmental Protection Agency

Telephone: 217-782-6761 Last EDR Contact: 04/04/2018

Next Scheduled EDR Contact: 07/16/2018 Data Release Frequency: Quarterly

Inst Control: Institutional Controls

Legal or administrative restrictions on land use and/or other activities (e.g., groundwater use restrictions) which effectively limit exposure to contamination may be employed as alternatives to removal or treatment of contamination.

Date of Government Version: 03/28/2018 Date Data Arrived at EDR: 04/04/2018 Date Made Active in Reports: 05/22/2018

Number of Days to Update: 48

Source: Illinois Environmental Protection Agency

Telephone: 217-782-6761 Last EDR Contact: 04/04/2018

Next Scheduled EDR Contact: 07/16/2018 Data Release Frequency: Quarterly

State and tribal voluntary cleanup sites

INDIAN VCP R7: Voluntary Cleanup Priority Lisitng

A listing of voluntary cleanup priority sites located on Indian Land located in Region 7.

Date of Government Version: 03/20/2008 Date Data Arrived at EDR: 04/22/2008 Date Made Active in Reports: 05/19/2008

Number of Days to Update: 27

Source: EPA, Region 7 Telephone: 913-551-7365 Last EDR Contact: 04/20/2009

Next Scheduled EDR Contact: 07/20/2009 Data Release Frequency: Varies

Data Release Flet

A listing of voluntary cleanup priority sites located on Indian Land located in Region 1.

Date of Government Version: 07/27/2015 Date Data Arrived at EDR: 09/29/2015 Date Made Active in Reports: 02/18/2016

INDIAN VCP R1: Voluntary Cleanup Priority Listing

Number of Days to Update: 142

Source: EPA, Region 1 Telephone: 617-918-1102 Last EDR Contact: 03/21/2018

Next Scheduled EDR Contact: 07/09/2018 Data Release Frequency: Varies

SRP: Site Remediation Program Database

The database identifies the status of all voluntary remediation projects administered through the pre-notice site cleanup program (1989 to 1995) and the site remediation program (1996 to the present).

Date of Government Version: 03/28/2018 Date Data Arrived at EDR: 04/04/2018 Date Made Active in Reports: 05/22/2018

Number of Days to Update: 48

Source: Illinois Environmental Protection Agency

Telephone: 217-785-9407 Last EDR Contact: 04/04/2018

Next Scheduled EDR Contact: 07/16/2018 Data Release Frequency: Semi-Annually

State and tribal Brownfields sites

BROWNFIELDS: Municipal Brownfields Redevelopment Grant Program Project Descriptions

The Illinois Municipal Brownfields Redevelopment Grant Program (MBRGP) offers grants worth a maximum of \$240,000 each to municipalities to assist in site investigation activities, development of cleanup objectives, and performance of cleanup activities. Brownfields are abandoned or underused industrial and/or commercial properties that are contaminated (or thought to be contaminated) and have an active potential for redevelopment.

Date of Government Version: 02/11/2010 Date Data Arrived at EDR: 07/31/2014 Date Made Active in Reports: 09/08/2014

Number of Days to Update: 39

Source: Illinois Environmental Protection Agency

Telephone: 217-785-3486 Last EDR Contact: 04/26/2018

Next Scheduled EDR Contact: 08/06/2018 Data Release Frequency: Varies

BROWNFIELDS: Redevelopment Assessment Database

The Office of Site Evaluations Redevelopment Assessment database identifies the status of all properties within the State in which the Illinois EPA's Office of Site Evaluation has conducted a municipal Brownfield Redevelopment Assessment.

Date of Government Version: 04/23/2018 Date Data Arrived at EDR: 04/24/2018 Date Made Active in Reports: 05/22/2018

Number of Days to Update: 28

Source: Illinois Environmental Protection Agency

Telephone: 217-524-1658 Last EDR Contact: 04/24/2018

Next Scheduled EDR Contact: 08/06/2018

Data Release Frequency: Varies

ADDITIONAL ENVIRONMENTAL RECORDS

Local Brownfield lists

US BROWNFIELDS: A Listing of Brownfields Sites

Brownfields are real property, the expansion, redevelopment, or reuse of which may be complicated by the presence or potential presence of a hazardous substance, pollutant, or contaminant. Cleaning up and reinvesting in these properties takes development pressures off of undeveloped, open land, and both improves and protects the environment. Assessment, Cleanup and Redevelopment Exchange System (ACRES) stores information reported by EPA Brownfields grant recipients on brownfields properties assessed or cleaned up with grant funding as well as information on Targeted Brownfields Assessments performed by EPA Regions. A listing of ACRES Brownfield sites is obtained from Cleanups in My Community. Cleanups in My Community provides information on Brownfields properties for which information is reported back to EPA, as well as areas served by Brownfields grant programs.

Date of Government Version: 01/19/2018 Date Data Arrived at EDR: 01/19/2018 Date Made Active in Reports: 02/09/2018

Number of Days to Update: 21

Source: Environmental Protection Agency

Telephone: 202-566-2777 Last EDR Contact: 03/21/2018

Next Scheduled EDR Contact: 07/02/2018 Data Release Frequency: Semi-Annually

Local Lists of Landfill / Solid Waste Disposal Sites

INDIAN ODI: Report on the Status of Open Dumps on Indian Lands

Location of open dumps on Indian land.

Date of Government Version: 12/31/1998 Date Data Arrived at EDR: 12/03/2007 Date Made Active in Reports: 01/24/2008

Number of Days to Update: 52

Source: Environmental Protection Agency

Telephone: 703-308-8245 Last EDR Contact: 01/30/2018

Next Scheduled EDR Contact: 05/14/2018
Data Release Frequency: Varies

DEBRIS REGION 9: Torres Martinez Reservation Illegal Dump Site Locations

A listing of illegal dump sites location on the Torres Martinez Indian Reservation located in eastern Riverside County and northern Imperial County, California.

Date of Government Version: 01/12/2009 Date Data Arrived at EDR: 05/07/2009 Date Made Active in Reports: 09/21/2009

Number of Days to Update: 137

Source: EPA, Region 9 Telephone: 415-947-4219 Last EDR Contact: 04/18/2018

Next Scheduled EDR Contact: 08/06/2018
Data Release Frequency: No Update Planned

ODI: Open Dump Inventory

An open dump is defined as a disposal facility that does not comply with one or more of the Part 257 or Part 258 Subtitle D Criteria.

Date of Government Version: 06/30/1985 Date Data Arrived at EDR: 08/09/2004 Date Made Active in Reports: 09/17/2004

Number of Days to Update: 39

Source: Environmental Protection Agency

Telephone: 800-424-9346 Last EDR Contact: 06/09/2004 Next Scheduled EDR Contact: N/A

Data Release Frequency: No Update Planned

IHS OPEN DUMPS: Open Dumps on Indian Land

A listing of all open dumps located on Indian Land in the United States.

Date of Government Version: 04/01/2014 Date Data Arrived at EDR: 08/06/2014 Date Made Active in Reports: 01/29/2015

Number of Days to Update: 176

Source: Department of Health & Human Serivces, Indian Health Service

Telephone: 301-443-1452 Last EDR Contact: 05/04/2018

Next Scheduled EDR Contact: 08/13/2018 Data Release Frequency: Varies

Local Lists of Hazardous waste / Contaminated Sites

US HIST CDL: National Clandestine Laboratory Register

A listing of clandestine drug lab locations that have been removed from the DEAs National Clandestine Laboratory Register.

Date of Government Version: 02/22/2018 Date Data Arrived at EDR: 03/01/2018 Date Made Active in Reports: 05/11/2018

Number of Days to Update: 71

Source: Drug Enforcement Administration

Telephone: 202-307-1000 Last EDR Contact: 05/30/2018

Next Scheduled EDR Contact: 09/10/2018
Data Release Frequency: No Update Planned

CDL: Meth Drug Lab Site Listing

A listing of clandestine/meth drug lab locations.

Date of Government Version: 04/09/2018 Date Data Arrived at EDR: 04/17/2018 Date Made Active in Reports: 05/22/2018

Number of Days to Update: 35

Source: Department of Public Health

Telephone: 217-782-5750 Last EDR Contact: 04/06/2018

Next Scheduled EDR Contact: 07/23/2018

Data Release Frequency: Varies

US CDL: Clandestine Drug Labs

A listing of clandestine drug lab locations. The U.S. Department of Justice ("the Department") provides this web site as a public service. It contains addresses of some locations where law enforcement agencies reported they found chemicals or other items that indicated the presence of either clandestine drug laboratories or dumpsites. In most cases, the source of the entries is not the Department, and the Department has not verified the entry and does not guarantee its accuracy. Members of the public must verify the accuracy of all entries by, for example, contacting local law enforcement and local health departments.

Date of Government Version: 02/22/2018 Date Data Arrived at EDR: 03/01/2018 Date Made Active in Reports: 05/11/2018

Number of Days to Update: 71

Source: Drug Enforcement Administration

Telephone: 202-307-1000 Last EDR Contact: 05/30/2018

Next Scheduled EDR Contact: 09/10/2018 Data Release Frequency: Quarterly

Local Land Records

LIENS 2: CERCLA Lien Information

A Federal CERCLA ('Superfund') lien can exist by operation of law at any site or property at which EPA has spent Superfund monies. These monies are spent to investigate and address releases and threatened releases of contamination. CERCLIS provides information as to the identity of these sites and properties.

Date of Government Version: 01/09/2018 Date Data Arrived at EDR: 02/06/2018 Date Made Active in Reports: 05/11/2018

Number of Days to Update: 94

Source: Environmental Protection Agency

Telephone: 202-564-6023 Last EDR Contact: 05/30/2018

Next Scheduled EDR Contact: 08/06/2018 Data Release Frequency: Semi-Annually

Records of Emergency Release Reports

HMIRS: Hazardous Materials Information Reporting System

Hazardous Materials Incident Report System. HMIRS contains hazardous material spill incidents reported to DOT.

Date of Government Version: 01/19/2018 Date Data Arrived at EDR: 01/19/2018 Date Made Active in Reports: 03/23/2018

Number of Days to Update: 63

Source: U.S. Department of Transportation

Telephone: 202-366-4555 Last EDR Contact: 03/27/2018

Next Scheduled EDR Contact: 07/09/2018 Data Release Frequency: Quarterly

SPILLS: State spills

A listing of incidents reported to the Office of Emergency Response.

Date of Government Version: 04/23/2018 Date Data Arrived at EDR: 05/01/2018 Date Made Active in Reports: 05/17/2018

Number of Days to Update: 16

Source: Illinois EPA Telephone: 217-782-3637 Last EDR Contact: 04/06/2018

Next Scheduled EDR Contact: 07/23/2018 Data Release Frequency: Semi-Annually

IEMA SPILLS: Illinois Emergency Management Agency Spills

A listing of hazardous materials incidents reported to the Illinois Emergency Management Agency.

Date of Government Version: 05/01/2018 Date Data Arrived at EDR: 05/03/2018 Date Made Active in Reports: 05/17/2018

Number of Days to Update: 14

Source: Illinois Emergency Management Agency

Telephone: 217-524-0770 Last EDR Contact: 05/03/2018

Next Scheduled EDR Contact: 08/13/2018 Data Release Frequency: Quarterly

SPILLS 90: SPILLS90 data from FirstSearch

Spills 90 includes those spill and release records available exclusively from FirstSearch databases. Typically, they may include chemical, oil and/or hazardous substance spills recorded after 1990. Duplicate records that are already included in EDR incident and release records are not included in Spills 90.

Date of Government Version: 07/18/2012 Date Data Arrived at EDR: 01/03/2013 Date Made Active in Reports: 03/15/2013

Number of Days to Update: 71

Source: FirstSearch Telephone: N/A

Last EDR Contact: 01/03/2013 Next Scheduled EDR Contact: N/A

Data Release Frequency: No Update Planned

Other Ascertainable Records

RCRA NonGen / NLR: RCRA - Non Generators / No Longer Regulated

RCRAInfo is EPA's comprehensive information system, providing access to data supporting the Resource Conservation and Recovery Act (RCRA) of 1976 and the Hazardous and Solid Waste Amendments (HSWA) of 1984. The database includes selective information on sites which generate, transport, store, treat and/or dispose of hazardous waste as defined by the Resource Conservation and Recovery Act (RCRA). Non-Generators do not presently generate hazardous waste.

Date of Government Version: 12/11/2017 Date Data Arrived at EDR: 12/26/2017 Date Made Active in Reports: 02/09/2018

Number of Days to Update: 45

Source: Environmental Protection Agency

Telephone: 312-886-6186 Last EDR Contact: 03/28/2018

Next Scheduled EDR Contact: 07/09/2018 Data Release Frequency: Quarterly

FUDS: Formerly Used Defense Sites

The listing includes locations of Formerly Used Defense Sites properties where the US Army Corps of Engineers is actively working or will take necessary cleanup actions.

Date of Government Version: 01/31/2015 Date Data Arrived at EDR: 07/08/2015 Date Made Active in Reports: 10/13/2015

Number of Days to Update: 97

Source: U.S. Army Corps of Engineers

Telephone: 202-528-4285 Last EDR Contact: 05/25/2018

Next Scheduled EDR Contact: 09/03/2018

Data Release Frequency: Varies

DOD: Department of Defense Sites

This data set consists of federally owned or administered lands, administered by the Department of Defense, that have any area equal to or greater than 640 acres of the United States, Puerto Rico, and the U.S. Virgin Islands.

Date of Government Version: 12/31/2005 Date Data Arrived at EDR: 11/10/2006 Date Made Active in Reports: 01/11/2007

Number of Days to Update: 62

Source: USGS Telephone: 888-275-8747 Last EDR Contact: 04/13/2018

Next Scheduled EDR Contact: 07/23/2018 Data Release Frequency: Semi-Annually

FEDLAND: Federal and Indian Lands

Federally and Indian administrated lands of the United States. Lands included are administrated by: Army Corps of Engineers, Bureau of Reclamation, National Wild and Scenic River, National Wildlife Refuge, Public Domain Land, Wilderness, Wilderness Study Area, Wildlife Management Area, Bureau of Indian Affairs, Bureau of Land Management, Department of Justice, Forest Service, Fish and Wildlife Service, National Park Service.

Date of Government Version: 12/31/2005 Date Data Arrived at EDR: 02/06/2006 Date Made Active in Reports: 01/11/2007

Number of Days to Update: 339

Source: U.S. Geological Survey Telephone: 888-275-8747 Last EDR Contact: 04/11/2018

Next Scheduled EDR Contact: 07/23/2018

Data Release Frequency: N/A

SCRD DRYCLEANERS: State Coalition for Remediation of Drycleaners Listing

The State Coalition for Remediation of Drycleaners was established in 1998, with support from the U.S. EPA Office of Superfund Remediation and Technology Innovation. It is comprised of representatives of states with established drycleaner remediation programs. Currently the member states are Alabama, Connecticut, Florida, Illinois, Kansas, Minnesota, Missouri, North Carolina, Oregon, South Carolina, Tennessee, Texas, and Wisconsin.

Date of Government Version: 01/01/2017 Date Data Arrived at EDR: 02/03/2017 Date Made Active in Reports: 04/07/2017

Number of Days to Update: 63

Source: Environmental Protection Agency

Telephone: 615-532-8599 Last EDR Contact: 05/15/2018

Next Scheduled EDR Contact: 08/27/2018 Data Release Frequency: Varies

US FIN ASSUR: Financial Assurance Information

All owners and operators of facilities that treat, store, or dispose of hazardous waste are required to provide proof that they will have sufficient funds to pay for the clean up, closure, and post-closure care of their facilities.

Date of Government Version: 01/11/2018 Date Data Arrived at EDR: 01/19/2018 Date Made Active in Reports: 03/02/2018

Number of Days to Update: 42

Source: Environmental Protection Agency

Telephone: 202-566-1917 Last EDR Contact: 03/27/2018

Next Scheduled EDR Contact: 07/09/2018 Data Release Frequency: Quarterly

EPA WATCH LIST: EPA WATCH LIST

EPA maintains a "Watch List" to facilitate dialogue between EPA, state and local environmental agencies on enforcement matters relating to facilities with alleged violations identified as either significant or high priority. Being on the Watch List does not mean that the facility has actually violated the law only that an investigation by EPA or a state or local environmental agency has led those organizations to allege that an unproven violation has in fact occurred. Being on the Watch List does not represent a higher level of concern regarding the alleged violations that were detected, but instead indicates cases requiring additional dialogue between EPA, state and local agencies - primarily because of the length of time the alleged violation has gone unaddressed or unresolved.

Date of Government Version: 08/30/2013 Date Data Arrived at EDR: 03/21/2014 Date Made Active in Reports: 06/17/2014

Number of Days to Update: 88

Source: Environmental Protection Agency

Telephone: 617-520-3000 Last EDR Contact: 05/07/2018

Next Scheduled EDR Contact: 08/20/2018
Data Release Frequency: Quarterly

2020 COR ACTION: 2020 Corrective Action Program List

The EPA has set ambitious goals for the RCRA Corrective Action program by creating the 2020 Corrective Action Universe. This RCRA cleanup baseline includes facilities expected to need corrective action. The 2020 universe contains a wide variety of sites. Some properties are heavily contaminated while others were contaminated but have since been cleaned up. Still others have not been fully investigated yet, and may require little or no remediation. Inclusion in the 2020 Universe does not necessarily imply failure on the part of a facility to meet its RCRA obligations.

Date of Government Version: 04/22/2013 Date Data Arrived at EDR: 03/03/2015 Date Made Active in Reports: 03/09/2015

Number of Days to Update: 6

Source: Environmental Protection Agency

Telephone: 703-308-4044 Last EDR Contact: 05/08/2018

Next Scheduled EDR Contact: 08/20/2018 Data Release Frequency: Varies

TSCA: Toxic Substances Control Act

Toxic Substances Control Act. TSCA identifies manufacturers and importers of chemical substances included on the TSCA Chemical Substance Inventory list. It includes data on the production volume of these substances by plant

Date of Government Version: 12/31/2016 Date Data Arrived at EDR: 06/21/2017 Date Made Active in Reports: 01/05/2018

Number of Days to Update: 198

Source: EPA

Telephone: 202-260-5521 Last EDR Contact: 03/23/2018

Next Scheduled EDR Contact: 07/02/2018 Data Release Frequency: Every 4 Years

TRIS: Toxic Chemical Release Inventory System

Toxic Release Inventory System. TRIS identifies facilities which release toxic chemicals to the air, water and land in reportable quantities under SARA Title III Section 313.

Date of Government Version: 12/31/2016 Date Data Arrived at EDR: 01/10/2018 Date Made Active in Reports: 01/12/2018

Number of Days to Update: 2

Source: EPA

Telephone: 202-566-0250 Last EDR Contact: 05/25/2018

Next Scheduled EDR Contact: 09/03/2018 Data Release Frequency: Annually

SSTS: Section 7 Tracking Systems

Section 7 of the Federal Insecticide, Fungicide and Rodenticide Act, as amended (92 Stat. 829) requires all registered pesticide-producing establishments to submit a report to the Environmental Protection Agency by March 1st each year. Each establishment must report the types and amounts of pesticides, active ingredients and devices being produced, and those having been produced and sold or distributed in the past year.

Date of Government Version: 12/31/2009 Date Data Arrived at EDR: 12/10/2010 Date Made Active in Reports: 02/25/2011

Number of Days to Update: 77

Source: EPA

Telephone: 202-564-4203 Last EDR Contact: 04/09/2018

Next Scheduled EDR Contact: 08/06/2018 Data Release Frequency: Annually

ROD: Records Of Decision

Record of Decision. ROD documents mandate a permanent remedy at an NPL (Superfund) site containing technical and health information to aid in the cleanup.

Date of Government Version: 01/09/2018 Date Data Arrived at EDR: 02/06/2018 Date Made Active in Reports: 05/11/2018

Number of Days to Update: 94

Source: EPA

Telephone: 703-416-0223 Last EDR Contact: 05/30/2018

Next Scheduled EDR Contact: 09/17/2018 Data Release Frequency: Annually

RMP: Risk Management Plans

When Congress passed the Clean Air Act Amendments of 1990, it required EPA to publish regulations and guidance for chemical accident prevention at facilities using extremely hazardous substances. The Risk Management Program Rule (RMP Rule) was written to implement Section 112(r) of these amendments. The rule, which built upon existing industry codes and standards, requires companies of all sizes that use certain flammable and toxic substances to develop a Risk Management Program, which includes a(n): Hazard assessment that details the potential effects of an accidental release, an accident history of the last five years, and an evaluation of worst-case and alternative accidental releases; Prevention program that includes safety precautions and maintenance, monitoring, and employee training measures; and Emergency response program that spells out emergency health care, employee training measures and procedures for informing the public and response agencies (e.g the fire department) should an accident occur.

Date of Government Version: 11/02/2017 Date Data Arrived at EDR: 11/17/2017 Date Made Active in Reports: 12/08/2017

Number of Days to Update: 21

Source: Environmental Protection Agency

Telephone: 202-564-8600 Last EDR Contact: 04/20/2018

Next Scheduled EDR Contact: 08/06/2018 Data Release Frequency: Varies

RAATS: RCRA Administrative Action Tracking System

RCRA Administration Action Tracking System. RAATS contains records based on enforcement actions issued under RCRA pertaining to major violators and includes administrative and civil actions brought by the EPA. For administration actions after September 30, 1995, data entry in the RAATS database was discontinued. EPA will retain a copy of the database for historical records. It was necessary to terminate RAATS because a decrease in agency resources made it impossible to continue to update the information contained in the database.

Date of Government Version: 04/17/1995 Date Data Arrived at EDR: 07/03/1995 Date Made Active in Reports: 08/07/1995

Number of Days to Update: 35

Source: EPA

Telephone: 202-564-4104 Last EDR Contact: 06/02/2008

Next Scheduled EDR Contact: 09/01/2008 Data Release Frequency: No Update Planned

PRP: Potentially Responsible Parties

A listing of verified Potentially Responsible Parties

Date of Government Version: 10/25/2013 Date Data Arrived at EDR: 10/17/2014 Date Made Active in Reports: 10/20/2014

Number of Days to Update: 3

Source: EPA

Telephone: 202-564-6023 Last EDR Contact: 05/30/2018

Next Scheduled EDR Contact: 08/20/2018 Data Release Frequency: Quarterly

PADS: PCB Activity Database System

PCB Activity Database. PADS Identifies generators, transporters, commercial storers and/or brokers and disposers of PCB's who are required to notify the EPA of such activities.

Date of Government Version: 06/01/2017 Date Data Arrived at EDR: 06/09/2017 Date Made Active in Reports: 10/13/2017

Number of Days to Update: 126

Source: EPA

Telephone: 202-566-0500 Last EDR Contact: 04/13/2018

Next Scheduled EDR Contact: 07/23/2018
Data Release Frequency: Annually

ICIS: Integrated Compliance Information System

The Integrated Compliance Information System (ICIS) supports the information needs of the national enforcement and compliance program as well as the unique needs of the National Pollutant Discharge Elimination System (NPDES) program.

Date of Government Version: 11/18/2016 Date Data Arrived at EDR: 11/23/2016 Date Made Active in Reports: 02/10/2017

Number of Days to Update: 79

Source: Environmental Protection Agency

Telephone: 202-564-2501 Last EDR Contact: 04/09/2018

Next Scheduled EDR Contact: 07/23/2018
Data Release Frequency: Quarterly

FTTS: FIFRA/ TSCA Tracking System - FIFRA (Federal Insecticide, Fungicide, & Rodenticide Act)/TSCA (Toxic Substances Control Act)

FTTS tracks administrative cases and pesticide enforcement actions and compliance activities related to FIFRA, TSCA and EPCRA (Emergency Planning and Community Right-to-Know Act). To maintain currency, EDR contacts the Agency on a quarterly basis.

Date of Government Version: 04/09/2009 Date Data Arrived at EDR: 04/16/2009 Date Made Active in Reports: 05/11/2009

Number of Days to Update: 25

Source: EPA/Office of Prevention, Pesticides and Toxic Substances

Telephone: 202-566-1667 Last EDR Contact: 08/18/2017

Next Scheduled EDR Contact: 12/04/2017 Data Release Frequency: Quarterly

FTTS INSP: FIFRA/ TSCA Tracking System - FIFRA (Federal Insecticide, Fungicide, & Rodenticide Act)/TSCA (Toxic Substances Control Act) A listing of FIFRA/TSCA Tracking System (FTTS) inspections and enforcements.

Date of Government Version: 04/09/2009 Date Data Arrived at EDR: 04/16/2009 Date Made Active in Reports: 05/11/2009

Number of Days to Update: 25

Telephone: 202-566-1667 Last EDR Contact: 08/18/2017

Next Scheduled EDR Contact: 12/04/2017 Data Release Frequency: Quarterly

MLTS: Material Licensing Tracking System

MLTS is maintained by the Nuclear Regulatory Commission and contains a list of approximately 8,100 sites which possess or use radioactive materials and which are subject to NRC licensing requirements. To maintain currency, EDR contacts the Agency on a quarterly basis.

Source: EPA

Date of Government Version: 08/30/2016 Date Data Arrived at EDR: 09/08/2016 Date Made Active in Reports: 10/21/2016

Number of Days to Update: 43

Source: Nuclear Regulatory Commission

Telephone: 301-415-7169 Last EDR Contact: 05/03/2018

Next Scheduled EDR Contact: 08/20/2018
Data Release Frequency: Quarterly

COAL ASH DOE: Steam-Electric Plant Operation Data

A listing of power plants that store ash in surface ponds.

Date of Government Version: 12/31/2005 Date Data Arrived at EDR: 08/07/2009 Date Made Active in Reports: 10/22/2009

Number of Days to Update: 76

Source: Department of Energy Telephone: 202-586-8719 Last EDR Contact: 03/09/2018

Next Scheduled EDR Contact: 06/18/2018 Data Release Frequency: Varies

COAL ASH EPA: Coal Combustion Residues Surface Impoundments List

A listing of coal combustion residues surface impoundments with high hazard potential ratings.

Date of Government Version: 07/01/2014 Date Data Arrived at EDR: 09/10/2014 Date Made Active in Reports: 10/20/2014

Number of Days to Update: 40

Source: Environmental Protection Agency

Telephone: N/A

Last EDR Contact: 06/04/2018

Next Scheduled EDR Contact: 09/17/2018 Data Release Frequency: Varies

PCB TRANSFORMER: PCB Transformer Registration Database

The database of PCB transformer registrations that includes all PCB registration submittals.

Date of Government Version: 05/24/2017 Date Data Arrived at EDR: 11/30/2017 Date Made Active in Reports: 12/15/2017

Number of Days to Update: 15

Source: Environmental Protection Agency Telephone: 202-566-0517

Last EDR Contact: 04/27/2018

Next Scheduled EDR Contact: 08/06/2018 Data Release Frequency: Varies

RADINFO: Radiation Information Database

The Radiation Information Database (RADINFO) contains information about facilities that are regulated by U.S. Environmental Protection Agency (EPA) regulations for radiation and radioactivity.

Date of Government Version: 01/03/2018 Date Data Arrived at EDR: 01/04/2018 Date Made Active in Reports: 04/13/2018

Number of Days to Update: 99

Source: Environmental Protection Agency

Telephone: 202-343-9775 Last EDR Contact: 04/05/2018

Next Scheduled EDR Contact: 07/16/2018 Data Release Frequency: Quarterly

HIST FTTS: FIFRA/TSCA Tracking System Administrative Case Listing

A complete administrative case listing from the FIFRA/TSCA Tracking System (FTTS) for all ten EPA regions. The information was obtained from the National Compliance Database (NCDB). NCDB supports the implementation of FIFRA (Federal Insecticide, Fungicide, and Rodenticide Act) and TSCA (Toxic Substances Control Act). Some EPA regions are now closing out records. Because of that, and the fact that some EPA regions are not providing EPA Headquarters with updated records, it was decided to create a HIST FTTS database. It included records that may not be included in the newer FTTS database updates. This database is no longer updated.

Date of Government Version: 10/19/2006 Date Data Arrived at EDR: 03/01/2007 Date Made Active in Reports: 04/10/2007

Number of Days to Update: 40

Source: Environmental Protection Agency

Telephone: 202-564-2501 Last EDR Contact: 12/17/2007

Next Scheduled EDR Contact: 03/17/2008 Data Release Frequency: No Update Planned

HIST FTTS INSP: FIFRA/TSCA Tracking System Inspection & Enforcement Case Listing

A complete inspection and enforcement case listing from the FIFRA/TSCA Tracking System (FTTS) for all ten EPA regions. The information was obtained from the National Compliance Database (NCDB). NCDB supports the implementation of FIFRA (Federal Insecticide, Fungicide, and Rodenticide Act) and TSCA (Toxic Substances Control Act). Some EPA regions are now closing out records. Because of that, and the fact that some EPA regions are not providing EPA Headquarters with updated records, it was decided to create a HIST FTTS database. It included records that may not be included in the newer FTTS database updates. This database is no longer updated.

Date of Government Version: 10/19/2006 Date Data Arrived at EDR: 03/01/2007 Date Made Active in Reports: 04/10/2007

Number of Days to Update: 40

Source: Environmental Protection Agency

Telephone: 202-564-2501 Last EDR Contact: 12/17/2008

Next Scheduled EDR Contact: 03/17/2008 Data Release Frequency: No Update Planned

DOT OPS: Incident and Accident Data

Department of Transporation, Office of Pipeline Safety Incident and Accident data.

Date of Government Version: 07/31/2012 Date Data Arrived at EDR: 08/07/2012 Date Made Active in Reports: 09/18/2012

Number of Days to Update: 42

Source: Department of Transporation, Office of Pipeline Safety

Telephone: 202-366-4595 Last EDR Contact: 05/03/2018

Next Scheduled EDR Contact: 08/13/2018 Data Release Frequency: Varies

CONSENT: Superfund (CERCLA) Consent Decrees

Major legal settlements that establish responsibility and standards for cleanup at NPL (Superfund) sites. Released periodically by United States District Courts after settlement by parties to litigation matters.

Date of Government Version: 12/31/2017 Date Data Arrived at EDR: 01/24/2018 Date Made Active in Reports: 04/13/2018

Number of Days to Update: 79

Source: Department of Justice, Consent Decree Library

Telephone: Varies

Last EDR Contact: 04/06/2018

Next Scheduled EDR Contact: 07/02/2018 Data Release Frequency: Varies

BRS: Biennial Reporting System

The Biennial Reporting System is a national system administered by the EPA that collects data on the generation and management of hazardous waste. BRS captures detailed data from two groups: Large Quantity Generators (LQG) and Treatment, Storage, and Disposal Facilities.

Date of Government Version: 12/31/2015 Date Data Arrived at EDR: 02/22/2017 Date Made Active in Reports: 09/28/2017

Number of Days to Update: 218

Source: EPA/NTIS Telephone: 800-424-9346 Last EDR Contact: 05/25/2018

Next Scheduled EDR Contact: 09/03/2018 Data Release Frequency: Biennially

INDIAN RESERV: Indian Reservations

This map layer portrays Indian administered lands of the United States that have any area equal to or greater

than 640 acres.

Date of Government Version: 12/31/2014 Date Data Arrived at EDR: 07/14/2015 Date Made Active in Reports: 01/10/2017

Number of Days to Update: 546

Source: USGS

Telephone: 202-208-3710 Last EDR Contact: 04/11/2018

Next Scheduled EDR Contact: 07/23/2018 Data Release Frequency: Semi-Annually

FUSRAP: Formerly Utilized Sites Remedial Action Program

DOE established the Formerly Utilized Sites Remedial Action Program (FUSRAP) in 1974 to remediate sites where radioactive contamination remained from Manhattan Project and early U.S. Atomic Energy Commission (AEC) operations.

Date of Government Version: 12/23/2016 Date Data Arrived at EDR: 12/27/2016 Date Made Active in Reports: 02/17/2017

Number of Days to Update: 52

Source: Department of Energy Telephone: 202-586-3559 Last EDR Contact: 05/07/2018

Next Scheduled EDR Contact: 08/20/2018 Data Release Frequency: Varies

UMTRA: Uranium Mill Tailings Sites

Uranium ore was mined by private companies for federal government use in national defense programs. When the mills shut down, large piles of the sand-like material (mill tailings) remain after uranium has been extracted from the ore. Levels of human exposure to radioactive materials from the piles are low; however, in some cases tailings were used as construction materials before the potential health hazards of the tailings were recognized.

Date of Government Version: 06/23/2017 Date Data Arrived at EDR: 10/11/2017 Date Made Active in Reports: 11/03/2017

Number of Days to Update: 23

Source: Department of Energy Telephone: 505-845-0011 Last EDR Contact: 05/18/2018

Next Scheduled EDR Contact: 09/03/2018 Data Release Frequency: Varies

LEAD SMELTER 1: Lead Smelter Sites

A listing of former lead smelter site locations.

Date of Government Version: 01/09/2018 Date Data Arrived at EDR: 02/06/2018 Date Made Active in Reports: 03/02/2018

Number of Days to Update: 24

Source: Environmental Protection Agency

Telephone: 703-603-8787 Last EDR Contact: 05/30/2018

Next Scheduled EDR Contact: 07/16/2018

Data Release Frequency: Varies

LEAD SMELTER 2: Lead Smelter Sites

A list of several hundred sites in the U.S. where secondary lead smelting was done from 1931and 1964. These sites may pose a threat to public health through ingestion or inhalation of contaminated soil or dust

Date of Government Version: 04/05/2001 Date Data Arrived at EDR: 10/27/2010 Date Made Active in Reports: 12/02/2010

Number of Days to Update: 36

Source: American Journal of Public Health

Telephone: 703-305-6451 Last EDR Contact: 12/02/2009 Next Scheduled EDR Contact: N/A

Data Release Frequency: No Update Planned

US AIRS (AFS): Aerometric Information Retrieval System Facility Subsystem (AFS)

The database is a sub-system of Aerometric Information Retrieval System (AIRS). AFS contains compliance data on air pollution point sources regulated by the U.S. EPA and/or state and local air regulatory agencies. This information comes from source reports by various stationary sources of air pollution, such as electric power plants, steel mills, factories, and universities, and provides information about the air pollutants they produce. Action, air program, air program pollutant, and general level plant data. It is used to track emissions and compliance data from industrial plants.

Telephone: 202-564-2496

Last EDR Contact: 09/26/2017

Date of Government Version: 10/12/2016 Date Data Arrived at EDR: 10/26/2016 Date Made Active in Reports: 02/03/2017

Number of Days to Update: 100

US AIRS MINOR: Air Facility System Data A listing of minor source facilities.

Date of Government Version: 10/12/2016 Date Data Arrived at EDR: 10/26/2016 Date Made Active in Reports: 02/03/2017

Number of Days to Update: 100

Source: EPA

Source: EPA

Telephone: 202-564-2496 Last EDR Contact: 09/26/2017

Next Scheduled EDR Contact: 01/08/2018 Data Release Frequency: Annually

Next Scheduled EDR Contact: 01/08/2018
Data Release Frequency: Annually

US MINES: Mines Master Index File

Contains all mine identification numbers issued for mines active or opened since 1971. The data also includes violation information.

Date of Government Version: 01/25/2018 Date Data Arrived at EDR: 02/28/2018 Date Made Active in Reports: 05/11/2018

Number of Days to Update: 72

Source: Department of Labor, Mine Safety and Health Administration

Telephone: 303-231-5959 Last EDR Contact: 05/31/2018

Next Scheduled EDR Contact: 09/10/2018 Data Release Frequency: Semi-Annually

US MINES 2: Ferrous and Nonferrous Metal Mines Database Listing

This map layer includes ferrous (ferrous metal mines are facilities that extract ferrous metals, such as iron ore or molybdenum) and nonferrous (Nonferrous metal mines are facilities that extract nonferrous metals, such as gold, silver, copper, zinc, and lead) metal mines in the United States.

Date of Government Version: 12/05/2005 Date Data Arrived at EDR: 02/29/2008 Date Made Active in Reports: 04/18/2008

Number of Days to Update: 49

Source: USGS Telephone: 703-648-7709 Last EDR Contact: 05/30/2018

Next Scheduled EDR Contact: 09/10/2018 Data Release Frequency: Varies

US MINES 3: Active Mines & Mineral Plants Database Listing

Active Mines and Mineral Processing Plant operations for commodities monitored by the Minerals Information Team of the USGS.

Date of Government Version: 04/14/2011 Date Data Arrived at EDR: 06/08/2011 Date Made Active in Reports: 09/13/2011

Number of Days to Update: 97

Source: USGS

Telephone: 703-648-7709 Last EDR Contact: 05/30/2018

Next Scheduled EDR Contact: 09/10/2018 Data Release Frequency: Varies

ABANDONED MINES: Abandoned Mines

An inventory of land and water impacted by past mining (primarily coal mining) is maintained by OSMRE to provide information needed to implement the Surface Mining Control and Reclamation Act of 1977 (SMCRA). The inventory contains information on the location, type, and extent of AML impacts, as well as, information on the cost associated with the reclamation of those problems. The inventory is based upon field surveys by State, Tribal, and OSMRE program officials. It is dynamic to the extent that it is modified as new problems are identified and existing problems are reclaimed.

Date of Government Version: 12/20/2017 Date Data Arrived at EDR: 12/21/2017 Date Made Active in Reports: 03/23/2018

Number of Days to Update: 92

Source: Department of Interior Telephone: 202-208-2609 Last EDR Contact: 03/07/2018

Next Scheduled EDR Contact: 06/25/2018 Data Release Frequency: Quarterly

FINDS: Facility Index System/Facility Registry System

Facility Index System. FINDS contains both facility information and 'pointers' to other sources that contain more detail. EDR includes the following FINDS databases in this report: PCS (Permit Compliance System), AIRS (Aerometric Information Retrieval System), DOCKET (Enforcement Docket used to manage and track information on civil judicial enforcement cases for all environmental statutes), FURS (Federal Underground Injection Control), C-DOCKET (Criminal Docket System used to track criminal enforcement actions for all environmental statutes), FFIS (Federal Facilities Information System), STATE (State Environmental Laws and Statutes), and PADS (PCB Activity Data System).

Date of Government Version: 02/21/2018 Date Data Arrived at EDR: 02/23/2018 Date Made Active in Reports: 03/23/2018

Number of Days to Update: 28

Source: EPA Telephone: (312) 353-2000

Last EDR Contact: 02/23/2018

Next Scheduled EDR Contact: 06/18/2018 Data Release Frequency: Quarterly

DOCKET HWC: Hazardous Waste Compliance Docket Listing

A complete list of the Federal Agency Hazardous Waste Compliance Docket Facilities.

Date of Government Version: 01/04/2018 Date Data Arrived at EDR: 01/19/2018 Date Made Active in Reports: 04/13/2018

Number of Days to Update: 84

Source: Environmental Protection Agency

Telephone: 202-564-0527 Last EDR Contact: 06/01/2018

Next Scheduled EDR Contact: 09/10/2018 Data Release Frequency: Varies

UXO: Unexploded Ordnance Sites

A listing of unexploded ordnance site locations

Date of Government Version: 09/30/2016 Date Data Arrived at EDR: 10/31/2017 Date Made Active in Reports: 01/12/2018

Number of Days to Update: 73

Source: Department of Defense Telephone: 703-704-1564 Last EDR Contact: 04/13/2018

Next Scheduled EDR Contact: 07/30/2018 Data Release Frequency: Varies

ECHO: Enforcement & Compliance History Information

ECHO provides integrated compliance and enforcement information for about 800,000 regulated facilities nationwide.

Date of Government Version: 01/13/2018 Date Data Arrived at EDR: 01/19/2018 Date Made Active in Reports: 03/02/2018

Number of Days to Update: 42

Source: Environmental Protection Agency

Telephone: 202-564-2280 Last EDR Contact: 03/07/2018

Next Scheduled EDR Contact: 06/18/2018
Data Release Frequency: Quarterly

FUELS PROGRAM: EPA Fuels Program Registered Listing

This listing includes facilities that are registered under the Part 80 (Code of Federal Regulations) EPA Fuels Programs. All companies now are required to submit new and updated registrations.

Date of Government Version: 02/20/2018 Date Data Arrived at EDR: 02/21/2018 Date Made Active in Reports: 03/23/2018

Number of Days to Update: 30

Source: EPA

Telephone: 800-385-6164 Last EDR Contact: 05/23/2018

Next Scheduled EDR Contact: 09/03/2018
Data Release Frequency: Quarterly

AIRS: Air Inventory Listing

A listing of air permits and emissions information.

Date of Government Version: 12/31/2017 Date Data Arrived at EDR: 04/06/2018 Date Made Active in Reports: 05/22/2018

Number of Days to Update: 46

Source: Illinois EPA Telephone: 217-557-0314 Last EDR Contact: 03/29/2018

Next Scheduled EDR Contact: 07/16/2018 Data Release Frequency: Varies

BOL: Bureau of Land Inventory Database

Bureau of Land inventory for facility information. Data results are cross-linked with all on-line database system applications from IEPA - Bureau of Land as well as USEPA FRS database.

Date of Government Version: 03/08/2018 Date Data Arrived at EDR: 03/22/2018 Date Made Active in Reports: 05/22/2018

Number of Days to Update: 61

Source: Illinois Environmental Protection Agency

Telephone: 217-785-9407 Last EDR Contact: 05/23/2018

Next Scheduled EDR Contact: 09/10/2018 Data Release Frequency: Varies

CHICAGO ENV: Environmental Records Dataset

This dataset serves as a lookup table to determine if environmental records exist in a Chicago Department of Public Health (CDPH) environmental dataset for a given address. COMPLAINTS: A "Y" indicates that one or more records exist in the CDPH Environmental Complaints dataset. NESHAPS and DEMOLITON NOTICES: A "Y" indicates that one or more records exist in the CDPH Asbestos and Demolition Notification dataset. ENFORCEMENT: A "Y" indicates that one or more records exist in the CDPH Environmental Enforcement dataset. INSPECTIONS: A "Y" indicates that one or more records exist in the CDPH Environmental Inspections dataset. PERMITS: A "Y" indicates that one or more records exist in the CDPH Environmental Permits dataset. TANKS: A "Y" indicates that one or more records exist in the CDPH Storage Tanks dataset.

Date of Government Version: 03/07/2018 Date Data Arrived at EDR: 03/21/2018 Date Made Active in Reports: 05/22/2018

Number of Days to Update: 62

Source: Chicago Department of Public Health

Telephone: 312-745-3136 Last EDR Contact: 03/21/2018

Next Scheduled EDR Contact: 07/02/2018 Data Release Frequency: Varies

COAL ASH: Coal Ash Site Listing
A listing of coal ash site lcoations.

Date of Government Version: 10/01/2011 Date Data Arrived at EDR: 03/09/2012 Date Made Active in Reports: 04/10/2012

Number of Days to Update: 32

Source: Illinois EPA Telephone: 217-782-1654 Last EDR Contact: 05/23/2018

Next Scheduled EDR Contact: 09/10/2018 Data Release Frequency: Annually

DRYCLEANERS: Illinois Licensed Drycleaners

Any retail drycleaning facility in Illinois must apply for a license through the Illinois Drycleaner Environmental Response Trust Fund. Drycleaner Environmental Response Trust Fund of Illinois.

Date of Government Version: 02/19/2018 Date Data Arrived at EDR: 02/21/2018 Date Made Active in Reports: 03/12/2018

Number of Days to Update: 19

Source: Drycleaner Environmental Response Trust Fund of Illinois

Telephone: 800-765-4041 Last EDR Contact: 05/23/2018

Next Scheduled EDR Contact: 09/03/2018 Data Release Frequency: Varies

Financial Assurance: Financial Assurance Information Listing

Information for hazardous waste facilities. Financial assurance is intended to ensure that resources are available to pay for the cost of closure, post-closure care, and corrective measures if the owner or operator of a regulated facility is unable or unwilling to pay.

Date of Government Version: 12/14/2017 Date Data Arrived at EDR: 02/22/2018 Date Made Active in Reports: 03/12/2018

Number of Days to Update: 18

Source: Illinois Environmental Protection Agency

Telephone: 217-782-9887 Last EDR Contact: 05/16/2018

Next Scheduled EDR Contact: 09/03/2018
Data Release Frequency: No Update Planned

HWAR: Hazard Waste Annual Report

Each year, Illinois hazardous-waste generators tell the Illinois EPA the amounts and kinds of hazardous waste they produced during the previous year. Generators indicate by code the types of wastes produced and the steps they took to manage these wastes. If some or all of these wastes were sent to commercial treatment, storage, and disposal facilities (TSDFs), that information and the identity of each receiving facility also are submitted. Illinois TSDFs likewise report the types and quantities of wastes received from in-state and out-of-state generators; they also report the procedures they used to manage these wastes.

Date of Government Version: 12/31/2016 Date Data Arrived at EDR: 04/03/2018 Date Made Active in Reports: 05/22/2018

Number of Days to Update: 49

Source: Illinois EPA Telephone: 217-524-3300 Last EDR Contact: 03/28/2018

Next Scheduled EDR Contact: 07/23/2018 Data Release Frequency: Annually

IMPDMENT: Surface Impoundment Inventory

Statewide inventory of industrial, municipal, mining, oil & gas, and large agricultural impoundment. This study was conducted by the Illinois EPA to assess potential for contamination of shallow aquifers. This was a one-time study. Although many of the impoundments may no longer be present, the sites may be contaminated.

Date of Government Version: 12/31/1980 Date Data Arrived at EDR: 03/08/2002 Date Made Active in Reports: 06/03/2002

Number of Days to Update: 87

Source: Illinois Waste Management & Research Center

Telephone: 217-333-8940 Last EDR Contact: 02/20/2002 Next Scheduled EDR Contact: N/A

Data Release Frequency: No Update Planned

NPDES: A Listing of Active Permits

A listing of facilities currently active in the state. The types of permits are public, private, federal and state.

Date of Government Version: 04/16/2014 Date Data Arrived at EDR: 04/18/2014 Date Made Active in Reports: 05/20/2014

Number of Days to Update: 32

Source: Illinois EPA Telephone: 217-782-0610 Last EDR Contact: 03/29/2018

Next Scheduled EDR Contact: 07/16/2018 Data Release Frequency: Varies

PIMW: Potentially Infectious Medical Waste

Potentially Infectious Medical Waste (PIMW) is waste generated in connection with the diagnosis, treatment (i.e., provision of medical services), or immunization of human beings or animals; research pertaining to the provision of medical services; or the provision or testing of biologicals.

Date of Government Version: 03/19/2018 Date Data Arrived at EDR: 03/22/2018 Date Made Active in Reports: 05/22/2018

Number of Days to Update: 61

Source: Illinois EPA Telephone: 217-524-3289 Last EDR Contact: 03/19/2018

Next Scheduled EDR Contact: 07/02/2018 Data Release Frequency: Varies

TIER 2: Tier 2 Information Listing

A listing of facilities which store or manufacture hazardous materials and submit a chemical inventory report.

Date of Government Version: 12/31/2017 Date Data Arrived at EDR: 02/14/2018 Date Made Active in Reports: 03/12/2018

Number of Days to Update: 26

Source: Illinois Emergency Management Agency

Telephone: 217-785-9860 Last EDR Contact: 05/18/2018

Next Scheduled EDR Contact: 08/27/2018 Data Release Frequency: Annually

UIC: Underground Injection Wells

Injection wells are used for disposal of fluids by "injection" into the subsurface. The construction of injection wells range from very technical designs with twenty-four hour monitoring to simply a hole dug in the ground to control runoff. As a result of this diversity, the UIC Program divides injection wells into five different classes.

Date of Government Version: 02/21/2018 Date Data Arrived at EDR: 02/22/2018 Date Made Active in Reports: 03/12/2018

Number of Days to Update: 18

Source: Illinois EPA Telephone: 217-782-9878 Last EDR Contact: 05/16/2018

Next Scheduled EDR Contact: 09/03/2018 Data Release Frequency: Semi-Annually

EDR HIGH RISK HISTORICAL RECORDS

EDR Exclusive Records

EDR MGP: EDR Proprietary Manufactured Gas Plants

The EDR Proprietary Manufactured Gas Plant Database includes records of coal gas plants (manufactured gas plants) compiled by EDR's researchers. Manufactured gas sites were used in the United States from the 1800's to 1950's to produce a gas that could be distributed and used as fuel. These plants used whale oil, rosin, coal, or a mixture of coal, oil, and water that also produced a significant amount of waste. Many of the byproducts of the gas production, such as coal tar (oily waste containing volatile and non-volatile chemicals), sludges, oils and other compounds are potentially hazardous to human health and the environment. The byproduct from this process was frequently disposed of directly at the plant site and can remain or spread slowly, serving as a continuous source of soil and groundwater contamination.

Date of Government Version: N/A
Date Data Arrived at EDR: N/A
Date Made Active in Reports: N/A
Number of Days to Update: N/A

Source: EDR, Inc. Telephone: N/A Last EDR Contact: N/A

Next Scheduled EDR Contact: N/A

Data Release Frequency: No Update Planned

EDR Hist Auto: EDR Exclusive Historical Auto Stations

EDR has searched selected national collections of business directories and has collected listings of potential gas station/filling station/service station sites that were available to EDR researchers. EDR's review was limited to those categories of sources that might, in EDR's opinion, include gas station/filling station/service station establishments. The categories reviewed included, but were not limited to gas, gas station, gasoline station, filling station, auto, automobile repair, auto service station, service station, etc. This database falls within a category of information EDR classifies as "High Risk Historical Records", or HRHR. EDR's HRHR effort presents unique and sometimes proprietary data about past sites and operations that typically create environmental concerns, but may not show up in current government records searches.

Date of Government Version: N/A Date Data Arrived at EDR: N/A Date Made Active in Reports: N/A Number of Days to Update: N/A Source: EDR, Inc. Telephone: N/A Last EDR Contact: N/A

Next Scheduled EDR Contact: N/A Data Release Frequency: Varies

EDR Hist Cleaner: EDR Exclusive Historical Cleaners

EDR has searched selected national collections of business directories and has collected listings of potential dry cleaner sites that were available to EDR researchers. EDR's review was limited to those categories of sources that might, in EDR's opinion, include dry cleaning establishments. The categories reviewed included, but were not limited to dry cleaners, cleaners, laundry, laundromat, cleaning/laundry, wash & dry etc. This database falls within a category of information EDR classifies as "High Risk Historical Records", or HRHR. EDR's HRHR effort presents unique and sometimes proprietary data about past sites and operations that typically create environmental concerns, but may not show up in current government records searches.

Date of Government Version: N/A Date Data Arrived at EDR: N/A Date Made Active in Reports: N/A Number of Days to Update: N/A Source: EDR, Inc. Telephone: N/A Last EDR Contact: N/A

Next Scheduled EDR Contact: N/A Data Release Frequency: Varies

EDR RECOVERED GOVERNMENT ARCHIVES

Exclusive Recovered Govt. Archives

RGA HWS: Recovered Government Archive State Hazardous Waste Facilities List

The EDR Recovered Government Archive State Hazardous Waste database provides a list of SHWS incidents derived from historical databases and includes many records that no longer appear in current government lists. Compiled from Records formerly available from the Department of Natural Resources in Illinois.

Date of Government Version: N/A
Date Data Arrived at EDR: 07/01/2013
Date Made Active in Reports: 12/30/2013
Number of Days to Update: 182

Source: Department of Natural Resources Telephone: N/A Last EDR Contact: 06/01/2012 Next Scheduled EDR Contact: N/A

Data Release Frequency: Varies

RGA LF: Recovered Government Archive Solid Waste Facilities List

The EDR Recovered Government Archive Landfill database provides a list of landfills derived from historical databases and includes many records that no longer appear in current government lists. Compiled from Records formerly available from the Illinois Environmental Protection Agency in Illinois.

Date of Government Version: N/A
Date Data Arrived at EDR: 07/01/2013
Date Made Active in Reports: 01/10/2014
Number of Days to Update: 193

Telephone: N/A
Last EDR Contact: 06/01/2012
Next Scheduled EDR Contact: N/A
Data Release Frequency: Varies

Source: Illinois Environmental Protection Agency

RGA LUST: Recovered Government Archive Leaking Underground Storage Tank

The EDR Recovered Government Archive Leaking Underground Storage Tank database provides a list of LUST incidents derived from historical databases and includes many records that no longer appear in current government lists. Compiled from Records formerly available from the Illinois Environmental Protection Agency in Illinois.

Data Release Frequency: Varies

Date of Government Version: N/A
Date Data Arrived at EDR: 07/01/2013
Date Made Active in Reports: 12/30/2013
Number of Days to Update: 182

Source: Illinois Environmental Protection Agency Telephone: N/A Last EDR Contact: 06/01/2012 Next Scheduled EDR Contact: N/A

OTHER DATABASE(S)

Depending on the geographic area covered by this report, the data provided in these specialty databases may or may not be complete. For example, the existence of wetlands information data in a specific report does not mean that all wetlands in the area covered by the report are included. Moreover, the absence of any reported wetlands information does not necessarily mean that wetlands do not exist in the area covered by the report.

CT MANIFEST: Hazardous Waste Manifest Data

Facility and manifest data. Manifest is a document that lists and tracks hazardous waste from the generator through transporters to a tsd facility.

Date of Government Version: 01/03/2018 Date Data Arrived at EDR: 02/14/2018 Date Made Active in Reports: 03/22/2018

Number of Days to Update: 36

Source: Department of Energy & Environmental Protection

Telephone: 860-424-3375 Last EDR Contact: 05/18/2018

Next Scheduled EDR Contact: 08/27/2018

Data Release Frequency: No Update Planned

NJ MANIFEST: Manifest Information

Hazardous waste manifest information.

Date of Government Version: 12/31/2016 Date Data Arrived at EDR: 04/11/2017 Date Made Active in Reports: 07/27/2017

Number of Days to Update: 107

Source: Department of Environmental Protection

Telephone: N/A

Last EDR Contact: 04/23/2018

Next Scheduled EDR Contact: 07/23/2018 Data Release Frequency: Annually

NY MANIFEST: Facility and Manifest Data

Manifest is a document that lists and tracks hazardous waste from the generator through transporters to a TSD facility.

Date of Government Version: 12/31/2017 Date Data Arrived at EDR: 01/31/2018 Date Made Active in Reports: 03/09/2018

Number of Days to Update: 37

Source: Department of Environmental Conservation

Telephone: 518-402-8651 Last EDR Contact: 05/03/2018

Next Scheduled EDR Contact: 08/13/2018 Data Release Frequency: Quarterly

PA MANIFEST: Manifest Information

Hazardous waste manifest information.

Date of Government Version: 12/31/2016 Date Data Arrived at EDR: 07/25/2017 Date Made Active in Reports: 09/25/2017

Number of Days to Update: 62

Source: Department of Environmental Protection

Telephone: 717-783-8990 Last EDR Contact: 04/12/2018

Next Scheduled EDR Contact: 07/30/2018 Data Release Frequency: Annually

RI MANIFEST: Manifest information

Hazardous waste manifest information

Date of Government Version: 12/31/2017 Date Data Arrived at EDR: 02/23/2018 Date Made Active in Reports: 04/09/2018

Number of Days to Update: 45

Source: Department of Environmental Management

Telephone: 401-222-2797 Last EDR Contact: 05/21/2018

Next Scheduled EDR Contact: 09/03/2018
Data Release Frequency: Annually

WI MANIFEST: Manifest Information

Hazardous waste manifest information.

Date of Government Version: 12/31/2016 Date Data Arrived at EDR: 04/13/2017 Date Made Active in Reports: 07/14/2017

Number of Days to Update: 92

Source: Department of Natural Resources

Telephone: N/A

Last EDR Contact: 03/08/2018

Next Scheduled EDR Contact: 06/25/2018 Data Release Frequency: Annually

Oil/Gas Pipelines

Source: PennWell Corporation

Petroleum Bundle (Crude Oil, Refined Products, Petrochemicals, Gas Liquids (LPG/NGL), and Specialty Gases (Miscellaneous)) N = Natural Gas Bundle (Natural Gas, Gas Liquids (LPG/NGL), and Specialty Gases (Miscellaneous)). This map includes information copyrighted by PennWell Corporation. This information is provided on a best effort basis and PennWell Corporation does not guarantee its accuracy nor warrant its fitness for any particular purpose. Such information has been reprinted with the permission of PennWell.

Electric Power Transmission Line Data

Source: PennWell Corporation

This map includes information copyrighted by PennWell Corporation. This information is provided on a best effort basis and PennWell Corporation does not guarantee its accuracy nor warrant its fitness for any particular purpose. Such information has been reprinted with the permission of PennWell.

Sensitive Receptors: There are individuals deemed sensitive receptors due to their fragile immune systems and special sensitivity to environmental discharges. These sensitive receptors typically include the elderly, the sick, and children. While the location of all sensitive receptors cannot be determined, EDR indicates those buildings and facilities - schools, daycares, hospitals, medical centers, and nursing homes - where individuals who are sensitive receptors are likely to be located.

AHA Hospitals:

Source: American Hospital Association, Inc.

Telephone: 312-280-5991

The database includes a listing of hospitals based on the American Hospital Association's annual survey of hospitals.

Medical Centers: Provider of Services Listing

Source: Centers for Medicare & Medicaid Services

Telephone: 410-786-3000

A listing of hospitals with Medicare provider number, produced by Centers of Medicare & Medicaid Services,

a federal agency within the U.S. Department of Health and Human Services.

Nursing Homes

Source: National Institutes of Health

Telephone: 301-594-6248

Information on Medicare and Medicaid certified nursing homes in the United States.

Public Schools

Source: National Center for Education Statistics

Telephone: 202-502-7300

The National Center for Education Statistics' primary database on elementary

and secondary public education in the United States. It is a comprehensive, annual, national statistical database of all public elementary and secondary schools and school districts, which contains data that are

comparable across all states.

GOVERNMENT RECORDS SEARCHED / DATA CURRENCY TRACKING

Private Schools

Source: National Center for Education Statistics

Telephone: 202-502-7300

The National Center for Education Statistics' primary database on private school locations in the United States.

Daycare Centers: Homes & Centers Listing

Source: Department of Children & Family Services

Telephone: 312-814-4150

Flood Zone Data: This data was obtained from the Federal Emergency Management Agency (FEMA). It depicts 100-year and 500-year flood zones as defined by FEMA. It includes the National Flood Hazard Layer (NFHL) which incorporates Flood Insurance Rate Map (FIRM) data and Q3 data from FEMA in areas not covered by NFHL.

Source: FEMA

Telephone: 877-336-2627

Date of Government Version: 2003, 2015

NWI: National Wetlands Inventory. This data, available in select counties across the country, was obtained by EDR in 2002, 2005 and 2010 from the U.S. Fish and Wildlife Service.

State Wetlands Data: Wetland Inventory Source: Illinois State Geological Survey

Telephone: 217-333-4747

Current USGS 7.5 Minute Topographic Map Source: U.S. Geological Survey

STREET AND ADDRESS INFORMATION

© 2015 TomTom North America, Inc. All rights reserved. This material is proprietary and the subject of copyright protection and other intellectual property rights owned by or licensed to Tele Atlas North America, Inc. The use of this material is subject to the terms of a license agreement. You will be held liable for any unauthorized copying or disclosure of this material.

GEOCHECK®-PHYSICAL SETTING SOURCE ADDENDUM

TARGET PROPERTY ADDRESS

HAMILTON ROAD EXT.- ESR ADDENDUM AREA HAMILTON ROAD BLOOMINGTON, IL 61704

TARGET PROPERTY COORDINATES

Latitude (North): 40.451346 - 40° 27' 4.85" Longitude (West): 88.981176 - 88° 58' 52.23"

Universal Tranverse Mercator: Zone 16 UTM X (Meters): 331996.3 UTM Y (Meters): 4479528.0

Elevation: 862 ft. above sea level

USGS TOPOGRAPHIC MAP

Target Property Map: 5681388 BLOOMINGTON EAST, IL

Version Date: 2012

West Map: 5675862 BLOOMINGTON WEST, IL

Version Date: 2012

EDR's GeoCheck Physical Setting Source Addendum is provided to assist the environmental professional in forming an opinion about the impact of potential contaminant migration.

Assessment of the impact of contaminant migration generally has two principal investigative components:

- 1. Groundwater flow direction, and
- 2. Groundwater flow velocity.

Groundwater flow direction may be impacted by surface topography, hydrology, hydrogeology, characteristics of the soil, and nearby wells. Groundwater flow velocity is generally impacted by the nature of the geologic strata.

GROUNDWATER FLOW DIRECTION INFORMATION

Groundwater flow direction for a particular site is best determined by a qualified environmental professional using site-specific well data. If such data is not reasonably ascertainable, it may be necessary to rely on other sources of information, such as surface topographic information, hydrologic information, hydrogeologic data collected on nearby properties, and regional groundwater flow information (from deep aquifers).

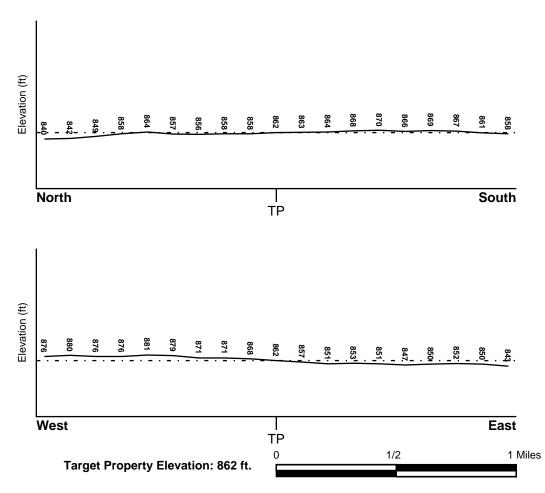
TOPOGRAPHIC INFORMATION

Surface topography may be indicative of the direction of surficial groundwater flow. This information can be used to assist the environmental professional in forming an opinion about the impact of nearby contaminated properties or, should contamination exist on the target property, what downgradient sites might be impacted.

TARGET PROPERTY TOPOGRAPHY

General Topographic Gradient: General ENE

SURROUNDING TOPOGRAPHY: ELEVATION PROFILES



Source: Topography has been determined from the USGS 7.5' Digital Elevation Model and should be evaluated on a relative (not an absolute) basis. Relative elevation information between sites of close proximity should be field verified.

HYDROLOGIC INFORMATION

Surface water can act as a hydrologic barrier to groundwater flow. Such hydrologic information can be used to assist the environmental professional in forming an opinion about the impact of nearby contaminated properties or, should contamination exist on the target property, what downgradient sites might be impacted.

Refer to the Physical Setting Source Map following this summary for hydrologic information (major waterways and bodies of water).

FEMA FLOOD ZONE

Flood Plain Panel at Target Property FEMA Source Type

17113C0503E FEMA FIRM Flood data

Additional Panels in search area: FEMA Source Type

17113C0504EFEMA FIRM Flood data17113C0484EFEMA FIRM Flood data17113C0515EFEMA FIRM Flood data

NATIONAL WETLAND INVENTORY

NWI Quad at Target Property Data Coverage

BLOOMINGTON EAST YES - refer to the Overview Map and Detail Map

HYDROGEOLOGIC INFORMATION

Hydrogeologic information obtained by installation of wells on a specific site can often be an indicator of groundwater flow direction in the immediate area. Such hydrogeologic information can be used to assist the environmental professional in forming an opinion about the impact of nearby contaminated properties or, should contamination exist on the target property, what downgradient sites might be impacted.

Site-Specific Hydrogeological Data*:

Search Radius: 1.25 miles Status: Not found

AQUIFLOW®

Search Radius: 1.000 Mile.

EDR has developed the AQUIFLOW Information System to provide data on the general direction of groundwater flow at specific points. EDR has reviewed reports submitted by environmental professionals to regulatory authorities at select sites and has extracted the date of the report, groundwater flow direction as determined hydrogeologically, and the depth to water table.

LOCATION GENERAL DIRECTION

MAP ID FROM TP GROUNDWATER FLOW

Not Reported

GROUNDWATER FLOW VELOCITY INFORMATION

Groundwater flow velocity information for a particular site is best determined by a qualified environmental professional using site specific geologic and soil strata data. If such data are not reasonably ascertainable, it may be necessary to rely on other sources of information, including geologic age identification, rock stratigraphic unit and soil characteristics data collected on nearby properties and regional soil information. In general, contaminant plumes move more quickly through sandy-gravelly types of soils than silty-clayey types of soils.

GEOLOGIC INFORMATION IN GENERAL AREA OF TARGET PROPERTY

Geologic information can be used by the environmental professional in forming an opinion about the relative speed at which contaminant migration may be occurring.

ROCK STRATIGRAPHIC UNIT

GEOLOGIC AGE IDENTIFICATION

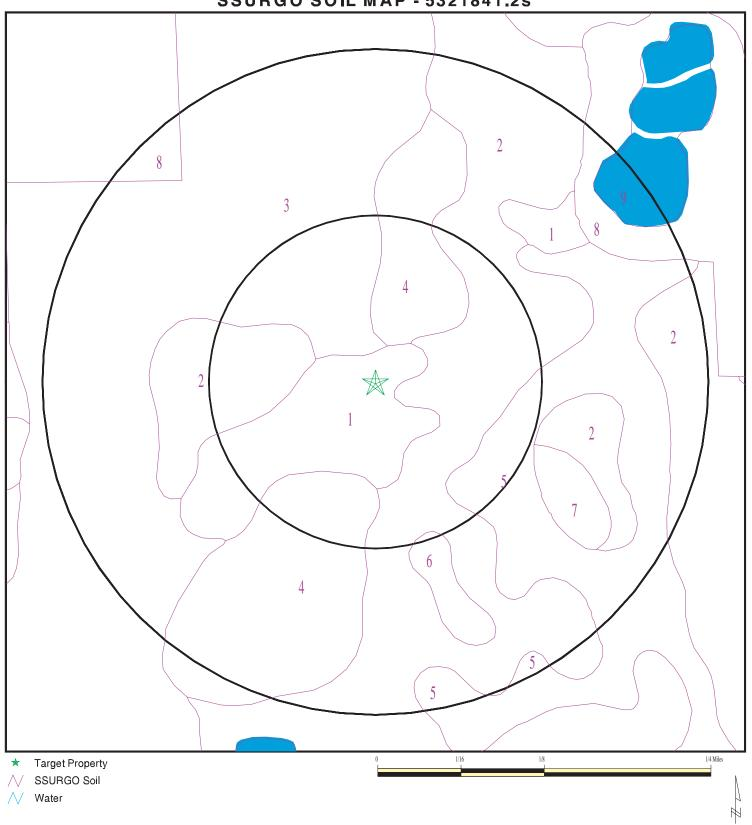
Era: Paleozoic Category: Stratifed Sequence

System: Pennsylvanian
Series: Missourian Series

Code: PP3 (decoded above as Era, System & Series)

Geologic Age and Rock Stratigraphic Unit Source: P.G. Schruben, R.E. Arndt and W.J. Bawiec, Geology of the Conterminous U.S. at 1:2,500,000 Scale - a digital representation of the 1974 P.B. King and H.M. Beikman Map, USGS Digital Data Series DDS - 11 (1994).

SSURGO SOIL MAP - 5321841.2s



SITE NAME: Hamilton Road Ext.- ESR Addendum Area ADDRESS: Hamilton Road

Bloomington IL 61704 LAT/LONG: 40.451346 / 88.981176 CLIENT: Hanson Professional Services, Inc.
CONTACT: April H. Becker
INQUIRY#: 5321841.2s
DATE: June 05, 2018 1:29 pm

DOMINANT SOIL COMPOSITION IN GENERAL AREA OF TARGET PROPERTY

The U.S. Department of Agriculture's (USDA) Soil Conservation Service (SCS) leads the National Cooperative Soil Survey (NCSS) and is responsible for collecting, storing, maintaining and distributing soil survey information for privately owned lands in the United States. A soil map in a soil survey is a representation of soil patterns in a landscape. The following information is based on Soil Conservation Service SSURGO data.

Soil Map ID: 1

Soil Component Name: Catlin

Soil Surface Texture: silty clay loam

Hydrologic Group: Class B - Moderate infiltration rates. Deep and moderately deep,

moderately well and well drained soils with moderately coarse

textures.

Soil Drainage Class: Moderately well drained

Hydric Status: Partially hydric

Corrosion Potential - Uncoated Steel: High

Depth to Bedrock Min: > 0 inches

Depth to Watertable Min: > 46 inches

	Soil Layer Information								
	Воц	ındary		Classi	fication	Saturated hydraulic conductivity micro m/sec			
Layer	Upper	Lower	Soil Texture Class	AASHTO Group	Unified Soil				
1	7 inches	33 inches	silty clay loam	Silt-Clay Materials (more than 35 pct. passing No. 200), Clayey Soils.	FINE-GRAINED SOILS, Silts and Clays (liquid limit less than 50%), Lean Clay	Max: 14.11 Min: 4.23	Max: 7.3 Min: 6.1		
2	0 inches	7 inches	silt loam	Silt-Clay Materials (more than 35 pct. passing No. 200), Clayey Soils.	FINE-GRAINED SOILS, Silts and Clays (liquid limit less than 50%), Lean Clay	Max: 14.11 Min: 4.23	Max: 7.3 Min: 6.1		
3	42 inches	59 inches	loam	Silt-Clay Materials (more than 35 pct. passing No. 200), Silty Soils.	FINE-GRAINED SOILS, Silts and Clays (liquid limit less than 50%), Lean Clay	Max: 4.23 Min: 1.41	Max: 8.4 Min: 7.4		

	Soil Layer Information								
	Bou	ndary		Classification		Saturated hydraulic			
Layer	Upper	Lower	Soil Texture Class	AASHTO Group	Unified Soil	conductivity micro m/sec (pH)			
4	33 inches	42 inches	silt loam	Silt-Clay Materials (more than 35 pct. passing No. 200), Clayey Soils.	FINE-GRAINED SOILS, Silts and Clays (liquid limit less than 50%), Lean Clay	Max: 14.11 Min: 4.23	Max: 7.3 Min: 6.1		

Soil Map ID: 2

Soil Component Name: Ipava

Soil Surface Texture: silt loam

Hydrologic Group: Class B - Moderate infiltration rates. Deep and moderately deep,

moderately well and well drained soils with moderately coarse

textures.

Soil Drainage Class: Somewhat poorly drained

Hydric Status: Partially hydric

Corrosion Potential - Uncoated Steel: High

Depth to Bedrock Min: > 0 inches

Depth to Watertable Min: > 46 inches

	Soil Layer Information								
	Bou	ındary		Classi	fication	Saturated hydraulic			
Layer	Upper	Lower	Soil Texture Class	AASHTO Group	Unified Soil	conductivity micro m/sec			
1	0 inches	9 inches	silt loam	Silt-Clay Materials (more than 35 pct. passing No. 200), Silty Soils.	FINE-GRAINED SOILS, Silts and Clays (liquid limit less than 50%), Lean Clay	Max: 14.11 Min: 4.23	Max: 7.3 Min: 5.6		
2	18 inches	31 inches	silty clay loam	Silt-Clay Materials (more than 35 pct. passing No. 200), Clayey Soils.	FINE-GRAINED SOILS, Silts and Clays (liquid limit 50% or more), Fat Clay.	Max: 4.23 Min: 1.41	Max: 7.3 Min: 5.6		

	Soil Layer Information								
	Bou	ındary	Soil Texture Class	Classi	fication	Saturated hydraulic	Soil Reaction (pH)		
Layer	Upper	Lower		AASHTO Group	Unified Soil	conductivity micro m/sec			
3	50 inches	59 inches	silt loam	Silt-Clay Materials (more than 35 pct. passing No. 200), Clayey Soils.	FINE-GRAINED SOILS, Silts and Clays (liquid limit less than 50%), Lean Clay	Max: 14.11 Min: 4.23	Max: 8.4 Min: 7.4		
4	9 inches	18 inches	silty clay loam	Silt-Clay Materials (more than 35 pct. passing No. 200), Clayey Soils.	FINE-GRAINED SOILS, Silts and Clays (liquid limit less than 50%), Lean Clay	Max: 14.11 Min: 4.23	Max: 7.3 Min: 5.6		
5	31 inches	50 inches	silty clay loam	Silt-Clay Materials (more than 35 pct. passing No. 200), Clayey Soils.	FINE-GRAINED SOILS, Silts and Clays (liquid limit less than 50%), Lean Clay	Max: 14.11 Min: 4.23	Max: 7.8 Min: 6.6		

Soil Map ID: 3

Soil Component Name: Catlin

Soil Surface Texture: silt loam

Class B - Moderate infiltration rates. Deep and moderately deep, moderately well and well drained soils with moderately coarse Hydrologic Group:

textures.

Soil Drainage Class: Moderately well drained

Hydric Status: Partially hydric

Corrosion Potential - Uncoated Steel: High

Depth to Bedrock Min: > 0 inches

Depth to Watertable Min: > 66 inches

	Soil Layer Information									
	Bou	ındary	Soil Texture Class	Classification		Saturated hydraulic				
Layer	Upper	Lower		AASHTO Group	Unified Soil	conductivity micro m/sec	Soil Reaction (pH)			
1	0 inches	11 inches	silt loam	Silt-Clay Materials (more than 35 pct. passing No. 200), Clayey Soils.	FINE-GRAINED SOILS, Silts and Clays (liquid limit less than 50%), Lean Clay	Max: 14.11 Min: 4.23	Max: 7.3 Min: 6.1			
2	11 inches	16 inches	silty clay loam	Silt-Clay Materials (more than 35 pct. passing No. 200), Clayey Soils.	FINE-GRAINED SOILS, Silts and Clays (liquid limit less than 50%), Lean Clay	Max: 14.11 Min: 4.23	Max: 7.3 Min: 6.1			
3	16 inches	40 inches	silty clay loam	Silt-Clay Materials (more than 35 pct. passing No. 200), Clayey Soils.	FINE-GRAINED SOILS, Silts and Clays (liquid limit less than 50%), Lean Clay	Max: 14.11 Min: 4.23	Max: 7.3 Min: 6.1			
4	40 inches	44 inches	clay loam	Silt-Clay Materials (more than 35 pct. passing No. 200), Clayey Soils.	FINE-GRAINED SOILS, Silts and Clays (liquid limit less than 50%), Lean Clay	Max: 14.11 Min: 4.23	Max: 8.4 Min: 7.4			
5	44 inches	59 inches	loam	Silt-Clay Materials (more than 35 pct. passing No. 200), Silty Soils.	FINE-GRAINED SOILS, Silts and Clays (liquid limit less than 50%), Lean Clay	Max: 4.23 Min: 1.41	Max: 8.4 Min: 7.4			

Soil Map ID: 4

Soil Component Name: Ipava
Soil Surface Texture: silt loam

Hydrologic Group: Class C/D - Drained/undrained hydrology class of soils that can be

drained and classified.

Soil Drainage Class: Somewhat poorly drained

Hydric Status: Partially hydric

Corrosion Potential - Uncoated Steel: High

Depth to Bedrock Min: > 0 inches

Depth to Watertable Min: > 15 inches

	Soil Layer Information									
	Bou	ındary	Soil Texture Class	Classi	fication	Saturated hydraulic	Soil Reaction (pH)			
Layer	Upper	Lower		AASHTO Group	Unified Soil	conductivity micro m/sec				
1	0 inches	9 inches	silt loam	Silt-Clay Materials (more than 35 pct. passing No. 200), Silty Soils.	FINE-GRAINED SOILS, Silts and Clays (liquid limit less than 50%), Lean Clay	Max: 14.11 Min: 4.23	Max: 7.3 Min: 5.6			
2	9 inches	18 inches	silty clay loam	Silt-Clay Materials (more than 35 pct. passing No. 200), Clayey Soils.	FINE-GRAINED SOILS, Silts and Clays (liquid limit less than 50%), Lean Clay	Max: 14.11 Min: 4.23	Max: 7.3 Min: 5.6			
3	18 inches	31 inches	silty clay loam, silty clay	Silt-Clay Materials (more than 35 pct. passing No. 200), Clayey Soils.	FINE-GRAINED SOILS, Silts and Clays (liquid limit 50% or more), Fat Clay.	Max: 4.23 Min: 1.41	Max: 6.5 Min: 5.6			
4	31 inches	50 inches	silty clay loam	Silt-Clay Materials (more than 35 pct. passing No. 200), Clayey Soils.	FINE-GRAINED SOILS, Silts and Clays (liquid limit less than 50%), Lean Clay	Max: 14.11 Min: 4.23	Max: 7.8 Min: 6.6			
5	50 inches	59 inches	silt loam	Silt-Clay Materials (more than 35 pct. passing No. 200), Clayey Soils.	FINE-GRAINED SOILS, Silts and Clays (liquid limit less than 50%), Lean Clay	Max: 14.11 Min: 4.23	Max: 8.4 Min: 7.4			

Soil Map ID: 5

Soil Component Name: Sable

Soil Surface Texture: silt loam

Hydrologic Group: Class B/D - Drained/undrained hydrology class of soils that can be

drained and are classified.

Soil Drainage Class: Poorly drained

Hydric Status: All hydric

Corrosion Potential - Uncoated Steel: High

Depth to Bedrock Min: > 0 inches

Depth to Watertable Min: > 15 inches

	Soil Layer Information								
	Bou	ındary		Classi	fication	Saturated hydraulic			
Layer	Upper	Lower	Soil Texture Class	AASHTO Group	Unified Soil	conductivity micro m/sec			
1	46 inches	59 inches	silt loam	Silt-Clay Materials (more than 35 pct. passing No. 200), Clayey Soils.	FINE-GRAINED SOILS, Silts and Clays (liquid limit less than 50%), Lean Clay	Max: 14.11 Min: 4.23	Max: 8.4 Min: 7.4		
2	0 inches	22 inches	silty clay loam	Silt-Clay Materials (more than 35 pct. passing No. 200), Clayey Soils.	FINE-GRAINED SOILS, Silts and Clays (liquid limit less than 50%), Lean Clay	Max: 14.11 Min: 4.23	Max: 6.5 Min: 5.6		
3	22 inches	38 inches	silty clay loam	Silt-Clay Materials (more than 35 pct. passing No. 200), Clayey Soils.	FINE-GRAINED SOILS, Silts and Clays (liquid limit less than 50%), Lean Clay	Max: 14.11 Min: 4.23	Max: 7.3 Min: 6.1		
4	38 inches	46 inches	silt loam	Silt-Clay Materials (more than 35 pct. passing No. 200), Clayey Soils.	FINE-GRAINED SOILS, Silts and Clays (liquid limit less than 50%), Lean Clay	Max: 14.11 Min: 4.23	Max: 7.8 Min: 6.6		

Soil Map ID: 6

Soil Component Name: Catlin

Soil Surface Texture: silt loam

Hydrologic Group: Class B - Moderate infiltration rates. Deep and moderately deep,

moderately well and well drained soils with moderately coarse

textures.

Soil Drainage Class: Moderately well drained

Hydric Status: Partially hydric

Corrosion Potential - Uncoated Steel: High

Depth to Bedrock Min: > 0 inches

Depth to Watertable Min: > 66 inches

	Soil Layer Information									
	Bou	ındary		Classification		Saturated hydraulic				
Layer	Upper	Lower	Soil Texture Class	AASHTO Group	Unified Soil	conductivity micro m/sec				
1	0 inches	11 inches	silt loam	Silt-Clay Materials (more than 35 pct. passing No. 200), Silty Soils.	FINE-GRAINED SOILS, Silts and Clays (liquid limit less than 50%), Lean Clay	Max: 14.11 Min: 4.23	Max: 7.3 Min: 6.1			
2	11 inches	16 inches	silty clay loam	Silt-Clay Materials (more than 35 pct. passing No. 200), Clayey Soils.	FINE-GRAINED SOILS, Silts and Clays (liquid limit less than 50%), Lean Clay	Max: 14.11 Min: 4.23	Max: 7.3 Min: 6.1			
3	40 inches	44 inches	clay loam	Silt-Clay Materials (more than 35 pct. passing No. 200), Clayey Soils.	FINE-GRAINED SOILS, Silts and Clays (liquid limit less than 50%), Lean Clay	Max: 14.11 Min: 4.23	Max: 8.4 Min: 7.4			
4	44 inches	59 inches	loam	Silt-Clay Materials (more than 35 pct. passing No. 200), Silty Soils.	FINE-GRAINED SOILS, Silts and Clays (liquid limit less than 50%), Lean Clay	Max: 4.23 Min: 1.41	Max: 8.4 Min: 7.4			
5	16 inches	40 inches	silty clay loam	Silt-Clay Materials (more than 35 pct. passing No. 200), Clayey Soils.	FINE-GRAINED SOILS, Silts and Clays (liquid limit less than 50%), Lean Clay	Max: 14.11 Min: 4.23	Max: 7.3 Min: 6.1			

Soil Map ID: 7

Soil Component Name: Osco

Soil Surface Texture: silt loam

Hydrologic Group: Class B - Moderate infiltration rates. Deep and moderately deep,

moderately well and well drained soils with moderately coarse

textures.

Soil Drainage Class: Well drained

Hydric Status: Partially hydric

Corrosion Potential - Uncoated Steel: Moderate

Depth to Bedrock Min: > 0 inches

Depth to Watertable Min: > 122 inches

	Soil Layer Information								
	Bou	ındary		Classi	fication	Saturated hydraulic			
Layer	Upper	Lower	Soil Texture Class	AASHTO Group	Unified Soil	conductivity micro m/sec			
1	0 inches	12 inches	silt loam	Silt-Clay Materials (more than 35 pct. passing No. 200), Silty Soils.	FINE-GRAINED SOILS, Silts and Clays (liquid limit less than 50%), Lean Clay	Max: 14.11 Min: 4.23	Max: 7.3 Min: 5.1		
2	12 inches	38 inches	silty clay loam	Silt-Clay Materials (more than 35 pct. passing No. 200), Clayey Soils.	FINE-GRAINED SOILS, Silts and Clays (liquid limit less than 50%), Lean Clay	Max: 14.11 Min: 4.23	Max: 6 Min: 5.1		
3	44 inches	59 inches	silt loam	Silt-Clay Materials (more than 35 pct. passing No. 200), Clayey Soils.	FINE-GRAINED SOILS, Silts and Clays (liquid limit less than 50%), Lean Clay	Max: 14.11 Min: 4.23	Max: 7.8 Min: 6.6		
4	38 inches	44 inches	silt loam	Silt-Clay Materials (more than 35 pct. passing No. 200), Clayey Soils.	FINE-GRAINED SOILS, Silts and Clays (liquid limit less than 50%), Lean Clay	Max: 14.11 Min: 4.23	Max: 6.5 Min: 5.1		

Soil Map ID: 8

Soil Component Name: Orthents, loamy

Soil Surface Texture: clay loam

Hydrologic Group: Class C - Slow infiltration rates. Soils with layers impeding downward

movement of water, or soils with moderately fine or fine textures.

Soil Drainage Class: Moderately well drained

Hydric Status: Not hydric

Corrosion Potential - Uncoated Steel: High

Depth to Bedrock Min: > 0 inches

Depth to Watertable Min: > 130 inches

	Soil Layer Information								
	Воц	ındary	Soil Texture Class	Classi	fication	Saturated hydraulic conductivity micro m/sec	Soil Reaction (pH)		
Layer	Upper	Lower		AASHTO Group	Unified Soil				
1	0 inches	9 inches	clay loam	Silt-Clay Materials (more than 35 pct. passing No. 200), Clayey Soils.	FINE-GRAINED SOILS, Silts and Clays (liquid limit less than 50%), Lean Clay	Max: 4.23 Min: 1.41	Max: 7.3 Min: 5.6		
2	9 inches	59 inches		Silt-Clay Materials (more than 35 pct. passing No. 200), Clayey Soils.	FINE-GRAINED SOILS, Silts and Clays (liquid limit less than 50%), Lean Clay	Max: 14.11 Min: 0.42	Max: 7.8 Min: 5.6		

Soil Map ID: 9

Soil Component Name: Water

Soil Surface Texture: clay loam

Hydrologic Group: Class C - Slow infiltration rates. Soils with layers impeding downward

movement of water, or soils with moderately fine or fine textures.

Soil Drainage Class: Hydric Status: Unknown

Corrosion Potential - Uncoated Steel: Not Reported

Depth to Bedrock Min: > 0 inches

Depth to Watertable Min: > 0 inches

No Layer Information available.

LOCAL / REGIONAL WATER AGENCY RECORDS

EDR Local/Regional Water Agency records provide water well information to assist the environmental professional in assessing sources that may impact ground water flow direction, and in forming an opinion about the impact of contaminant migration on nearby drinking water wells.

WELL SEARCH DISTANCE INFORMATION

DATABASE SEARCH DISTANCE (miles)

Federal USGS 1.000

Federal FRDS PWS Nearest PWS within 0.001 miles

State Database 1.000

FEDERAL USGS WELL INFORMATION

MAP ID WELL ID LOCATION FROM TP

No Wells Found

FEDERAL FRDS PUBLIC WATER SUPPLY SYSTEM INFORMATION

MAP ID WELL ID LOCATION FROM TP

No PWS System Found

Note: PWS System location is not always the same as well location.

STATE DATABASE WELL INFORMATION

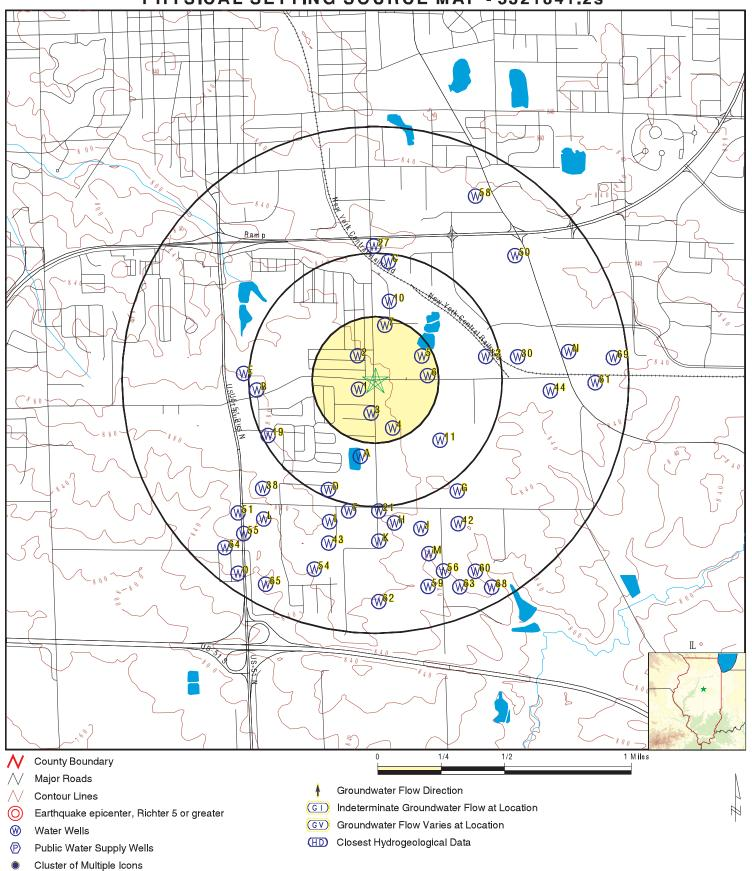
MAP ID	WELL ID	LOCATION FROM TP
1	ĪLSG20000110469	0 - 1/8 Mile WSW
2	ILSG20000110563	0 - 1/8 Mile NW
3	ILSG20000110380	1/8 - 1/4 Mile South
4	ILSG20000110344	1/8 - 1/4 Mile SSE
5	ILSG20000110560	1/8 - 1/4 Mile ENE
6	ILSG20000110507	1/8 - 1/4 Mile East
7	ILSG20000110633	1/8 - 1/4 Mile North
A8	ILSG20000110271	1/4 - 1/2 Mile South
A9	ILSG20000110272	1/4 - 1/2 Mile South
10	ILSG20000110674	1/4 - 1/2 Mile North
11	ILSG20000110305	1/4 - 1/2 Mile SE
12	ILSG20000110558	1/4 - 1/2 Mile ENE
B13	ILSG20000110458	1/4 - 1/2 Mile West
C14	ILSG20000110833	1/4 - 1/2 Mile North
C15	ILSG20000110834	1/4 - 1/2 Mile North
C16	ILSG20000110835	1/4 - 1/2 Mile North
D17	ILSG20000110183	1/4 - 1/2 Mile SSW
D18	ILSG20000110184	1/4 - 1/2 Mile SSW
19	P87889	1/4 - 1/2 Mile WSW
B20	P87888	1/4 - 1/2 Mile West
21	P87928	1/2 - 1 Mile South
E22	ILSG20000110515	1/2 - 1 Mile West
E23	ILSG20000110516	1/2 - 1 Mile West
E24	ILSG20000110517	1/2 - 1 Mile West
F25	P87929	1/2 - 1 Mile SSW

GEOCHECK[®] - PHYSICAL SETTING SOURCE SUMMARY

STATE DATABASE WELL INFORMATION

		LOCATION
MAP ID	WELL ID	FROM TP
F26	P87930	1/2 - 1 Mile SSW
27	ILSG20000110892	1/2 - 1 Mile North
G28	ILSG20000110179	1/2 - 1 Mile SE
G29	ILSG20000110178	1/2 - 1 Mile SE
30	ILSG20000110557	1/2 - 1 Mile East
H31	ILSG20000110077	1/2 - 1 Mile South
H32	ILSG20000110078	1/2 - 1 Mile South
l33	ILSG20000110086	1/2 - 1 Mile SSW
134	ILSG20000110081	1/2 - 1 Mile SSW
135	ILSG20000110079	1/2 - 1 Mile SSW
136	ILSG20000110080	1/2 - 1 Mile SSW
J37	ILSG20000110074	1/2 - 1 Mile SSE
38	ILSG20000110187	1/2 - 1 Mile SW
J39	P87887	1/2 - 1 Mile SSE
K40	P87927	1/2 - 1 Mile South
K41	P87926	1/2 - 1 Mile South
42	ILSG20000110070	1/2 - 1 Mile South
43	P87908	1/2 - 1 Mile SSE
43 44		1/2 - 1 Mile 53vv
	ILSG20000110455	.,
L45	ILSG20000110105	1/2 - 1 Mile SW
L46	ILSG20000110087	1/2 - 1 Mile SW
M47	ILSG20000109982	1/2 - 1 Mile SSE
M48	ILSG20000109969	1/2 - 1 Mile SSE
M49	ILSG20000109970	1/2 - 1 Mile SSE
50	ILSG20000110859	1/2 - 1 Mile NE
51	P87915	1/2 - 1 Mile SW
N52	P87886	1/2 - 1 Mile East
N53	P87885	1/2 - 1 Mile East
54	ILSG20000109922	1/2 - 1 Mile SSW
55	ILSG20000110046	1/2 - 1 Mile SW
56	ILSG20000109916	1/2 - 1 Mile SSE
N57	ILSG20000110579	1/2 - 1 Mile East
58	ILSG20000111011	1/2 - 1 Mile NNE
59	ILSG20000109875	1/2 - 1 Mile SSE
60	ILSG20000109913	1/2 - 1 Mile SSE
61	P87884	1/2 - 1 Mile East
62	P87925	1/2 - 1 Mile East
63	ILSG20000109874	1/2 - 1 Mile South
64	ILSG20000109874	1/2 - 1 Mile SSE
65	ILSG20000109997 ILSG20000109881	1/2 - 1 Mile SW
O66	P87913	1/2 - 1 Mile SW
O67	P87914	1/2 - 1 Mile SW
68	ILSG20000109870	1/2 - 1 Mile SSE
69	ILSG20000110555	1/2 - 1 Mile East

PHYSICAL SETTING SOURCE MAP - 5321841.2s



SITE NAME: Hamilton Road Ext. - ESR Addendum Area

ADDRESS: Hamilton Road

Bloomington IL 61704 LAT/LONG: 40.451346 / 88.981176 CLIENT: Hanson Professional Services, Inc. CONTACT: April H. Becker

INQUIRY#: 5321841.2s

DATE: June 05, 2018 1:29 pm

Map ID Direction Distance Elevation

1 WSW IL WELLS ILSG20000110469

0 - 1/8 Mile Higher

Pt api number: 121132348700 Pt status: WATER

Pt longitude: -88.982439
Pt latitude: 40.450811
Api number: 121132348700
Longitude: -88.982439
Latitude: 40.450811
Section: 16

 Section:
 16
 Twp:
 23

 Tdir:
 N
 Rng:
 2

Rdir: E Farm name: Bloomington Meats Farm num: 2 Company name: Layten, James

Water Well 0 Status: Elevation: Not Reported Total depth: 187 Elevref: sand & gravel Wformation: Wfmfrom: 171 Wfmto: 184 Pumpgpm: 0

2

NW 0 - 1/8 Mile Lower

Pt api number: 121130081000 Pt status: WATER

Pt longitude: -88.982507
Pt latitude: 40.452729
Api number: 121130081000
Longitude: -88.982507
Latitude: 40.452729

 Section:
 16
 Twp:
 23

 Tdir:
 N
 Rng:
 2

 Pdir:
 F
 Form name:
 Schull

Rdir:EFarm name:Schulz, BobFarm num:1Company name:LaytenStatus:Water WellElevation:0Elevref:Not ReportedTotal depth:185

 Wformation:
 gravel
 Wfmfrom:
 181

 Wfmto:
 185
 Pumpgpm:
 15

3 South IL WELLS ILSG20000110380 1/8 - 1/4 Mile

Higher

Pt api number: 121132428200 Pt status: WATER

Pt longitude: -88.9815
Pt latitude: 40.449444
Api number: 121132428200
Longitude: -88.9815
Latitude: 40.449444

 Section:
 16
 Twp:
 23

 Tdir:
 N
 Rng:
 2

Rdir: E Farm name: McAtee, Sharon Farm num: 2 Company name: Layten, James

Database

IL WELLS

EDR ID Number

ILSG20000110563

Status: Water Well 0 Elevation: Elevref: Not Reported Total depth: 186 Wformation: medium sand Wfmfrom: 180 Wfmto: 184 Pumpgpm: 5

4 SSE IL WELLS ILSG20000110344

1/8 - 1/4 Mile Lower

Pt api number: 121132418300 Pt status: WATER

Pt longitude: -88.979884
Pt latitude: 40.448595
Api number: 121132418300
Longitude: -88.979884
Latitude: 40.448595

 Section:
 15
 Twp:
 23

 Tdir:
 N
 Rng:
 2

Rdir: E Farm name: Carnell, Sheryl Farm num: 1 Company name: Layten, James

 Status:
 Water Well
 Elevation:
 0

 Elevref:
 Not Reported
 Total depth:
 261

 Wformation:
 med sand/sand & gvl
 Wfmfrom:
 249

 Wfmto:
 261
 Pumpgpm:
 24

5 ENE IL WELLS ILSG20000110560

1/8 - 1/4 Mile Lower

Pt api number: 121132325900 Pt status: WATER

Pt longitude: -88.9777
Pt latitude: 40.452716
Api number: 121132325900
Longitude: -88.9777
Latitude: 40.452716
Section: 15

 Section:
 15
 Twp:
 23

 Tdir:
 N
 Rng:
 2

Rdir: E Farm name: Midwest Paper Stock #1

Farm num: Not Reported Company name: Layten, James

Water Well Status: Elevation: 0 Elevref: Not Reported 163 Total depth: Wformation: sand & gravel Wfmfrom: 157 Wfmto: 163 Pumpgpm: 10

6 East IL WELLS ILSG20000110507

1/8 - 1/4 Mile Lower

Pt api number: 121132227700 Pt status: WTST

Pt longitude: -88.977268
Pt latitude: 40.451591
Api number: 121132227700
Longitude: -88.977268
Latitude: 40.451591

 Section:
 15
 Twp:
 23

 Tdir:
 N
 Rng:
 2

Rdir: E Farm name: McLean Co. Farm Service

Farm num: 1-61 Company name: Hayes, Charles M.

Status:Water Well Test HoleElevation:0Elevref:Not ReportedTotal depth:295Wformation:Not ReportedWfmfrom:0Wfmto:0Pumpgpm:0

7 North IL WELLS ILSG20000110633 1/8 - 1/4 Mile

Lower

Pt api number: 121132467800 Pt status: WATER

Pt longitude: -88.980472
Pt latitude: 40.454472
Api number: 121132467800
Longitude: -88.980472
Latitude: 40.454472

 Section:
 15
 Twp:
 23

 Tdir:
 N
 Rng:
 2

Rdir: E Farm name: Bill Smith Auto Parts Farm num: 1 Company name: Layten, James

Status:Water WellElevation:0Elevref:Not ReportedTotal depth:180Wformation:gravelWfmfrom:146Wfmto:164Pumpgpm:15

A8 South IL WELLS ILSG20000110271

South 1/4 - 1/2 Mile Higher

Pt api number: 121132392900 Pt status: WATER

Pt longitude: -88.982305
Pt latitude: 40.446972
Api number: 121132392900
Longitude: -88.982305
Latitude: 40.446972

 Section:
 16
 Twp:
 23

 Tdir:
 N
 Rng:
 2

Rdir:EFarm name:Peden, DougFarm num:1Company name:Layten, James

Water Well Status: Elevation: 0 Elevref: Not Reported 235 Total depth: Wformation: sand & gravel Wfmfrom: 161 Wfmto: 169 Pumpgpm: 8

A9
South
IL WELLS
ILSG20000110272
1/4 - 1/2 Mile

Higher

Pt api number: 121132410100 Pt status: WATER

Pt longitude: -88.982305
Pt latitude: 40.446972
Api number: 121132410100
Longitude: -88.982305
Latitude: 40.446972

 Section:
 16
 Twp:
 23

 Tdir:
 N
 Rng:
 2

Rdir: E Farm name: Hendricks, Bill Farm num: 2 Company name: Layten, James

Status: Water Well 0 Elevation: Elevref: Not Reported Total depth: 180 Wformation: gravel Wfmfrom: 161 168 Wfmto: Pumpgpm: 9

North 1/4 - 1/2 Mile **IL WELLS** ILSG20000110674

Lower

Pt api number: 121132438000 Pt status: WATER

Pt longitude: -88.980127 Pt latitude: 40.455839 Api number: 121132438000 Longitude: -88.980127 Latitude: 40.455839

Section: 23 15 Twp: Tdir: Ν Rng:

Bradford Supply Rdir: Ε Farm name: Farm num: Not Reported Company name: David M. Smith

Status: Water Well Elevation: 0 Not Reported Elevref: Total depth: 175 Wformation: 152 sand gravel Wfmfrom: Wfmto: 162 Pumpgpm: 10

IL WELLS ILSG20000110305

SE 1/4 - 1/2 Mile Lower

> 121130011700 WATER Pt api number: Pt status:

Pt longitude: -88.976335 Pt latitude: 40.447892 Api number: 121130011700 Longitude: -88.976335 Latitude: 40.447892

Section: 15 Twp: 23 Tdir: Ν Rng:

Rdir: Ε Farm name: Ballinger, L. D. Woollen Earl D Farm num: Not Reported Company name:

Water Well Status: Elevation: 0 Elevref: Not Reported 150 Total depth: Wformation: sand & gravel Wfmfrom: 148 Wfmto: 150 Pumpgpm: 3

1/4 - 1/2 Mile

Pt api number: 121132186900 Pt status: WATER

Pt longitude: -88.972918 Pt latitude: 40.452684 Api number: 121132186900 Longitude: -88.972918 Latitude: 40.452684

23 Section: 15 Twp: Tdir: Ν Rng:

Rdir: Е Farm name: Sloan, Dave Farm num: Company name: 1 Layten, James

IL WELLS

ILSG20000110558

Status: Water Well 0 Elevation: Elevref: Not Reported Total depth: 264 Wformation: sand & gravel Wfmfrom: 253 Wfmto: 264 Pumpgpm: 15

B13
West IL WELLS ILSG20000110458

1/4 - 1/2 Mile Higher

Pt api number: 121132261500 Pt status: WATER

Pt longitude: -88.989785
Pt latitude: 40.450782
Api number: 121132261500
Longitude: -88.989785
Latitude: 40.450782

 Section:
 16
 Twp:
 23

 Tdir:
 N
 Rng:
 2

Rdir: E Farm name: State Farm Insurance Farm num: 1 Company name: Layten, James

Status: Water Well Elevation: 0
Elevref: Not Reported Total depth: 316

Elevref:Not ReportedTotal depth:316Wformation:gravelWfmfrom:154Wfmto:162Pumpgpm:0

C14
North
IL WELLS
ILSG20000110833
1/4 - 1/2 Mile

Lower

Pt api number: 121132427700 Pt status: WATER

Pt longitude: -88.980202
Pt latitude: 40.458108
Api number: 121132427700
Longitude: -88.980202
Latitude: 40.458108

 Section:
 15
 Twp:
 23

 Tdir:
 N
 Rng:
 2

Rdir: E Farm name: Capodice, Dave Farm num: Objected Company name: David M. Smith

Water Well Status: Elevation: 0 Elevref: Not Reported 175 Total depth: Wformation: sand & gravel Wfmfrom: 150 Wfmto: 160 Pumpgpm: 7

C15
North
IL WELLS ILSG20000110834

North 1/4 - 1/2 Mile Lower

Pt api number: 121132472400 Pt status: DRYP

Pt longitude: -88.980204
Pt latitude: 40.458109
Api number: 121132472400
Longitude: -88.980204
Latitude: 40.458109

 Section:
 15
 Twp:
 23

 Tdir:
 N
 Rng:
 2

Rdir: E Farm name: Roanoke Concrete Products Co.

Farm num: dry Company name: Smith, David M.

Status: Dry Hole (water well), Plugged 0 Elevation: Elevref: Not Reported Total depth: 287 Wformation: dry Wfmfrom: 0 0 0 Wfmto: Pumpgpm:

C16 North 1/4 - 1/2 Mile **IL WELLS** ILSG20000110835

Lower

Pt api number: 121132472500 Pt status: WATER

Pt longitude: -88.980204 Pt latitude: 40.458109 Api number: 121132472500 Longitude: -88.980204 Latitude: 40.458109

Section: 23 15 Twp: Tdir: Ν Rng:

Roanoke Concrete Products Co. Rdir: Ε Farm name:

Farm num: Not Reported Company name: Smith, David M.

Status: Water Well Elevation: 0 Not Reported Elevref: Total depth: 185 Wformation: 165 sand & gravel Wfmfrom: Wfmto: 10 173 Pumpgpm:

D17 **IL WELLS** ILSG20000110183

SSW 1/4 - 1/2 Mile Higher

> WATER Pt api number: 121132246200 Pt status:

Pt longitude: -88.984695 Pt latitude: 40.445079 Api number: 121132246200 Longitude: -88.984695 Latitude: 40.445079 Section:

23 16 Twp: Tdir: Ν Rng: Ε Rdir:

Farm name: Myers, Bill Farm num: 1 Company name: Layten, James

Water Well Status: Elevation: 0 Elevref: Not Reported 280 Total depth: Wformation: sand & gravel Wfmfrom: 263 Wfmto: 280 Pumpgpm: 10

D18 **IL WELLS** ILSG20000110184

1/4 - 1/2 Mile Higher

> Pt api number: 121132373200 Pt status: WATER

Pt longitude: -88.984695 Pt latitude: 40.445079 Api number: 121132373200 Longitude: -88.984695 Latitude: 40.445079

Section: 16 Twp: 23 Tdir: Ν Rng:

Rdir: Ε Farm name: Kachelmus, Ann

Farm num: Not Reported Company name: Sauder, Steven E.

Status: Water Well 0 Elevation: Elevref: Not Reported Total depth: 280 Wformation: sand & gravel Wfmfrom: 276 Wfmto: 280 Pumpgpm: 16

19 WSW IL WELLS P87889

1/4 - 1/2 Mile Higher

Well ID: 229503 Second ID: Not Reported

Info Source: IL Private Water Wells Survey

Owner: STATE FARM #1
Permit: 11302819 Date

Date Drilled: 09/06/1991 Depth (in feet): 162 Aquifer Type: Unconsolidated County Code: 113 County: **MCLEAN** Township: 23N Range: 02E Section: Plot Location: 4D 16 Industrial/Commercial Well Use: Well Type:

Record Type: Construction Report, Geology

Driller: LAYTEN

B20 West IL WELLS P87888

West 1/4 - 1/2 Mile Higher

Well ID: Second ID: Not Reported

Info Source: IL Private Water Wells Survey

Owner: DR PICKARDS SANATORIUM

 Permit:
 |
 Date Drilled:
 00/00/1939

 Depth (in feet):
 187
 Aquifer Type:
 ~~

 County Code:
 113
 County:
 MCLEAN

 Township:
 23N
 Range:
 02E

Section: 16 Plot Location: Not Reported

Well Use: Domestic Well Type:

Record Type: Construction Report,Geology Driller: W E WINKLE

24

South 1/2 - 1 Mile Higher

Well ID: 235930 Second ID: Not Reported

Info Source: IL Private Water Wells Survey

Owner: HARRY HARM

113 055 92 Date Drilled: 12/01/1992 Permit: Aquifer Type: Unconsolidated Depth (in feet): 145 **MCLEAN** County Code: 113 County: Township: 23N Range: 02E Section: 22 Plot Location: 7H Well Use: Domestic Well Type:

Record Type: Construction Report, Geology

Driller: COLE

IL WELLS

P87928

Map ID Direction Distance

Elevation Database EDR ID Number E22

West IL WELLS ILSG20000110515

1/2 - 1 Mile Higher

Wfmto:

Pt api number: 121132209700 Pt status: WATER

Pt longitude: -88.991039
Pt latitude: 40.451714
Api number: 121132209700
Longitude: -88.991039
Latitude: 40.451714
Section: 16

 Section:
 16
 Twp:
 23

 Tdir:
 N
 Rng:
 2

Rdir: E Farm name: Pickard's Sanatorium (Doctor)

Farm num: Not Reported Company name: owner Water Well 0 Status: Elevation: Not Reported Total depth: 187 Elevref: Not Reported Wformation: Wfmfrom: 0 Wfmto: Pumpgpm: 2

E23 West 1/2 - 1 Mile Higher

Pt api number: 121132209900 Pt status: WATER

Pt longitude: -88.991039
Pt latitude: 40.451714
Api number: 121132209900
Longitude: -88.991039
Latitude: 40.451714

 Section:
 16
 Twp:
 23

 Tdir:
 N
 Rng:
 2

Rdir: Ε Miller, Addie Farm name: Farm num: Company name: owner Water Well Status: Elevation: 0 Not Reported Total depth: Elevref: 175 Wformation: Not Reported Wfmfrom: 0

E24
West IL WELLS ILSG20000110517
1/2 - 1 Mile
Higher

Pumpgpm:

Pt api number: 121132210000 Pt status: WATER

Pt longitude: -88.991039
Pt latitude: 40.451714
Api number: 121132210000
Longitude: -88.991039
Latitude: 40.451714

 Section:
 16
 Twp:
 23

 Tdir:
 N
 Rng:
 2

 Rdir:
 E
 Farm name:
 Rusk

 Farm num:
 1
 Company name:
 owner

IL WELLS

4

ILSG20000110516

Status: Water Well 0 Elevation: Elevref: Not Reported Total depth: 102 Wformation: Not Reported Wfmfrom: 0 5 Wfmto: Pumpgpm:

SSW 1/2 - 1 Mile **IL WELLS** P87929

Higher

Well ID: 244031 Second ID: Not Reported

Info Source: IL Private Water Wells Survey

Owner: JIM HUFF Permit: 113-035-92 Date Drilled: 06/11/1992 Unconsolidated Depth (in feet): 175 Aquifer Type: County Code: 113 County: **MCLEAN** Township: 23N Range: 02E Section: 22 Plot Location: 8H Well Type: Well Use: **Domestic**

Record Type: Construction Report, Geology

Driller: **SMITH**

SSW 1/2 - 1 Mile **IL WELLS** P87930

Higher

263139 Second ID: Not Reported Well ID:

Info Source: IL Private Water Wells Survey

Owner: TOM ABBOTT #1

113-037-94 Date Drilled: 09/29/1994 Permit: Depth (in feet): 285 Aquifer Type: Unconsolidated County Code: 113 County: **MCLEAN** Township: 23N Range: 02E Section: 22 Plot Location: 8H Well Use: Well Type: Drilled Domestic

Record Type: Construction Report, Geology

121130027800

Driller: **LAYTEN**

Pt api number:

Pt status:

North 1/2 - 1 Mile Higher

WATER

Pt longitude: -88.98129 Pt latitude: 40.458995 121130027800 Api number: Longitude: -88.98129 40.458995 Latitude:

Twp: Section: 15 23 Tdir: Ν Rng:

Ε Rdir: Farm name: Johnson, Russell

Farm num: Not Reported Company name: owner

IL WELLS

ILSG20000110892

Status: Water Well 0 Elevation: Elevref: Not Reported Total depth: 147 Wformation: Not Reported Wfmfrom: 0 0 Wfmto: Pumpgpm:

IL WELLS ILSG20000110179

1/2 - 1 Mile Lower

> Pt api number: 121132246100 Pt status: WATER

Pt longitude: -88.975042 Pt latitude: 40.444992 Api number: 121132246100 Longitude: -88.975042 Latitude: 40.444992

Section: 23 15 Twp: Tdir: Ν Rng:

Е Rdir: Farm name: Weatley, Donald Farm num: 2 Company name: Swanson, Jean E.

Status: Water Well Elevation: Elevref: Not Reported Total depth: 265 Wformation: 246 sand Wfmfrom: Wfmto: 265 0 Pumpgpm:

G29 SE 1/2 - 1 Mile **IL WELLS** ILSG20000110178

Lower

WATER Pt api number: 121130027900 Pt status:

Pt longitude: -88.975042 Pt latitude: 40.444992 Api number: 121130027900 Longitude: -88.975042 Latitude: 40.444992

Section: 15 Twp: 23 Tdir: Ν Rng:

Rdir: Ε Farm name: Wheatley, Wallace

Farm num: Not Reported Company name: owner Water Well Status: Elevation: 0 Elevref: Not Reported 176 Total depth: Wformation: gray sand & gravel Wfmfrom: 174 Wfmto: 176 Pumpgpm: 4

East IL WELLS ILSG20000110557

1/2 - 1 Mile

Pt api number: 121132334400 Pt status: WATER

Pt longitude: -88.970531 Pt latitude: 40.452668 Api number: 121132334400 Longitude: -88.970531 Latitude: 40.452668

Section: 15 Twp: 23

Tdir: Ν Rng:

Rdir: Ε Farm name: Gilbert Surgical #2 Farm num: Not Reported Company name: Layten, James

Status: Water Well 0 Elevation: Elevref: Not Reported Total depth: 160 Wformation: sand & gravel Wfmfrom: 150 Wfmto: 154 Pumpgpm: 10

H31 South IL WELLS ILSG20000110077

1/2 - 1 Mile Lower

Pt api number: 121132294700 Pt status: WATER

Pt longitude: -88.979751
Pt latitude: 40.443164
Api number: 121132294700
Longitude: -88.979751
Latitude: 40.443164

 Section:
 22
 Twp:
 23

 Tdir:
 N
 Rng:
 2

Rdir: E Farm name: Huff, Jim
Farm num: Not Reported Company name: David M. Smith

Status:Water WellElevation:0Elevref:Not ReportedTotal depth:175Wformation:sand & gravelWfmfrom:154Wfmto:162Pumpgpm:0

H32 South IL WELLS ILSG20000110078

South 1/2 - 1 Mile Lower

Pt api number: 121132308800 Pt status: WATER

Pt longitude: -88.979751
Pt latitude: 40.443164
Api number: 121132308800
Longitude: -88.979751
Latitude: 40.443164
Section: 22

 Section:
 22
 Twp:
 23

 Tdir:
 N
 Rng:
 2

Rdir: E Farm name: Abbott, Tom #1 Farm num: Not Reported Company name: Layten, James

Water Well Status: Elevation: 0 Elevref: Not Reported 285 Total depth: Wformation: sand & gravel Wfmfrom: 250 Wfmto: 258 Pumpgpm: 10

SSW IL WELLS
1/2 - 1 Mile
Higher

Pt api number: 121132481300 Pt status: WATER

Pt longitude: -88.984626
Pt latitude: 40.443279
Api number: 121132481300
Longitude: -88.984626
Latitude: 40.443279

 Section:
 21
 Twp:
 23

 Tdir:
 N
 Rng:
 2

Rdir: E Farm name: Kidwell, Mark Farm num: 2 Company name: Layten, James

ILSG20000110086

Status: Water Well 0 Elevation: Elevref: Not Reported Total depth: 285 Wformation: gravel Wfmfrom: 276 Wfmto: 285 Pumpgpm: 20

134 SSW IL WELLS ILSG20000110081 1/2 - 1 Mile

1/2 - 1 Mile Higher

Pt api number: 121132441400 Pt status: WATER

Pt longitude: -88.984528
Pt latitude: 40.443222
Api number: 121132441400
Longitude: -88.984528
Latitude: 40.443222

 Section:
 21
 Twp:
 23

 Tdir:
 N
 Rng:
 2

Rdir: E Farm name: Fehr, Dave Farm num: 2 Company name: Layten, James

Status: Water Well Elevation: 884 Elevref: Not Reported Total depth: 290 Wformation: gravel/sand, gravel 267 Wfmfrom: Wfmto: 15 275 Pumpgpm:

I35
SSW
IL WELLS ILSG20000110079
1/2 - 1 Mile

Higher

Pt api number: 121132319600 Pt status: WATER

Pt longitude: -88.98463
Pt latitude: 40.443221
Api number: 121132319600
Longitude: -88.98463
Latitude: 40.443221

 Section:
 21
 Twp:
 23

 Tdir:
 N
 Rng:
 2

Rdir: E Farm name: Woith, Mike #1 Farm num: Not Reported Company name: Layten, James

Water Well Status: Elevation: 0 Elevref: Not Reported 182 Total depth: Wformation: gravel Wfmfrom: 137 Wfmto: 147 Pumpgpm: 10

136

SSW IL WELLS ILSG20000110080 1/2 - 1 Mile Higher

Pt api number: 121132356800 Pt status: WATER

Pt longitude: -88.98463
Pt latitude: 40.443221
Api number: 121132356800
Longitude: -88.98463
Latitude: 40.443221

 Section:
 21
 Twp:
 23

 Tdir:
 N
 Rng:
 2

Rdir: E Farm name: Wallace, Dave Farm num: 2 Company name: Layten, James

Status: Water Well 0 Elevation: Elevref: Not Reported Total depth: 280 Wformation: gravel Wfmfrom: 243 280 Wfmto: Pumpgpm: 10

J37 SSE IL WELLS ILSG20000110074

1/2 - 1 Mile Lower

Pt api number: 121132286900 Pt status: WATER

Pt longitude: -88.977364
Pt latitude: 40.443143
Api number: 121132286900
Longitude: -88.977364
Latitude: 40.443143

 Section:
 22
 Twp:
 23

 Tdir:
 N
 Rng:
 2

Rdir: E Farm name: Harm, Harry
Farm num: Not Reported Company name: Cole, Raymond J.

 Status:
 Water Well
 Elevation:
 0

 Elevref:
 Not Reported
 Total depth:
 145

 Wformation:
 gravel
 Wfmfrom:
 132

 Wfmto:
 145
 Pumpgpm:
 0

38 SW IL WELLS ILSG20000110187

SW 1/2 - 1 Mile Higher

Pt api number: 121132246300 Pt status: WATER

Pt longitude: -88.989614
Pt latitude: 40.445136
Api number: 121132246300
Longitude: -88.989614
Latitude: 40.445136

 Section:
 16
 Twp:
 23

 Tdir:
 N
 Rng:
 2

Rdir: E Farm name: Waltz, Charles Farm num: 2 Company name: Layten, James

Water Well Status: Elevation: 0 Elevref: Not Reported Total depth: 280 Wformation: sand & gravel Wfmfrom: 267 Wfmto: 280 Pumpgpm: 12

SSE 1/2 - 1 Mile Lower

IL WELLS P87887

Well ID: 252183 Second ID: Not Reported

Info Source: IL Private Water Wells Survey

Owner: **DONALD WHEATLEY #2**

016579 Date Drilled: 02/27/1990 Permit: Depth (in feet): 265 Aquifer Type: Unconsolidated **MCLEAN** County Code: 113 County: Township: 23N Range: 02E Section: 15 Plot Location: 6A Well Use: Well Type: Domestic

Construction Report, Geology Record Type:

SWANSON Driller:

K40 **IL WELLS** P87927

South 1/2 - 1 Mile Higher

235969 Well ID: Second ID: Not Reported

IL Private Water Wells Survey Info Source:

Owner: JOHN KOSTER #1

Permit: 113-005-92 Date Drilled: 04/06/1992 Depth (in feet): 162 Aquifer Type: Unconsolidated **MCLEAN** County Code: 113 County: Township: 23N Range: 02E Section: 22 Plot Location: 7G Well Use: Domestic Well Type:

Record Type: Construction Report, Geology

Driller: **LAYTEN**

K41 South **IL WELLS**

1/2 - 1 Mile Higher

> Well ID: 109271 Second ID: Not Reported

IL Private Water Wells Survey Info Source:

ROBERT K MORSE Owner:

Permit: Date Drilled: 00/00/0000 Depth (in feet): 170 Aquifer Type: **MCLEAN** County Code: 113 County: Township: 23N 02E Range: Plot Location: Section: 22 7G Well Use: Domestic Well Type:

Record Type: Chemical Analysis Driller: Not Reported

1/2 - 1 Mile

TC5321841.2s Page A-31

IL WELLS

P87926

ILSG20000110070

Pt api number: 121132374500 Pt status: WATER

 Pt longitude:
 -88.974981

 Pt latitude:
 40.443124

 Api number:
 121132374500

 Longitude:
 -88.974981

 Latitude:
 40.443124

 Section:
 22
 Twp:
 23

 Tdir:
 N
 Rng:
 2

Rdir: E Farm name: Fowler, Jack Farm num: 2 Company name: Layten, James

Status:Water WellElevation:0Elevref:Not ReportedTotal depth:167Wformation:coarse gravelWfmfrom:161Wfmto:165Pumpgpm:8

43 SSW IL WELLS P87908

1/2 - 1 Mile Higher

Well ID: Second ID: Not Reported

Info Source: IL Private Water Wells Survey
Owner: HOMER MCCAIN (A BERTRAM)

Permit: Date Drilled: 00/00/1915

Depth (in feet):130Aquifer Type:~~County Code:113County:MCLEANTownship:23NRange:02ESection:21Plot Location:1G

Section: 21 Plot Location
Well Use: Domestic Well Type:

Record Type: Construction Report,Geology Driller: Not Reported

44 East IL WELLS ILSG20000110455

1/2 - 1 Mile Lower

Lower

Pt api number: 121132195100 Pt status: WATER

Pt longitude: -88.968075
Pt latitude: 40.450723
Api number: 121132195100
Longitude: -88.968075
Latitude: 40.450723

 Section:
 15
 Twp:
 23

 Tdir:
 N
 Rng:
 2

Rdir: E Farm name: Owens Nursery Farm num: 1 Company name: David M. Smith

Status: Water Well Elevation: 0
Elevref: Not Reported Total depth: 150
Wformation: sand & gravel Wfmfrom: 131
Wfmto: 140 Pumpgpm: 30

L45 SW IL WELLS ILSG20000110105 1/2 - 1 Mile

TC5321841.2s Page A-32

Pt api number: 121130060800 Pt status: WATER

Pt longitude: -88.989529
Pt latitude: 40.443502
Api number: 121130060800
Longitude: -88.989529
Latitude: 40.443502

 Section:
 21
 Twp:
 23

 Tdir:
 N
 Rng:
 2

Rdir: E Farm name: Skilly Oil Co. Farm num: 1-68 Company name: Vaughn, Kenneth G.

Status:Water WellElevation:0Elevref:Not ReportedTotal depth:241Wformation:sand & gravelWfmfrom:151Wfmto:159Pumpgpm:20

L46 SW IL WELLS ILSG20000110087

1/2 - 1 Mile Lower

Pt api number: 121132228200 Pt status: WTST

Pt longitude: -88.989548
Pt latitude: 40.443287
Api number: 121132228200
Longitude: -88.989548
Latitude: 40.443287

 Section:
 21
 Twp:
 23

 Tdir:
 N
 Rng:
 2

Rdir:EFarm name:Skelly Oil Co.Farm num:2-68Company name:ownerStatus:Water Well Test HoleElevation:0

Elevation: 0

Elevref: Not Reported Total depth: 0

Wformation: Not Reported Wfmfrom: 0

Wfmto: 0 Pumpgpm: 0

M47
SSE
IL WELLS
ILSG20000109982
1/2 - 1 Mile

1/2 - 1 Mile Lower

Pt api number: 121130083700 Pt status: WATER

Pt longitude: -88.976914
Pt latitude: 40.44156
Api number: 121130083700
Longitude: -88.976914
Latitude: 40.44156

 Section:
 22
 Twp:
 23

 Tdir:
 N
 Rng:
 2

Rdir: E Farm name: Morse, Robert K.

Not Reported Farm num: Company name: owner Water Well Status: Elevation: 860 Elevref: Topographic Map Total depth: 170 Wformation: Not Reported Wfmfrom: 0 Wfmto: Pumpgpm: 0

Map ID Direction Distance Elevation

M48 **IL WELLS** ILSG20000109969

SSE 1/2 - 1 Mile Lower

> Pt api number: 121132246900 Pt status: WATER

Pt longitude: -88.977302 Pt latitude: 40.441338 Api number: 121132246900 Longitude: -88.977302 Latitude: 40.441338

Section: 22 Twp: 23 Tdir: Ν Rng: 2

Е Rdir: Farm name: Frankeberger, Gary Farm num: 2 Company name: Layten, James

Water Well 0 Status: Elevation: Not Reported Elevref: Total depth: 160 Wformation: gravel Wfmfrom: 151 Wfmto: 160 Pumpgpm:

M49 SSE 1/2 - 1 Mile Lower

Pt status:

Pt api number: 121132278500 Pt longitude: -88.977302 Pt latitude: 40.441338 Api number: 121132278500 Longitude: -88.977302 Latitude: 40.441338

Section: 22 Twp: 23 Tdir: Ν Rng:

Rdir: Ε Koster, John Farm name: Farm num: Company name: Layten, James

Water Well Status: Elevation: Total depth: Elevref: Not Reported 166 Wformation: gravel Wfmfrom: 160 Wfmto: 163 10 Pumpgpm:

1/2 - 1 Mile Lower

Pt api number: 121132191400 Pt status: WATER

Pt longitude: -88.970725 40.458452 Pt latitude: Api number: 121132191400 Longitude: -88.970725 Latitude: 40.458452

Section: 15 Twp: 23 Tdir: Ν Rng:

Ε Rdir: Farm name: Owens Nursery Farm num: 2 Company name: David M. Smith

Database

IL WELLS

IL WELLS

WATER

EDR ID Number

ILSG20000109970

ILSG20000110859

Status: Water Well 0 Elevation: Elevref: Not Reported Total depth: 290 Wformation: sand & gravel Wfmfrom: 252 Wfmto: 273 Pumpgpm: 65

IL WELLS P87915

1/2 - 1 Mile Higher

> Well ID: 111301 Second ID: Not Reported

Info Source: IL Private Water Wells Survey SKELLY OIL CO Owner:

Permit: Date Drilled: 00/00/0000

Depth (in feet): 150 Aquifer Type: **MCLEAN** County Code: 113 County:

Township: 23N Range: 02E Section: 21 Plot Location: 4H Well Use: Commercial Well Type:

Record Type: Chemical Analysis Driller: Not Reported

N52 **East IL WELLS** P87886

1/2 - 1 Mile Lower

> Well ID: 111263 Second ID: Not Reported

Info Source: IL Private Water Wells Survey

Owner: MCLEAN COUNTY FARM SERVICE 2

Date Drilled: 00/00/1961 Permit: Depth (in feet): 270 Aquifer Type:

County Code: 113 County: **MCLEAN** Township: 23N Range: 02E Section: Plot Location: 2F 15 Well Use: Well Type: Commercial

Record Type: Construction Report, Geology

Driller: **HAYES**

N53 IL WELLS P87885 **East**

1/2 - 1 Mile Lower

> Not Reported Well ID: 111262 Second ID:

IL Private Water Wells Survey Info Source:

Owner: MCLEAN CO FARM SERVICE 1

Date Drilled: 00/00/1961 Permit: Aquifer Type: Depth (in feet): 295 113 **MCLEAN** County Code: County: Township: 23N Range: 02E Section: 15 Plot Location: 2F Well Use: Commercial Well Type:

Construction Report, Geology Record Type:

Driller: **HAYES**

Map ID Direction Distance Elevation

54 SSW IL WELLS ILSG20000109922

1/2 - 1 Mile Higher

Pt api number: 121132210600 Pt status: WATER

Pt longitude: -88.985751
Pt latitude: 40.440525
Api number: 121132210600
Longitude: -88.985751
Latitude: 40.440525
Section: 21

 Section:
 21
 Twp:
 23

 Tdir:
 N
 Rng:
 2

 Rdir:
 E
 Farm name:
 Prir

Prince, Adlai S. Farm name: Farm num: Not Reported Company name: owner Water Well 0 Status: Elevation: Not Reported Elevref: Total depth: 132 Not Reported Wformation: Wfmfrom: 0

Wfmto: 0 Pumpgpm: 6

55 SW IL WELLS ILSG20000110046 1/2 - 1 Mile

Twp:

1/2 - 1 M Higher

Lower

Pt api number: 121132228100 Pt status: WTST

Pt longitude: -88.991031
Pt latitude: 40.442559
Api number: 121132228100
Longitude: -88.991031
Latitude: 40.442559
Section: 21

Tdir: Ν Rng: Shell Oil Rdir: Ε Farm name: Farm num: 1-65 Company name: owner Water Well Test Hole Status: Elevation: 0 Not Reported Total depth: Elevref: 0 Wformation: Not Reported Wfmfrom: 0

Wfmto: 0 Pumpgpm: 0

56 SSE IL WELLS ILSG20000109916 1/2 - 1 Mile

Pt api number: 121132163200 Pt status: WATER

Pt longitude: -88.976077
Pt latitude: 40.440422
Api number: 121132163200
Longitude: -88.976077
Latitude: 40.440422

 Section:
 22
 Twp:
 23

 Tdir:
 N
 Rng:
 2

Rdir: E Farm name: Howard, Eugene W. Farm num: 1 Company name: Meyer, George

Database

23

EDR ID Number

Status: Water Well 0 Elevation: Elevref: Not Reported Total depth: 116 Wformation: sand Wfmfrom: 110 Wfmto: 116 Pumpgpm: 10

N57
East IL WELLS ILSG20000110579

1/2 - 1 Mile Lower

Pt api number: 121132227800 Pt status: WTST

Pt longitude: -88.966153
Pt latitude: 40.453068
Api number: 121132227800
Longitude: -88.966153
Latitude: 40.453068

 Section:
 15
 Twp:
 23

 Tdir:
 N
 Rng:
 2

Rdir: E Farm name: McLean Co. Farm Service

Farm num: 2-61 Company name: owner Status: Water Well Test Hole Elevation: 0 0 Elevref: Not Reported Total depth: Wformation: 0 Not Reported Wfmfrom: 0 Wfmto: Pumpgpm:

58

NNE 1/2 - 1 Mile Lower

Pt api number: 121132453500 Pt status: ENG

Pt latitude: -88.973679
Pt latitude: 40.461855
Api number: 121132453500
Longitude: -88.973679
Latitude: 40.461855

 Section:
 10
 Twp:
 23

 Tdir:
 N
 Rng:
 2

Rdir: E Farm name: Lakewood Courts
Farm num: Bor-13 Company name: Geotechnical Explor.

Status:Engineering TestElevation:0Elevref:Not ReportedTotal depth:19Wformation:Not ReportedWfmfrom:0Wfmto:0Pumpgpm:0

50

59 SSE 1/2 - 1 Mile

Pt api number: 121132481400 Pt status: DRYP

 Pt longitude:
 -88.977236

 Pt latitude:
 40.439532

 Api number:
 121132481400

 Longitude:
 -88.977236

 Latitude:
 40.439532

 Section:
 22
 Twp:
 23

 Tdir:
 N
 Rng:
 2

Rdir: E Farm name: Frels, Mark Farm num: 2 Company name: Layten, James

TC5321841.2s Page A-37

IL WELLS

IL WELLS

ILSG20000111011

ILSG20000109875

Status: Dry Hole (water well), Plugged 0 Elevation: Elevref: Not Reported Total depth: 161 Wformation: dry Wfmfrom: 0 0 0 Wfmto: Pumpgpm:

60 SSE IL WELLS ILSG20000109913

1/2 - 1 Mile Lower

Pt api number: 121132126500 Pt status: WATER

Pt longitude: -88.973694
Pt latitude: 40.4404
Api number: 121132126500
Longitude: -88.973694
Latitude: 40.4404

 Section:
 22
 Twp:
 23

 Tdir:
 N
 Rng:
 2

Rdir: E Farm name: Hanner, Robert Farm num: 16 Company name: DeMent, Ray

 Status:
 Water Well
 Elevation:
 0

 Elevref:
 Not Reported
 Total depth:
 140

 Wfmfrom:
 0
 Wfmfrom:
 0

 Wfmto:
 140
 Pumpgpm:
 5

61
East IL WELLS P87884
1/2 - 1 Mile

Lower

Lower

Well ID: 235919 Second ID: Not Reported

Info Source: IL Private Water Wells Survey

Owner: ROWE CONST/AL RUHRUP

09/00/1992 Permit: 113-044-92 Date Drilled: Depth (in feet): 265 Aquifer Type: Unconsolidated 113 **MCLEAN** County Code: County: Township: 23N 02E Range: Plot Location: Section: 15 1E Well Use: Domestic Well Type:

Record Type: Construction Report, Geology

Driller: SMITH

62 South IL WELLS P87925 1/2 - 1 Mile

TC5321841.2s Page A-38

Well ID: 253131 Second ID: Not Reported

Info Source: IL Private Water Wells Survey

Owner: RICH STULE #1

113-060-92 Date Drilled: 10/09/1992 Permit: Depth (in feet): 184 Aquifer Type: Unconsolidated **MCLEAN** County Code: 113 County: Township: 23N Range: 02E Section: 22 Plot Location: 7E Well Use: Domestic Well Type:

Record Type: Construction Report, Geology

Driller: LAYTEN

63 SSE IL WELLS ILSG20000109874

1/2 - 1 Mile Lower

Pt api number: 121132384400 Pt status: WATER

Pt longitude: -88.974856
Pt latitude: 40.439509
Api number: 121132384400
Longitude: -88.974856
Latitude: 40.439509

 Section:
 22
 Twp:
 23

 Tdir:
 N
 Rng:
 2

Rdir: E Farm name: Beach, Jeff Farm num: 2 Company name: Layten, James

Status:Water WellElevation:0Elevref:Not ReportedTotal depth:170Wformation:medium sand & gravelWfmfrom:139Wfmto:145Pumpgpm:13

64 SW IL WELLS ILSG20000109997

1/2 - 1 Mile Lower

Lower

Pt api number: 121130008700 Pt status: WTST

Pt longitude: -88.992445
Pt latitude: 40.441751
Api number: 121130008700
Longitude: -88.992445
Latitude: 40.441751

 Section:
 21
 Twp:
 23

 Tdir:
 N
 Rng:
 2

Rdir: E Farm name: Clearview Sani. Dist

Farm num: 1-62 Company name: owner Status: Water Well Test Hole Elevation: 0
Elevref: Not Reported Total depth: 168
Wformation: Not Reported Wfmfrom: 0

Wfmto: 0 Pumpgpm: 0

65 SSW IL WELLS ILSG20000109881 1/2 - 1 Mile

Pt api number: WATER 121132246600 Pt status:

Pt longitude: -88.989391 Pt latitude: 40.43966 Api number: 121132246600 Longitude: -88.989391 40.43966 Latitude:

Section: 21 Twp: 23 Tdir: Ν Rng:

Ε Rdir: Apostolic Pentecost Church Farm name:

2 Farm num: Company name: Layten, James

Water Well Status: Elevation: Elevref: Not Reported Total depth: 165 Wformation: sand gravel Wfmfrom: 147 Wfmto: 165 Pumpgpm: 15

O66 SW **IL WELLS** P87913

1/2 - 1 Mile Lower

> Well ID: 109264 Second ID: Not Reported

Info Source: IL Private Water Wells Survey

H FOWLER (A ALEXANDER) Owner:

Permit: Date Drilled: 00/00/1896

Depth (in feet): 15 Aquifer Type: County Code: 113 County: **MCLEAN** 23N Township: Range: 02E Section: 21 Plot Location: 4F Well Type: Well Use: **Domestic**

Record Type: Construction Report, Geology

Driller: Not Reported

067

P87914 **IL WELLS** 1/2 - 1 Mile Lower

Not Reported Well ID: 206556 Second ID:

Info Source: IL Private Water Wells Survey

APOSTOLIC PENTECOST Owner:

07/19/1989 X11228 Date Drilled: Permit: Aquifer Type: Depth (in feet): 165 Unconsolidated County Code: 113 County: **MCLEAN** Township: 23N Range: 02E Section: 21 Plot Location: 4F Well Type:

Well Use: Non-community

Record Type: Construction Report, Geology

Driller: LAYTEN

SSE 1/2 - 1 Mile Lower

IL WELLS ILSG20000109870

Pt api number: 121132418400 Pt status: WATER

 Pt longitude:
 -88.972469

 Pt latitude:
 40.439487

 Api number:
 121132418400

 Longitude:
 -88.972469

 Latitude:
 40.439487

 Section:
 22
 Twp:
 23

 Tdir:
 N
 Rng:
 2

Rdir: E Farm name: Campbell, Sarah & Kyle

Farm num: 2 Company name: Layten, James

Status:Water WellElevation:0Elevref:Not ReportedTotal depth:153Wformation:gravelWfmfrom:122Wfmto:148Pumpgpm:15

69 East IL WELLS ILSG20000110555

1/2 - 1 Mile Lower

Pt api number: 121132288900 Pt status: WATER

Pt longitude: -88.963361
Pt latitude: 40.452619
Api number: 121132288900
Longitude: -88.963361
Latitude: 40.452619

 Section:
 15
 Twp:
 23

 Tdir:
 N
 Rng:
 2

Rdir: E Farm name: Rowe Construction
Farm num: Not Reported Company name: Smith, David Maurice

Status:Water WellElevation:0Elevref:Not ReportedTotal depth:265Wformation:sand & gravelWfmfrom:223Wfmto:255Pumpgpm:0

AREA RADON INFORMATION

State Database: IL Radon

Radon Test Results

Zipcode	Resul
61704 61704	Result 3.5 4.5 23.5 4 3.5 3.6 5.6 4.7 10.4 2.2 0.7 0.4 4.3 4.3 0.8 12.6 5 5.9 6.5 2 0.6 3.8 2.1 0.7 3.6 7 2.2 7.4 3.6 1.4 13.7 4 1.3 5.8 0.5 2.9 1.4 4.5 6.2 3.7 3.9 3.1 1.8 3.4 23.3 2.4

	2.8
61704	48.7
61704	2.1
61704	3.7
61704	0.8
61704	9.9
61704	2.8
61704	0.7
61704	2.7
61704	1.7
61704	3.1
61704	1.8
61704	1.2
61704	1.4
61704	8.2
61704	3.7
61704	14.3
61704	2.9 1.8
61704	1.6 7
61704 61704	7 4.8
61704	0.7
61704	0.7
61704	2.4
61704	10.9
61704	4.9
61704	3.6
61704	5.7
61704	1.3
61704	3.7
61704	2.2
61704	9.8
61704	3.7
61704	9.9
61704	5.5
61704	3.1
61704	2.8
61704	2.1
61704	2.5
61704	6.9
61704 61704	11.1 2.4
61704	3.9
61704	4.6
61704	9.2
61704	1.3
61704	3.6
61704	1.5
61704	6.2
61704	2.7
61704	7.4
61704	11.8
61704	19.2
61704	3.4
61704	0.8
61704	2.5
61704	

	0.4
61704	3
61704	0.5
61704	3.6
61704	1
61704	1.4
61704	7.1
61704	4.8
61704	10.8
61704	12.2
61704	5.2
61704	1.4
61704	5.5
61704	5.1
61704	4.3
61704	1
61704	8.1
61704	22.1
61704	6.2
61704	1.2
61704	8.6
61704	3
61704	0.5
61704	2.2
61704	1.5 2.5
61704 61704	5.8
61704	4.5
61704	1.9
61704	2.9
61704	2.6
61704	5.5
61704	2.4
61704	1.3
61704	3.3
61704	7.3
61704	2.6
61704	4.8
61704	5.6
61704	6.9
61704	7.9
61704	8.1
61704	7.9
61704	1.7
61704	2.4
61704	4.7
61704	3.2
61704	7.8
61704	3.4
61704	3.1 1.3
61704 61704	2.1
61704	14.8
61704	16.2
61704	17.8
61704	5.2
61704	0.2
3.701	

	3.3
61704	1
61704	2.2
61704	1.1
61704	3.7
61704	11.2
61704	2.1
61704	2
61704	0.4
61704	3.2
61704	1.5
61704	1.1
61704	1.6
61704	2.9
61704	1.7
61704	1.4
61704	1.2
61704	29.4
61704	3.6
61704	2.1
61704	4.4
61704	6
61704	4.2
61704	6.2
61704	3
61704	5
61704	1.2
61704	8.9
61704	1.8
61704	1.2
61704	7.1 2.9
61704 61704	2.9
61704	4
61704	3.6
61704	2.6
61704	2.4
61704	21.9
61704	23.8
61704	2.3
61704	10.5
61704	4.2
61704	4.5
61704	7.6
61704	1.3
61704	1.2
61704	2.2
61704	4.7
61704	8.3
61704	1.6
61704	0.3
61704	1.3
61704	1.4
61704	3.2
61704	2
61704	3.1
61704	

	3
61704	9.4
61704	4.7
61704	0.9
61704	0.8
61704	13.2
61704	3.5
61704	5.9
61704	2.7
61704	5.4
61704	18.1
61704	2
61704	3.5
61704	5.7
61704	6.1
61704	3.6
61704	1.5
61704	0.6
61704	9.8
61704	1.2
61704	7.8
61704	1.3
61704	1.8
61704	13.8
61704	2.2
61704	3.5
61704	6.1
61704	0.4
61704	2.7
61704	6.6
61704	2
61704	5.7
61704	3.3
61704	3.7
61704	2.3
61704	6.2
61704	16.3
61704	2.5
61704	4.5
61704	3.5
61704	2
61704	2.7
61704	0.9
61704	0.5
61704	10.9
61704	5.3
61704	2.1
61704	2.3
61704	2.3
61704	4.3
61704	6.4
61704	3
61704	10.2
61704	1
61704	3
61704	1.7
61704	

AREA RADON INFORMATION

	2
61704	0.9
61704	5.3
61704	2.6
61704	6.2
61704	3.7
61704	2.5
61704	3.3
61704	2.2
61704	1.8
61704	1.3
61704	4.2
61704	2
61704	1.5
61704	7.1
61704	1.9
61704	2.5
61704	10
61704	2.8
61704	6.8
61704	14.5
61704	2.7
61704	0.4
61704	5.5
61704	5
61704	3.5
61704	3.3
61704	1.7

Federal EPA Radon Zone for MCLEAN County: 1

Note: Zone 1 indoor average level > 4 pCi/L.

: Zone 2 indoor average level >= 2 pCi/L and <= 4 pCi/L.

: Zone 3 indoor average level < 2 pCi/L.

Federal Area Radon Information for Zip Code: 61704

Number of sites tested: 2

Area	Average Activity	% <4 pCi/L	% 4-20 pCi/L	% >20 pCi/L
Living Area - 1st Floor Living Area - 2nd Floor	0.400 pCi/L Not Reported	100% Not Reported	0% Not Reported	0% Not Reported
Basement	3.750 pCi/L	50%	50%	0%

PHYSICAL SETTING SOURCE RECORDS SEARCHED

TOPOGRAPHIC INFORMATION

USGS 7.5' Digital Elevation Model (DEM)

Source: United States Geologic Survey

EDR acquired the USGS 7.5' Digital Elevation Model in 2002 and updated it in 2006. The 7.5 minute DEM corresponds to the USGS 1:24,000- and 1:25,000-scale topographic quadrangle maps. The DEM provides elevation data with consistent elevation units and projection.

Current USGS 7.5 Minute Topographic Map Source: U.S. Geological Survey

HYDROLOGIC INFORMATION

Flood Zone Data: This data was obtained from the Federal Emergency Management Agency (FEMA). It depicts 100-year and 500-year flood zones as defined by FEMA. It includes the National Flood Hazard Layer (NFHL) which incorporates Flood Insurance Rate Map (FIRM) data and Q3 data from FEMA in areas not covered by NFHL.

Source: FEMA

Telephone: 877-336-2627

Date of Government Version: 2003, 2015

NWI: National Wetlands Inventory. This data, available in select counties across the country, was obtained by EDR in 2002, 2005 and 2010 from the U.S. Fish and Wildlife Service.

State Wetlands Data: Wetland Inventory Source: Illinois State Geological Survey

Telephone: 217-333-4747

HYDROGEOLOGIC INFORMATION

AQUIFLOW^R Information System

Source: EDR proprietary database of groundwater flow information

EDR has developed the AQUIFLOW Information System (AIS) to provide data on the general direction of groundwater flow at specific points. EDR has reviewed reports submitted to regulatory authorities at select sites and has extracted the date of the report, hydrogeologically determined groundwater flow direction and depth to water table information.

GEOLOGIC INFORMATION

Geologic Age and Rock Stratigraphic Unit

Source: P.G. Schruben, R.E. Arndt and W.J. Bawiec, Geology of the Conterminous U.S. at 1:2,500,000 Scale - A digital representation of the 1974 P.B. King and H.M. Beikman Map, USGS Digital Data Series DDS - 11 (1994).

STATSGO: State Soil Geographic Database

Source: Department of Agriculture, Natural Resources Conservation Service (NRCS)

The U.S. Department of Agriculture's (USDA) Natural Resources Conservation Service (NRCS) leads the national Conservation Soil Survey (NCSS) and is responsible for collecting, storing, maintaining and distributing soil survey information for privately owned lands in the United States. A soil map in a soil survey is a representation of soil patterns in a landscape. Soil maps for STATSGO are compiled by generalizing more detailed (SSURGO) soil survey maps.

SSURGO: Soil Survey Geographic Database

Source: Department of Agriculture, Natural Resources Conservation Service (NRCS)

Telephone: 800-672-5559

SSURGO is the most detailed level of mapping done by the Natural Resources Conservation Service, mapping scales generally range from 1:12,000 to 1:63,360. Field mapping methods using national standards are used to construct the soil maps in the Soil Survey Geographic (SSURGO) database. SSURGO digitizing duplicates the original soil survey maps. This level of mapping is designed for use by landowners, townships and county natural resource planning and management.

PHYSICAL SETTING SOURCE RECORDS SEARCHED

LOCAL / REGIONAL WATER AGENCY RECORDS

FEDERAL WATER WELLS

PWS: Public Water Systems

Source: EPA/Office of Drinking Water

Telephone: 202-564-3750

Public Water System data from the Federal Reporting Data System. A PWS is any water system which provides water to at least 25 people for at least 60 days annually. PWSs provide water from wells, rivers and other sources.

PWS ENF: Public Water Systems Violation and Enforcement Data

Source: EPA/Office of Drinking Water

Telephone: 202-564-3750

Violation and Enforcement data for Public Water Systems from the Safe Drinking Water Information System (SDWIS) after August 1995. Prior to August 1995, the data came from the Federal Reporting Data System (FRDS).

USGS Water Wells: USGS National Water Inventory System (NWIS)

This database contains descriptive information on sites where the USGS collects or has collected data on surface water and/or groundwater. The groundwater data includes information on wells, springs, and other sources of groundwater.

STATE RECORDS

Water Well Records

Source: Illinois Geological Survey Telephone: 217-333-4747

Illinois Private Well Database and PICS (Public, Industrial, Commercial Survey)

Source: Illinois State Water Survey

Telephone: 217-333-9043

Water Well Location Information

Source: Illinois Environmental Protection Agency

Telephone: 217-782-0810

OTHER STATE DATABASE INFORMATION

RADON

State Database: IL Radon

Source: Department of Nuclear Safety

Telephone: 217-785-9958 County Radon Results

Area Radon Information Source: USGS

Telephone: 703-356-4020

The National Radon Database has been developed by the U.S. Environmental Protection Agency

(USEPA) and is a compilation of the EPA/State Residential Radon Survey and the National Residential Radon Survey. The study covers the years 1986 - 1992. Where necessary data has been supplemented by information collected at private sources such as universities and research institutions.

EPA Radon Zones

Source: EPA

Telephone: 703-356-4020

Sections 307 & 309 of IRAA directed EPA to list and identify areas of U.S. with the potential for elevated indoor

radon levels.

OTHER

Airport Landing Facilities: Private and public use landing facilities

Source: Federal Aviation Administration, 800-457-6656

Epicenters: World earthquake epicenters, Richter 5 or greater

Source: Department of Commerce, National Oceanic and Atmospheric Administration

Earthquake Fault Lines: The fault lines displayed on EDR's Topographic map are digitized quaternary faultlines, prepared in 1975 by the United State Geological Survey

TC5321841.2s Page PSGR-2

PHYSICAL SETTING SOURCE RECORDS SEARCHED

STREET AND ADDRESS INFORMATION

© 2015 TomTom North America, Inc. All rights reserved. This material is proprietary and the subject of copyright protection and other intellectual property rights owned by or licensed to Tele Atlas North America, Inc. The use of this material is subject to the terms of a license agreement. You will be held liable for any unauthorized copying or disclosure of this material.



Appendix C

Historical Topographic Map Report Sanborn Map Report USDA NRCS Soil Report Hamilton Road Extension Hamilton Rd. Bloomington, IL 61704

Inquiry Number: 4832950.4

January 20, 2017

EDR Historical Topo Map Report

with QuadMatch™



EDR Historical Topo Map Report

01/20/17

Site Name: Client Name:

Hamilton Road Extension Hamilton Rd.

Bloomington, IL 61704 EDR Inquiry # 4832950.4 Hanson Professional Services, Inc. 1525 South Sixth Street Springfield, IL 62703



EDR Topographic Map Library has been searched by EDR and maps covering the target property location as provided by Hanson Professional Services, Inc. were identified for the years listed below. EDR's Historical Topo Map Report is designed to assist professionals in evaluating potential liability on a target property resulting from past activities. EDRs Historical Topo Map Report includes a search of a collection of public and private color historical topographic maps, dating back to the late 1800s.

Contact: April H. Becker

Search Results: Coordinates:			
P.O.#	NA	Latitude:	40.451322 40° 27' 5" North
Project:	15L0098-2000	Longitude:	-88.980827 -88° 58' 51" West
-		UTM Zone:	Zone 16 North
		UTM X Meters:	332030.27
		UTM Y Meters:	4479735.72
		Elevation:	862.00' above sea level

Maps Provided:

2012

1998

1981

1951

Disclaimer - Copyright and Trademark Notice

This Report contains certain information obtained from a variety of public and other sources reasonably available to Environmental Data Resources, Inc. It cannot be concluded from this Report that coverage information for the target and surrounding properties does not exist from other sources. NO WARRANTY EXPRESSED OR IMPLIED, IS MADE WHATSOEVER IN CONNECTION WITH THIS REPORT. ENVIRONMENTAL DATA RESOURCES, INC. SPECIFICALLY DISCLAIMS THE MAKING OF ANY SUCH WARRANTIES, INCLUDING WITHOUT LIMITATION, MERCHANTABILITY OR FITNESS FOR A PARTICULAR USE OR PURPOSE. ALL RISK IS ASSUMED BY THE USER. IN NO EVENT SHALL ENVIRONMENTAL DATA RESOURCES, INC. BE LIABLE TO ANYONE, WHETHER ARISING OUT OF ERRORS OR OMISSIONS, NEGLIGENCE, ACCIDENT OR ANY OTHER CAUSE, FOR ANY LOSS OF DAMAGE, INCLUDING, WITHOUT LIMITATION, SPECIAL, INCIDENTAL, CONSEQUENTIAL, OR EXEMPLARY DAMAGES. ANY LIABILITY ON THE PART OF ENVIRONMENTAL DATA RESOURCES, INC. IS STRICTLY LIMITED TO A REFUND OF THE AMOUNT PAID FOR THIS REPORT. Purchaser accepts this Report "AS IS". Any analyses, estimates, ratings, environmental risk levels or risk codes provided in this Report are provided for illustrative purposes only, and are not intended to provide, nor should they be interpreted as providing any facts regarding, or prediction or forecast of, any environmental risk for any property. Only a Phase I Environmental Site Assessment performed by an environmental professional can provide information regarding the environmental risk for any property. Additionally, the information provided in this Report is not to be construed as legal advice.

Copyright 2017 by Environmental Data Resources, Inc. All rights reserved. Reproduction in any media or format, in whole or in part, of any report or map of Environmental Data Resources, Inc., or its affiliates, is prohibited without prior written permission.

EDR and its logos (including Sanborn and Sanborn Map) are trademarks of Environmental Data Resources, Inc. or its affiliates. All other trademarks used herein are the property of their respective owners.

Topo Sheet Key

This EDR Topo Map Report is based upon the following USGS topographic map sheets.

2012 Source Sheets



Bloomington East 2012 7.5-minute, 24000



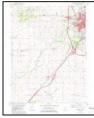
Bloomington West 2012 7.5-minute, 24000

1998 Source Sheets




Bloomington East 1998 7.5-minute, 24000 Aerial Photo Revised 1998

1981 Source Sheets



Bloomington West 1981 7.5-minute, 24000 Aerial Photo Revised 1975



Bloomington East 1981 7.5-minute, 24000 Aerial Photo Revised 1975

1951 Source Sheets

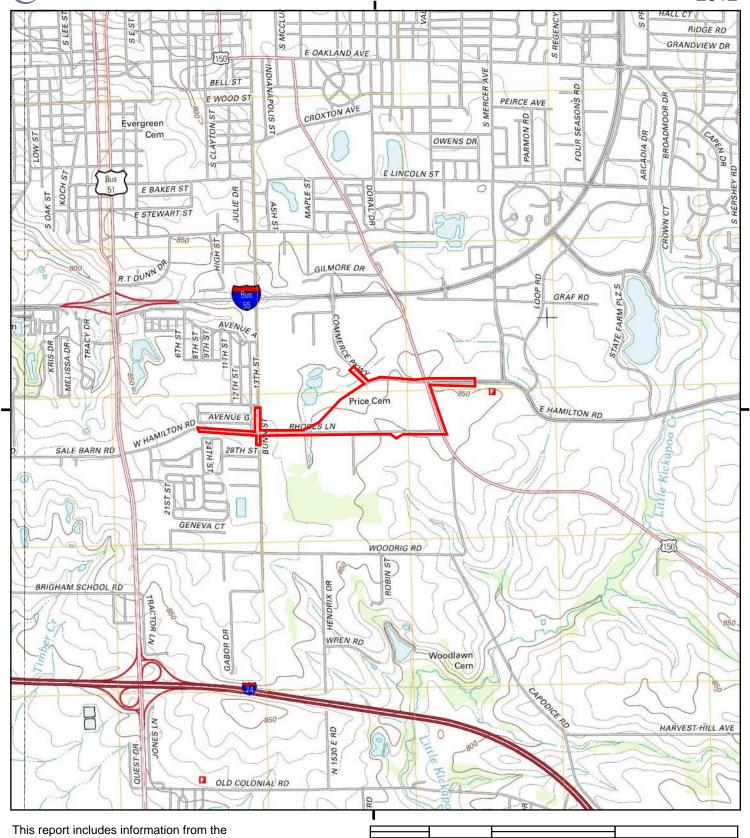


Le Roy 1951 15-minute, 62500 Aerial Photo Revised 1940

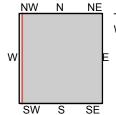


McLean 1951 15-minute, 62500 Aerial Photo Revised 1941





following map sheet(s).



TP, Bloomington East, 2012, 7.5-minute W, Bloomington West, 2012, 7.5-minute

SITE NAME: Hamilton Road Extension

0.5

ADDRESS: Hamilton Rd.

0.25

0 Miles

Bloomington, IL 61704

CLIENT: Hanson Professional Services, Inc. 1.5

Hamilton Rd.

Bloomington, IL 61704

Hanson Professional Services, Inc.

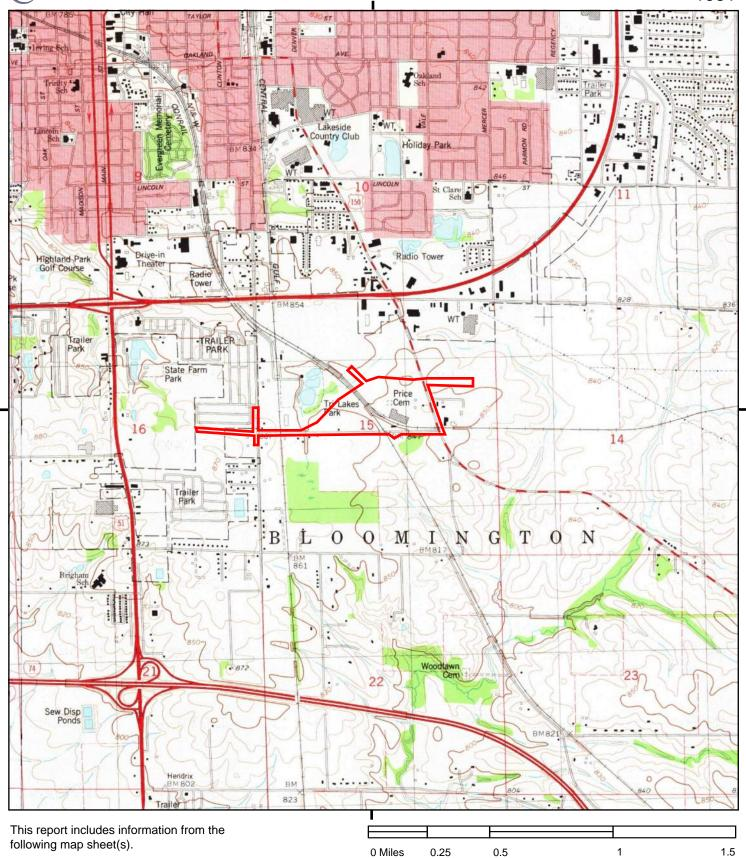
ADDRESS:

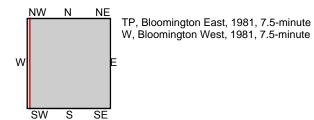
CLIENT:

W

S







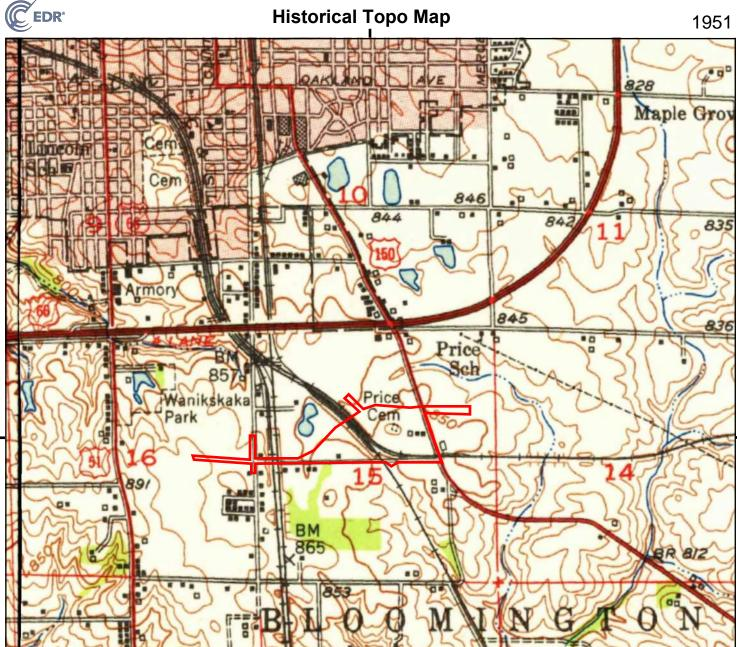
SITE NAME: Hamilton Road Extension

ADDRESS: Hamilton Rd.

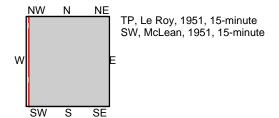
Bloomington, IL 61704

Hanson Professional Services, Inc. CLIENT:

page 7



This report includes information from the following map sheet(s).



0 Miles 0.25 0.5 1.5

SITE NAME: Hamilton Road Extension

ADDRESS: Hamilton Rd.

Bloomington, IL 61704

Hanson Professional Services, Inc. CLIENT:

Hamilton Road Extension Hamilton Rd. Bloomington, IL 61704

Inquiry Number: 4832950.3

January 20, 2017

Certified Sanborn® Map Report



6 Armstrong Road, 4th floor Shelton, CT 06484 Toll Free: 800.352.0050 www.edrnet.com

Certified Sanborn® Map Report

01/20/17

Site Name: Client Name:

Hamilton Road Extension Hanson Professional Services, Inc. Hamilton Rd. 1525 South Sixth Street

Bloomington, IL 61704 Springfield, IL 62703 EDR Inquiry # 4832950.3 Contact: April H. Becker



The Sanborn Library has been searched by EDR and maps covering the target property location as provided by Hanson Professional Services, Inc. were identified for the years listed below. The Sanborn Library is the largest, most complete collection of fire insurance maps. The collection includes maps from Sanborn, Bromley, Perris & Browne, Hopkins, Barlow, and others. Only Environmental Data Resources Inc. (EDR) is authorized to grant rights for commercial reproduction of maps by the Sanborn Library LLC, the copyright holder for the collection. Results can be authenticated by visiting www.edrnet.com/sanborn.

The Sanborn Library is continually enhanced with newly identified map archives. This report accesses all maps in the collection as of the day this report was generated.

Certified Sanborn Results:

Certification # E161-428F-BF6E

PO# NA

Project 15L0098-2000

UNMAPPED PROPERTY

This report certifies that the complete holdings of the Sanborn Library, LLC collection have been searched based on client supplied target property information, and fire insurance maps covering the target property were not found.



Sanborn® Library search results
Certification #: E161-428F-BF6E

The Sanborn Library includes more than 1.2 million fire insurance maps from Sanborn, Bromley, Perris & Browne, Hopkins, Barlow and others which track historical property usage in approximately 12,000 American cities and towns. Collections searched:

✓ Library of Congress

University Publications of America

EDR Private Collection

The Sanborn Library LLC Since 1866™

Limited Permission To Make Copies

Hanson Professional Services, Inc. (the client) is permitted to make up to FIVE photocopies of this Sanborn Map transmittal and each fire insurance map accompanying this report solely for the limited use of its customer. No one other than the client is authorized to make copies. Upon request made directly to an EDR Account Executive, the client may be permitted to make a limited number of additional photocopies. This permission is conditioned upon compliance by the client, its customer and their agents with EDR's copyright policy; a copy of which is available upon request.

Disclaimer - Copyright and Trademark Notice

This Report contains certain information obtained from a variety of public and other sources reasonably available to Environmental Data Resources, Inc. It cannot be concluded from this Report that coverage information for the target and surrounding properties does not exist from other sources. NO WARRANTY EXPRESSED OR IMPLIED, IS MADE WHATSOEVER IN CONNECTION WITH THIS REPORT. ENVIRONMENTAL DATA RESOURCES, INC. SPECIFICALLY DISCLAIMS THE MAKING OF ANY SUCH WARRANTIES, INCLUDING WITHOUT LIMITATION, MERCHANTABILITY OR FITNESS FOR A PARTICULAR USE OR PURPOSE. ALL RISK IS ASSUMED BY THE USER. IN NO EVENT SHALL ENVIRONMENTAL DATA RESOURCES, INC. BE LIABLE TO ANYONE, WHETHER ARISING OUT OF ERRORS OR OMISSIONS, NEGLIGENCE, ACCIDENT OR ANY OTHER CAUSE, FOR ANY LOSS OF DAMAGE, INCLUDING, WITHOUT LIMITATION, SPECIAL, INCIDENTAL, CONSEQUENTIAL, OR EXEMPLARY DAMAGES. ANY LIABILITY ON THE PART OF ENVIRONMENTAL DATA RESOURCES, INC. IS STRICTLY LIMITED TO A REFUND OF THE AMOUNT PAID FOR THIS REPORT. Purchaser accepts this Report "AS IS". Any analyses, estimates, ratings, environmental risk levels or risk codes provided in this Report are provided for illustrative purposes only, and are not intended to provide, nor should they be interpreted as providing any facts regarding, or prediction or forecast of, any environmental risk for any property. Only a Phase I Environmental Site Assessment performed by an environmental professional can provide information regarding the environmental risk for any property. Additionally, the information provided in this Report is not to be construed as legal advice.

Copyright 2017 by Environmental Data Resources, Inc. All rights reserved. Reproduction in any media or format, in whole or in part, of any report or map of Environmental Data Resources, Inc., or its affiliates, is prohibited without prior written permission.

EDR and its logos (including Sanborn and Sanborn Map) are trademarks of Environmental Data Resources, Inc. or its affiliates. All other trademarks used herein are the property of their respective owners.



NRCS

Natural Resources Conservation Service A product of the National Cooperative Soil Survey, a joint effort of the United States Department of Agriculture and other Federal agencies, State agencies including the Agricultural Experiment Stations, and local participants

Custom Soil Resource Report for McLean County, Illinois



Preface

Soil surveys contain information that affects land use planning in survey areas. They highlight soil limitations that affect various land uses and provide information about the properties of the soils in the survey areas. Soil surveys are designed for many different users, including farmers, ranchers, foresters, agronomists, urban planners, community officials, engineers, developers, builders, and home buyers. Also, conservationists, teachers, students, and specialists in recreation, waste disposal, and pollution control can use the surveys to help them understand, protect, or enhance the environment.

Various land use regulations of Federal, State, and local governments may impose special restrictions on land use or land treatment. Soil surveys identify soil properties that are used in making various land use or land treatment decisions. The information is intended to help the land users identify and reduce the effects of soil limitations on various land uses. The landowner or user is responsible for identifying and complying with existing laws and regulations.

Although soil survey information can be used for general farm, local, and wider area planning, onsite investigation is needed to supplement this information in some cases. Examples include soil quality assessments (http://www.nrcs.usda.gov/wps/portal/nrcs/main/soils/health/) and certain conservation and engineering applications. For more detailed information, contact your local USDA Service Center (https://offices.sc.egov.usda.gov/locator/app?agency=nrcs) or your NRCS State Soil Scientist (http://www.nrcs.usda.gov/wps/portal/nrcs/detail/soils/contactus/?cid=nrcs142p2 053951).

Great differences in soil properties can occur within short distances. Some soils are seasonally wet or subject to flooding. Some are too unstable to be used as a foundation for buildings or roads. Clayey or wet soils are poorly suited to use as septic tank absorption fields. A high water table makes a soil poorly suited to basements or underground installations.

The National Cooperative Soil Survey is a joint effort of the United States Department of Agriculture and other Federal agencies, State agencies including the Agricultural Experiment Stations, and local agencies. The Natural Resources Conservation Service (NRCS) has leadership for the Federal part of the National Cooperative Soil Survey.

Information about soils is updated periodically. Updated information is available through the NRCS Web Soil Survey, the site for official soil survey information.

The U.S. Department of Agriculture (USDA) prohibits discrimination in all its programs and activities on the basis of race, color, national origin, age, disability, and where applicable, sex, marital status, familial status, parental status, religion, sexual orientation, genetic information, political beliefs, reprisal, or because all or a part of an individual's income is derived from any public assistance program. (Not all prohibited bases apply to all programs.) Persons with disabilities who require

alternative means for communication of program information (Braille, large print, audiotape, etc.) should contact USDA's TARGET Center at (202) 720-2600 (voice and TDD). To file a complaint of discrimination, write to USDA, Director, Office of Civil Rights, 1400 Independence Avenue, S.W., Washington, D.C. 20250-9410 or call (800) 795-3272 (voice) or (202) 720-6382 (TDD). USDA is an equal opportunity provider and employer.

Contents

Preface	2
How Soil Surveys Are Made	
Soil Map	
Soil Map	
Legend	
Map Unit Legend	
Map Unit Descriptions	
McLean County, Illinois	
43A—Ipava silt loam, 0 to 2 percent slopes	13
60C2—La Rose silt loam, 5 to 10 percent slopes, eroded	14
68A—Sable silty clay loam, 0 to 2 percent slopes	16
171B—Catlin silt loam, 2 to 5 percent slopes	17
171B2—Catlin silt loam, 2 to 5 percent slopes, eroded	19
802B—Orthents, loamy, undulating	20
893B—Catlin-Saybrook silt loams, 2 to 5 percent slopes	21
902A—Ipava-Sable complex, 0 to 2 percent slopes	23
References	26

How Soil Surveys Are Made

Soil surveys are made to provide information about the soils and miscellaneous areas in a specific area. They include a description of the soils and miscellaneous areas and their location on the landscape and tables that show soil properties and limitations affecting various uses. Soil scientists observed the steepness, length, and shape of the slopes; the general pattern of drainage; the kinds of crops and native plants; and the kinds of bedrock. They observed and described many soil profiles. A soil profile is the sequence of natural layers, or horizons, in a soil. The profile extends from the surface down into the unconsolidated material in which the soil formed or from the surface down to bedrock. The unconsolidated material is devoid of roots and other living organisms and has not been changed by other biological activity.

Currently, soils are mapped according to the boundaries of major land resource areas (MLRAs). MLRAs are geographically associated land resource units that share common characteristics related to physiography, geology, climate, water resources, soils, biological resources, and land uses (USDA, 2006). Soil survey areas typically consist of parts of one or more MLRA.

The soils and miscellaneous areas in a survey area occur in an orderly pattern that is related to the geology, landforms, relief, climate, and natural vegetation of the area. Each kind of soil and miscellaneous area is associated with a particular kind of landform or with a segment of the landform. By observing the soils and miscellaneous areas in the survey area and relating their position to specific segments of the landform, a soil scientist develops a concept, or model, of how they were formed. Thus, during mapping, this model enables the soil scientist to predict with a considerable degree of accuracy the kind of soil or miscellaneous area at a specific location on the landscape.

Commonly, individual soils on the landscape merge into one another as their characteristics gradually change. To construct an accurate soil map, however, soil scientists must determine the boundaries between the soils. They can observe only a limited number of soil profiles. Nevertheless, these observations, supplemented by an understanding of the soil-vegetation-landscape relationship, are sufficient to verify predictions of the kinds of soil in an area and to determine the boundaries.

Soil scientists recorded the characteristics of the soil profiles that they studied. They noted soil color, texture, size and shape of soil aggregates, kind and amount of rock fragments, distribution of plant roots, reaction, and other features that enable them to identify soils. After describing the soils in the survey area and determining their properties, the soil scientists assigned the soils to taxonomic classes (units). Taxonomic classes are concepts. Each taxonomic class has a set of soil characteristics with precisely defined limits. The classes are used as a basis for comparison to classify soils systematically. Soil taxonomy, the system of taxonomic classification used in the United States, is based mainly on the kind and character of soil properties and the arrangement of horizons within the profile. After the soil

Custom Soil Resource Report

scientists classified and named the soils in the survey area, they compared the individual soils with similar soils in the same taxonomic class in other areas so that they could confirm data and assemble additional data based on experience and research.

The objective of soil mapping is not to delineate pure map unit components; the objective is to separate the landscape into landforms or landform segments that have similar use and management requirements. Each map unit is defined by a unique combination of soil components and/or miscellaneous areas in predictable proportions. Some components may be highly contrasting to the other components of the map unit. The presence of minor components in a map unit in no way diminishes the usefulness or accuracy of the data. The delineation of such landforms and landform segments on the map provides sufficient information for the development of resource plans. If intensive use of small areas is planned, onsite investigation is needed to define and locate the soils and miscellaneous areas.

Soil scientists make many field observations in the process of producing a soil map. The frequency of observation is dependent upon several factors, including scale of mapping, intensity of mapping, design of map units, complexity of the landscape, and experience of the soil scientist. Observations are made to test and refine the soil-landscape model and predictions and to verify the classification of the soils at specific locations. Once the soil-landscape model is refined, a significantly smaller number of measurements of individual soil properties are made and recorded. These measurements may include field measurements, such as those for color, depth to bedrock, and texture, and laboratory measurements, such as those for content of sand, silt, clay, salt, and other components. Properties of each soil typically vary from one point to another across the landscape.

Observations for map unit components are aggregated to develop ranges of characteristics for the components. The aggregated values are presented. Direct measurements do not exist for every property presented for every map unit component. Values for some properties are estimated from combinations of other properties.

While a soil survey is in progress, samples of some of the soils in the area generally are collected for laboratory analyses and for engineering tests. Soil scientists interpret the data from these analyses and tests as well as the field-observed characteristics and the soil properties to determine the expected behavior of the soils under different uses. Interpretations for all of the soils are field tested through observation of the soils in different uses and under different levels of management. Some interpretations are modified to fit local conditions, and some new interpretations are developed to meet local needs. Data are assembled from other sources, such as research information, production records, and field experience of specialists. For example, data on crop yields under defined levels of management are assembled from farm records and from field or plot experiments on the same kinds of soil.

Predictions about soil behavior are based not only on soil properties but also on such variables as climate and biological activity. Soil conditions are predictable over long periods of time, but they are not predictable from year to year. For example, soil scientists can predict with a fairly high degree of accuracy that a given soil will have a high water table within certain depths in most years, but they cannot predict that a high water table will always be at a specific level in the soil on a specific date.

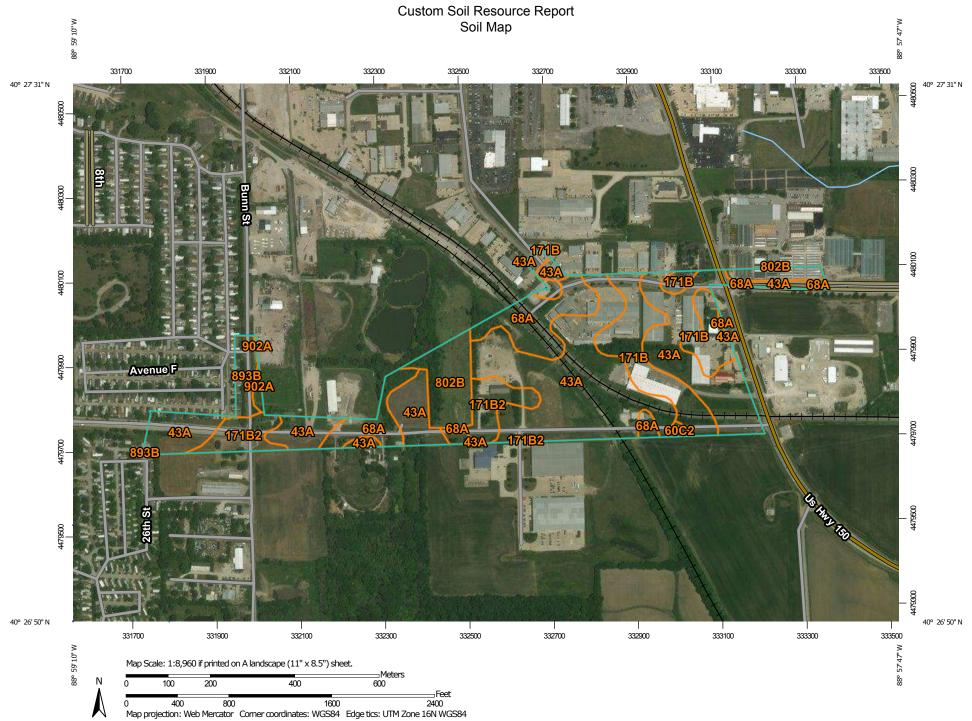
After soil scientists located and identified the significant natural bodies of soil in the survey area, they drew the boundaries of these bodies on aerial photographs and

Custom Soil Resource Report

identified each as a specific map unit. Aerial photographs show trees, buildings, fields, roads, and rivers, all of which help in locating boundaries accurately.

Soil Map

The soil map section includes the soil map for the defined area of interest, a list of soil map units on the map and extent of each map unit, and cartographic symbols displayed on the map. Also presented are various metadata about data used to produce the map, and a description of each soil map unit.



MAP LEGEND

å

Ŷ

Δ

Water Features

Transportation

 \sim

Background

Spoil Area

Stony Spot

Wet Spot

Other

Rails

US Routes

Major Roads

Local Roads

Very Stony Spot

Special Line Features

Streams and Canals

Interstate Highways

Aerial Photography

Area of Interest (AOI)

Area of Interest (AOI)

Soils

Soil Map Unit Polygons

Soil Map Unit Lines

Soil Map Unit Points

Special Point Features

Blowout

Borrow Pit

Clay Spot

Closed Depression

Gravel Pit

Gravelly Spot

Landfill

▲ Lava Flow

Marsh or swamp

Mine or Quarry

Miscellaneous Water

Perennial Water

Rock Outcrop

→ Saline Spot

Sandy Spot

Severely Eroded Spot

Sinkhole

Slide or Slip

Sodic Spot

ID MAP INFORMATION

The soil surveys that comprise your AOI were mapped at 1:12.000.

Please rely on the bar scale on each map sheet for map measurements.

Source of Map: Natural Resources Conservation Service

Web Soil Survey URL:

Coordinate System: Web Mercator (EPSG:3857)

Maps from the Web Soil Survey are based on the Web Mercator projection, which preserves direction and shape but distorts distance and area. A projection that preserves area, such as the Albers equal-area conic projection, should be used if more accurate calculations of distance or area are required.

This product is generated from the USDA-NRCS certified data as of the version date(s) listed below.

Soil Survey Area: McLean County, Illinois Survey Area Data: Version 14, Sep 12, 2018

Soil map units are labeled (as space allows) for map scales 1:50,000 or larger.

Date(s) aerial images were photographed: Apr 26, 2014—Nov 8, 2016

The orthophoto or other base map on which the soil lines were compiled and digitized probably differs from the background imagery displayed on these maps. As a result, some minor shifting of map unit boundaries may be evident.

10

Map Unit Legend

Map Unit Symbol	Map Unit Name	Acres in AOI	Percent of AOI
43A	Ipava silt loam, 0 to 2 percent slopes	45.1	51.8%
60C2	La Rose silt loam, 5 to 10 percent slopes, eroded	0.3	0.4%
68A	Sable silty clay loam, 0 to 2 percent slopes	11.5	13.2%
171B	Catlin silt loam, 2 to 5 percent slopes	13.3	15.3%
171B2	Catlin silt loam, 2 to 5 percent slopes, eroded	6.8	7.8%
802B	Orthents, loamy, undulating	7.2	8.3%
893B	Catlin-Saybrook silt loams, 2 to 5 percent slopes	2.4	2.7%
902A	Ipava-Sable complex, 0 to 2 percent slopes	0.5	0.5%
Totals for Area of Interest		87.1	100.0%

Map Unit Descriptions

The map units delineated on the detailed soil maps in a soil survey represent the soils or miscellaneous areas in the survey area. The map unit descriptions, along with the maps, can be used to determine the composition and properties of a unit.

A map unit delineation on a soil map represents an area dominated by one or more major kinds of soil or miscellaneous areas. A map unit is identified and named according to the taxonomic classification of the dominant soils. Within a taxonomic class there are precisely defined limits for the properties of the soils. On the landscape, however, the soils are natural phenomena, and they have the characteristic variability of all natural phenomena. Thus, the range of some observed properties may extend beyond the limits defined for a taxonomic class. Areas of soils of a single taxonomic class rarely, if ever, can be mapped without including areas of other taxonomic classes. Consequently, every map unit is made up of the soils or miscellaneous areas for which it is named and some minor components that belong to taxonomic classes other than those of the major soils.

Most minor soils have properties similar to those of the dominant soil or soils in the map unit, and thus they do not affect use and management. These are called noncontrasting, or similar, components. They may or may not be mentioned in a particular map unit description. Other minor components, however, have properties and behavioral characteristics divergent enough to affect use or to require different management. These are called contrasting, or dissimilar, components. They generally are in small areas and could not be mapped separately because of the scale used. Some small areas of strongly contrasting soils or miscellaneous areas are identified by a special symbol on the maps. If included in the database for a

given area, the contrasting minor components are identified in the map unit descriptions along with some characteristics of each. A few areas of minor components may not have been observed, and consequently they are not mentioned in the descriptions, especially where the pattern was so complex that it was impractical to make enough observations to identify all the soils and miscellaneous areas on the landscape.

The presence of minor components in a map unit in no way diminishes the usefulness or accuracy of the data. The objective of mapping is not to delineate pure taxonomic classes but rather to separate the landscape into landforms or landform segments that have similar use and management requirements. The delineation of such segments on the map provides sufficient information for the development of resource plans. If intensive use of small areas is planned, however, onsite investigation is needed to define and locate the soils and miscellaneous areas.

An identifying symbol precedes the map unit name in the map unit descriptions. Each description includes general facts about the unit and gives important soil properties and qualities.

Soils that have profiles that are almost alike make up a *soil series*. Except for differences in texture of the surface layer, all the soils of a series have major horizons that are similar in composition, thickness, and arrangement.

Soils of one series can differ in texture of the surface layer, slope, stoniness, salinity, degree of erosion, and other characteristics that affect their use. On the basis of such differences, a soil series is divided into *soil phases*. Most of the areas shown on the detailed soil maps are phases of soil series. The name of a soil phase commonly indicates a feature that affects use or management. For example, Alpha silt loam, 0 to 2 percent slopes, is a phase of the Alpha series.

Some map units are made up of two or more major soils or miscellaneous areas. These map units are complexes, associations, or undifferentiated groups.

A *complex* consists of two or more soils or miscellaneous areas in such an intricate pattern or in such small areas that they cannot be shown separately on the maps. The pattern and proportion of the soils or miscellaneous areas are somewhat similar in all areas. Alpha-Beta complex, 0 to 6 percent slopes, is an example.

An association is made up of two or more geographically associated soils or miscellaneous areas that are shown as one unit on the maps. Because of present or anticipated uses of the map units in the survey area, it was not considered practical or necessary to map the soils or miscellaneous areas separately. The pattern and relative proportion of the soils or miscellaneous areas are somewhat similar. Alpha-Beta association, 0 to 2 percent slopes, is an example.

An *undifferentiated group* is made up of two or more soils or miscellaneous areas that could be mapped individually but are mapped as one unit because similar interpretations can be made for use and management. The pattern and proportion of the soils or miscellaneous areas in a mapped area are not uniform. An area can be made up of only one of the major soils or miscellaneous areas, or it can be made up of all of them. Alpha and Beta soils, 0 to 2 percent slopes, is an example.

Some surveys include *miscellaneous areas*. Such areas have little or no soil material and support little or no vegetation. Rock outcrop is an example.

McLean County, Illinois

43A—Ipava silt loam, 0 to 2 percent slopes

Map Unit Setting

National map unit symbol: 2rmnj

Elevation: 420 to 870 feet

Mean annual precipitation: 36 to 42 inches Mean annual air temperature: 50 to 57 degrees F

Frost-free period: 160 to 190 days

Farmland classification: All areas are prime farmland

Map Unit Composition

Ipava and similar soils: 85 percent Minor components: 15 percent

Estimates are based on observations, descriptions, and transects of the mapunit.

Description of Ipava

Setting

Landform: Ground moraines

Landform position (two-dimensional): Summit Landform position (three-dimensional): Talf

Down-slope shape: Linear Across-slope shape: Linear Parent material: Loess

Typical profile

Ap - 0 to 10 inches: silt loam
A - 10 to 18 inches: silty clay loam
Btg1 - 18 to 31 inches: silty clay loam
Btg2 - 31 to 50 inches: silty clay loam
Cg - 50 to 60 inches: silt loam

Properties and qualities

Slope: 0 to 2 percent

Depth to restrictive feature: More than 80 inches Natural drainage class: Somewhat poorly drained

Capacity of the most limiting layer to transmit water (Ksat): Moderately high (0.20

to 0.60 in/hr)

Depth to water table: About 12 to 24 inches

Frequency of flooding: None Frequency of ponding: None

Calcium carbonate, maximum in profile: 15 percent

Salinity, maximum in profile: Nonsaline to very slightly saline (0.0 to 2.0

mmhos/cm)

Available water storage in profile: High (about 11.6 inches)

Interpretive groups

Land capability classification (irrigated): None specified

Land capability classification (nonirrigated): 1

Hydrologic Soil Group: C/D Hydric soil rating: No

Minor Components

Denny

Percent of map unit: 5 percent

Landform: Depressions

Landform position (three-dimensional): Dip

Down-slope shape: Concave Across-slope shape: Concave

Hydric soil rating: Yes

Sable

Percent of map unit: 5 percent

Landform: Swales

Landform position (three-dimensional): Dip

Down-slope shape: Linear Across-slope shape: Concave

Hydric soil rating: Yes

Virden

Percent of map unit: 5 percent Landform: Ground moraines

Landform position (two-dimensional): Toeslope Landform position (three-dimensional): Talf

Down-slope shape: Linear Across-slope shape: Linear Hydric soil rating: Yes

60C2—La Rose silt loam, 5 to 10 percent slopes, eroded

Map Unit Setting

National map unit symbol: 6p48

Elevation: 540 to 930 feet

Mean annual precipitation: 28 to 40 inches Mean annual air temperature: 48 to 54 degrees F

Frost-free period: 140 to 180 days

Farmland classification: Farmland of statewide importance

Map Unit Composition

La rose and similar soils: 90 percent

Minor components: 3 percent

Estimates are based on observations, descriptions, and transects of the mapunit.

Description of La Rose

Setting

Landform: Hillslopes on ground moraines

Landform position (two-dimensional): Shoulder, backslope

Down-slope shape: Convex Across-slope shape: Linear Parent material: Loamy till

Typical profile

H1 - 0 to 7 inches: silt loam H2 - 7 to 19 inches: clay loam H3 - 19 to 60 inches: loam

Properties and qualities

Slope: 5 to 10 percent

Depth to restrictive feature: More than 80 inches

Natural drainage class: Well drained

Runoff class: Medium

Capacity of the most limiting layer to transmit water (Ksat): Moderately high (0.20

to 0.60 in/hr)

Depth to water table: More than 80 inches

Frequency of flooding: None Frequency of ponding: None

Calcium carbonate, maximum in profile: 40 percent

Salinity, maximum in profile: Nonsaline to very slightly saline (0.0 to 2.0

mmhos/cm)

Sodium adsorption ratio, maximum in profile: 6.0

Available water storage in profile: Moderate (about 7.3 inches)

Interpretive groups

Land capability classification (irrigated): None specified

Land capability classification (nonirrigated): 3e

Hydrologic Soil Group: C Hydric soil rating: No

Minor Components

Elpaso

Percent of map unit: 3 percent

Landform: Swales

Landform position (two-dimensional): Toeslope Landform position (three-dimensional): Talf

Down-slope shape: Linear Across-slope shape: Concave

Hydric soil rating: Yes

Drummer

Percent of map unit: Landform: Swales

Landform position (two-dimensional): Toeslope Landform position (three-dimensional): Talf

Down-slope shape: Linear Across-slope shape: Linear Hydric soil rating: Yes

68A—Sable silty clay loam, 0 to 2 percent slopes

Map Unit Setting

National map unit symbol: 2tjpl Elevation: 640 to 1,130 feet

Mean annual precipitation: 30 to 40 inches Mean annual air temperature: 46 to 54 degrees F

Frost-free period: 140 to 185 days

Farmland classification: Prime farmland if drained

Map Unit Composition

Sable and similar soils: 85 percent Minor components: 15 percent

Estimates are based on observations, descriptions, and transects of the mapunit.

Description of Sable

Setting

Landform: Swales

Landform position (three-dimensional): Dip

Down-slope shape: Linear Across-slope shape: Concave

Parent material: Loess

Typical profile

Ap - 0 to 23 inches: silty clay loam

Btg1 - 23 to 38 inches: silty clay loam

Btg2 - 38 to 47 inches: silt loam

Cg - 47 to 60 inches: silt loam

Properties and qualities

Slope: 0 to 2 percent

Depth to restrictive feature: More than 80 inches

Natural drainage class: Poorly drained

Capacity of the most limiting layer to transmit water (Ksat): Moderately high to

high (0.60 to 2.00 in/hr)

Depth to water table: About 0 to 12 inches

Frequency of flooding: None Frequency of ponding: Frequent

Calcium carbonate, maximum in profile: 20 percent

Salinity, maximum in profile: Nonsaline to very slightly saline (0.0 to 2.0

mmhos/cm)

Available water storage in profile: High (about 10.5 inches)

Interpretive groups

Land capability classification (irrigated): None specified

Land capability classification (nonirrigated): 2w

Hydrologic Soil Group: B/D Hydric soil rating: Yes

Minor Components

Muscatune

Percent of map unit: 5 percent Landform: Ground moraines

Landform position (two-dimensional): Summit Landform position (three-dimensional): Talf

Down-slope shape: Linear Across-slope shape: Linear Hydric soil rating: No

Ipava

Percent of map unit: 5 percent Landform: Ground moraines

Landform position (two-dimensional): Summit Landform position (three-dimensional): Talf

Down-slope shape: Linear Across-slope shape: Linear Hydric soil rating: No

Buckhart

Percent of map unit: 3 percent

Landform: Knolls

Landform position (two-dimensional): Summit, shoulder

Landform position (three-dimensional): Rise

Down-slope shape: Convex Across-slope shape: Convex

Hydric soil rating: No

Elburn

Percent of map unit: 2 percent Landform: Outwash plains

Landform position (two-dimensional): Footslope Landform position (three-dimensional): Talf

Down-slope shape: Linear Across-slope shape: Linear Hydric soil rating: No

171B—Catlin silt loam, 2 to 5 percent slopes

Map Unit Setting

National map unit symbol: 2t6zl Elevation: 590 to 980 feet

Mean annual precipitation: 34 to 42 inches

Mean annual air temperature: 46 to 54 degrees F

Frost-free period: 155 to 190 days

Farmland classification: All areas are prime farmland

Map Unit Composition

Catlin and similar soils: 99 percent

Minor components: 1 percent

Estimates are based on observations, descriptions, and transects of the mapunit.

Description of Catlin

Setting

Landform: Till plains, moraines

Landform position (two-dimensional): Backslope, summit

Landform position (three-dimensional): Interfluve

Down-slope shape: Convex Across-slope shape: Convex

Parent material: Loess over loamy till

Typical profile

Ap - 0 to 11 inches: silt loam
AB - 11 to 16 inches: silty clay loam
Bt - 16 to 41 inches: silty clay loam
2BC - 41 to 45 inches: clay loam
2C - 45 to 60 inches: clay loam

Properties and qualities

Slope: 2 to 5 percent

Depth to restrictive feature: More than 80 inches Natural drainage class: Moderately well drained

Runoff class: Low

Capacity of the most limiting layer to transmit water (Ksat): Moderately high (0.20

to 0.60 in/hr)

Depth to water table: About 24 to 42 inches

Frequency of flooding: None Frequency of ponding: None

Calcium carbonate, maximum in profile: 40 percent

Salinity, maximum in profile: Nonsaline to very slightly saline (0.0 to 2.0

mmhos/cm)

Available water storage in profile: High (about 9.3 inches)

Interpretive groups

Land capability classification (irrigated): None specified

Land capability classification (nonirrigated): 2e

Hydrologic Soil Group: C Hydric soil rating: No

Minor Components

Urban land

Percent of map unit: 1 percent Down-slope shape: Linear Across-slope shape: Linear Hydric soil rating: No

171B2—Catlin silt loam, 2 to 5 percent slopes, eroded

Map Unit Setting

National map unit symbol: 2t6zm

Elevation: 590 to 980 feet

Mean annual precipitation: 34 to 42 inches Mean annual air temperature: 46 to 54 degrees F

Frost-free period: 155 to 190 days

Farmland classification: All areas are prime farmland

Map Unit Composition

Catlin, eroded, and similar soils: 99 percent

Minor components: 1 percent

Estimates are based on observations, descriptions, and transects of the mapunit.

Description of Catlin, Eroded

Setting

Landform: Till plains, moraines

Landform position (two-dimensional): Summit, backslope

Landform position (three-dimensional): Interfluve

Down-slope shape: Convex Across-slope shape: Convex

Parent material: Loess over loamy till

Typical profile

Ap - 0 to 8 inches: silt loam
Bt - 8 to 43 inches: silty clay loam
2BC - 43 to 47 inches: clay loam
2C - 47 to 60 inches: clay loam

Properties and qualities

Slope: 2 to 5 percent

Depth to restrictive feature: More than 80 inches Natural drainage class: Moderately well drained

Runoff class: Low

Capacity of the most limiting layer to transmit water (Ksat): Moderately high (0.20

to 0.60 in/hr)

Depth to water table: About 24 to 42 inches

Frequency of flooding: None Frequency of ponding: None

Calcium carbonate, maximum in profile: 40 percent

Salinity, maximum in profile: Nonsaline to very slightly saline (0.0 to 2.0

mmhos/cm)

Available water storage in profile: High (about 9.1 inches)

Interpretive groups

Land capability classification (irrigated): None specified

Land capability classification (nonirrigated): 2e

Hydrologic Soil Group: C

Hydric soil rating: No

Minor Components

Urban land

Percent of map unit: 1 percent Down-slope shape: Linear Across-slope shape: Linear Hydric soil rating: No

802B—Orthents, loamy, undulating

Map Unit Setting

National map unit symbol: 6p6v Elevation: 590 to 980 feet

Mean annual precipitation: 30 to 40 inches Mean annual air temperature: 48 to 54 degrees F

Frost-free period: 160 to 180 days

Farmland classification: Not prime farmland

Map Unit Composition

Orthents, loamy, and similar soils: 85 percent

Minor components: 5 percent

Estimates are based on observations, descriptions, and transects of the mapunit.

Description of Orthents, Loamy

Setting

Down-slope shape: Linear Across-slope shape: Linear Parent material: Earthy fill

Typical profile

H1 - 0 to 10 inches: clay loam H2 - 10 to 60 inches: loam

Properties and qualities

Slope: 1 to 7 percent

Depth to restrictive feature: More than 80 inches Natural drainage class: Moderately well drained

Runoff class: Low

Capacity of the most limiting layer to transmit water (Ksat): Moderately low to

moderately high (0.06 to 0.60 in/hr)

Depth to water table: About 40 to 72 inches

Frequency of flooding: None Frequency of ponding: None

Calcium carbonate, maximum in profile: 15 percent

Available water storage in profile: Moderate (about 8.7 inches)

Interpretive groups

Land capability classification (irrigated): None specified

Land capability classification (nonirrigated): 3e

Hydrologic Soil Group: C Hydric soil rating: No

Minor Components

Drummer

Percent of map unit: 5 percent

Landform: Swales

Landform position (two-dimensional): Toeslope Landform position (three-dimensional): Talf

Down-slope shape: Linear Across-slope shape: Linear Hydric soil rating: Yes

893B—Catlin-Saybrook silt loams, 2 to 5 percent slopes

Map Unit Setting

National map unit symbol: 6kpy

Elevation: 590 to 930 feet

Mean annual precipitation: 32 to 40 inches

Mean annual air temperature: 48 to 54 degrees F

Frost-free period: 160 to 180 days

Farmland classification: All areas are prime farmland

Map Unit Composition

Catlin and similar soils: 45 percent Saybrook and similar soils: 40 percent

Minor components: 13 percent

Estimates are based on observations, descriptions, and transects of the mapunit.

Description of Catlin

Setting

Landform: Ground moraines

Landform position (two-dimensional): Summit, backslope

Down-slope shape: Concave Across-slope shape: Convex

Parent material: Silty loess over loamy till

Typical profile

H1 - 0 to 11 inches: silt loam
H2 - 11 to 16 inches: silty clay loam
H3 - 16 to 41 inches: silty clay loam
H4 - 41 to 45 inches: clay loam

H5 - 45 to 60 inches: loam

Properties and qualities

Slope: 2 to 5 percent

Depth to restrictive feature: 45 to 65 inches to densic material

Natural drainage class: Moderately well drained

Runoff class: Low

Capacity of the most limiting layer to transmit water (Ksat): Moderately high (0.20

to 0.60 in/hr)

Depth to water table: About 24 to 42 inches

Frequency of flooding: None Frequency of ponding: None

Calcium carbonate, maximum in profile: 40 percent

Available water storage in profile: Moderate (about 8.6 inches)

Interpretive groups

Land capability classification (irrigated): None specified

Land capability classification (nonirrigated): 2e

Hydrologic Soil Group: C Hydric soil rating: No

Description of Saybrook

Setting

Landform: Ground moraines

Landform position (two-dimensional): Backslope, summit

Down-slope shape: Concave Across-slope shape: Convex

Parent material: Silty loess over loamy till

Typical profile

H1 - 0 to 15 inches: silt loam
H2 - 15 to 32 inches: silty clay loam
H3 - 32 to 36 inches: clay loam
H4 - 36 to 60 inches: loam

Properties and qualities

Slope: 2 to 5 percent

Depth to restrictive feature: 24 to 40 inches to densic material

Natural drainage class: Moderately well drained

Runoff class: Low

Capacity of the most limiting layer to transmit water (Ksat): Moderately high (0.20

to 0.60 in/hr)

Depth to water table: About 24 to 42 inches

Frequency of flooding: None Frequency of ponding: None

Calcium carbonate, maximum in profile: 40 percent

Available water storage in profile: Moderate (about 6.9 inches)

Interpretive groups

Land capability classification (irrigated): None specified

Land capability classification (nonirrigated): 2e

Hydrologic Soil Group: C Hydric soil rating: No

Minor Components

Urban land

Percent of map unit: 10 percent Hydric soil rating: Unranked

Drummer

Percent of map unit: 3 percent

Landform: Swales

Landform position (two-dimensional): Toeslope Landform position (three-dimensional): Talf

Down-slope shape: Linear Across-slope shape: Linear Hydric soil rating: Yes

902A—Ipava-Sable complex, 0 to 2 percent slopes

Map Unit Setting

National map unit symbol: 2tjpn Elevation: 740 to 870 feet

Mean annual precipitation: 36 to 38 inches
Mean annual air temperature: 51 to 53 degrees F

Frost-free period: 175 to 185 days

Farmland classification: All areas are prime farmland

Map Unit Composition

Ipava and similar soils: 65 percent Sable and similar soils: 30 percent Minor components: 5 percent

Estimates are based on observations, descriptions, and transects of the mapunit.

Description of Ipava

Setting

Landform: Ground moraines

Landform position (two-dimensional): Summit Landform position (three-dimensional): Talf

Down-slope shape: Linear Across-slope shape: Linear Parent material: Loess

Typical profile

Ap - 0 to 10 inches: silt loam
A - 10 to 16 inches: silty clay loam
Btg1 - 16 to 28 inches: silty clay loam
Btg2 - 28 to 52 inches: silty clay loam

Cg - 52 to 60 inches: silt loam

Properties and qualities

Slope: 0 to 2 percent

Depth to restrictive feature: More than 80 inches Natural drainage class: Somewhat poorly drained

Capacity of the most limiting layer to transmit water (Ksat): Moderately high (0.20

to 0.60 in/hr)

Depth to water table: About 12 to 24 inches

Frequency of flooding: None Frequency of ponding: None

Calcium carbonate, maximum in profile: 15 percent

Salinity, maximum in profile: Nonsaline to very slightly saline (0.0 to 2.0

mmhos/cm)

Available water storage in profile: High (about 11.6 inches)

Interpretive groups

Land capability classification (irrigated): None specified

Land capability classification (nonirrigated): 1

Hydrologic Soil Group: C/D Hydric soil rating: No

Description of Sable

Setting

Landform: Swales

Landform position (two-dimensional): Toeslope Landform position (three-dimensional): Dip

Down-slope shape: Linear Across-slope shape: Concave

Parent material: Loess

Typical profile

Ap - 0 to 23 inches: silty clay loam

Btg1 - 23 to 38 inches: silty clay loam

Btg2 - 38 to 47 inches: silt loam

Cg - 47 to 60 inches: silt loam

Properties and qualities

Slope: 0 to 2 percent

Depth to restrictive feature: More than 80 inches

Natural drainage class: Poorly drained

Capacity of the most limiting layer to transmit water (Ksat): Moderately high to

high (0.60 to 2.00 in/hr)

Depth to water table: About 0 to 12 inches

Frequency of flooding: None Frequency of ponding: Frequent

Calcium carbonate, maximum in profile: 20 percent

Salinity, maximum in profile: Nonsaline to very slightly saline (0.0 to 2.0

mmhos/cm)

Available water storage in profile: High (about 10.5 inches)

Interpretive groups

Land capability classification (irrigated): None specified

Land capability classification (nonirrigated): 2w

Hydrologic Soil Group: B/D Hydric soil rating: Yes

Minor Components

Orthents, loamy

Percent of map unit: 5 percent

Landform position (two-dimensional): Summit Landform position (three-dimensional): Rise

Down-slope shape: Linear Across-slope shape: Linear Hydric soil rating: No

References

American Association of State Highway and Transportation Officials (AASHTO). 2004. Standard specifications for transportation materials and methods of sampling and testing. 24th edition.

American Society for Testing and Materials (ASTM). 2005. Standard classification of soils for engineering purposes. ASTM Standard D2487-00.

Cowardin, L.M., V. Carter, F.C. Golet, and E.T. LaRoe. 1979. Classification of wetlands and deep-water habitats of the United States. U.S. Fish and Wildlife Service FWS/OBS-79/31.

Federal Register. July 13, 1994. Changes in hydric soils of the United States.

Federal Register. September 18, 2002. Hydric soils of the United States.

Hurt, G.W., and L.M. Vasilas, editors. Version 6.0, 2006. Field indicators of hydric soils in the United States.

National Research Council. 1995. Wetlands: Characteristics and boundaries.

Soil Survey Division Staff. 1993. Soil survey manual. Soil Conservation Service. U.S. Department of Agriculture Handbook 18. http://www.nrcs.usda.gov/wps/portal/nrcs/detail/national/soils/?cid=nrcs142p2 054262

Soil Survey Staff. 1999. Soil taxonomy: A basic system of soil classification for making and interpreting soil surveys. 2nd edition. Natural Resources Conservation Service, U.S. Department of Agriculture Handbook 436. http://www.nrcs.usda.gov/wps/portal/nrcs/detail/national/soils/?cid=nrcs142p2 053577

Soil Survey Staff. 2010. Keys to soil taxonomy. 11th edition. U.S. Department of Agriculture, Natural Resources Conservation Service. http://www.nrcs.usda.gov/wps/portal/nrcs/detail/national/soils/?cid=nrcs142p2 053580

Tiner, R.W., Jr. 1985. Wetlands of Delaware. U.S. Fish and Wildlife Service and Delaware Department of Natural Resources and Environmental Control, Wetlands Section.

United States Army Corps of Engineers, Environmental Laboratory. 1987. Corps of Engineers wetlands delineation manual. Waterways Experiment Station Technical Report Y-87-1.

United States Department of Agriculture, Natural Resources Conservation Service. National forestry manual. http://www.nrcs.usda.gov/wps/portal/nrcs/detail/soils/home/?cid=nrcs142p2 053374

United States Department of Agriculture, Natural Resources Conservation Service. National range and pasture handbook. http://www.nrcs.usda.gov/wps/portal/nrcs/detail/national/landuse/rangepasture/?cid=stelprdb1043084

United States Department of Agriculture, Natural Resources Conservation Service. National soil survey handbook, title 430-VI. http://www.nrcs.usda.gov/wps/portal/nrcs/detail/soils/scientists/?cid=nrcs142p2_054242

United States Department of Agriculture, Natural Resources Conservation Service. 2006. Land resource regions and major land resource areas of the United States, the Caribbean, and the Pacific Basin. U.S. Department of Agriculture Handbook 296. http://www.nrcs.usda.gov/wps/portal/nrcs/detail/national/soils/?cid=nrcs142p2_053624

United States Department of Agriculture, Soil Conservation Service. 1961. Land capability classification. U.S. Department of Agriculture Handbook 210. http://www.nrcs.usda.gov/Internet/FSE_DOCUMENTS/nrcs142p2_052290.pdf



Appendix D Site Photographs



Photo 1 Commerce Parkway north of Hamilton Road, viewing southeast



Photo 2 Hamilton Road west of its intersection with Morrissey Drive, viewing east





Photo 3 Hamilton Road east of Commerce Parkway, viewing west



Photo 4 Hamilton Road and Commerce Parkway intersection, viewing northwest





Photo 5 Hamilton Road and Commerce Parkway intersection, viewing east



Photo 6 End of Hamilton Road west of Commerce Parkway, viewing west





Photo 7 NSRR property showing large stacks of railroad ties, viewing west



Photo 8 Hamilton Road east of Morrissey Drive, viewing west





Photo 9 Rhodes Lane west of Morrissey Drive, viewing west



Photo 10 Large piles of railroad ties adjoining NSRR property, viewing north





Photo 11 Rhodes Lane west of Morrissey Drive, viewing west



Photo 12 Bunn Street north of Hamilton Road, viewing south





Photo 13 Hamilton Road and Bunn Street intersection, viewing north



Photo 14 Hamilton Road east of Bunn Street, viewing east

